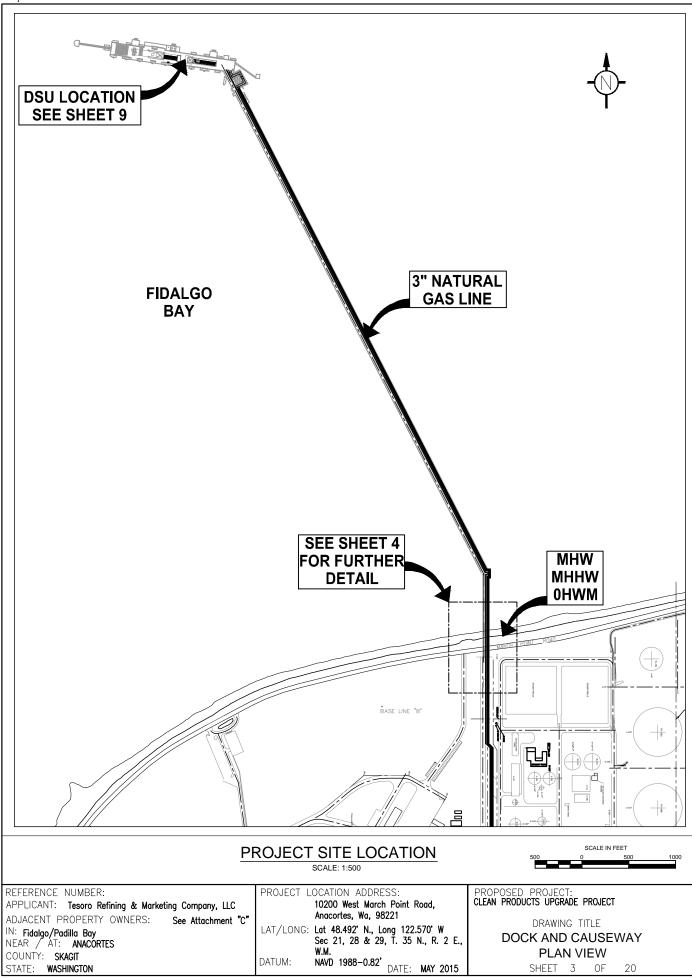


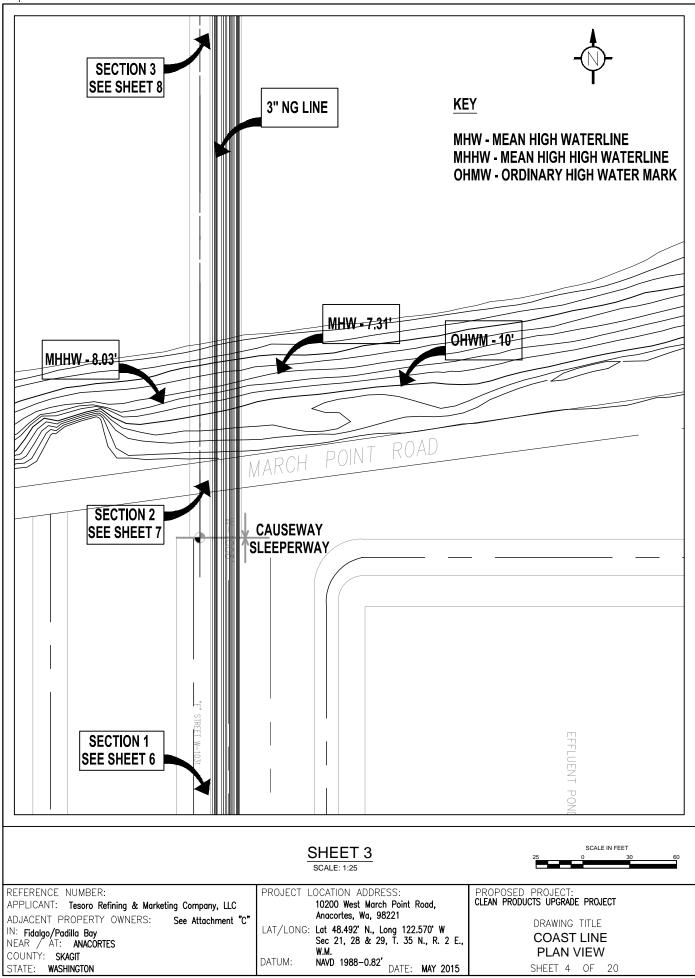
## DRAWING TABLE OF CONTENTS

SHEET TITLE	SHEET NO.
VICINITY MAP	01
DRAWING TABLE OF CONTENTS	02
DOCK AND CAUSEWAY PLAN VIEW	03
COAST LINE PLAN VIEW	04
COAST LINE ELEVATION VIEW	05
SLEEPERWAY SECTION VIEW	06
CAUSEWAY SECTION VIEW (MARCH POINT ROAD)	07
CAUSEWAY SECTION VIEW	08
DOCK SAFETY UNIT LOCATION DRAWING	09
TANKAGE OVERALL PLAN AND LEGEND	10
TANKAGE SITE PLAN	11
TANKAGE SITE PLAN	12
TANKAGE ENLARGED VIEW AND SECTION	13
TANKAGE ENLARGED VIEWS	14
TANKAGE GRADING SECTIONS	15
TANKAGE SECTIONS AND DETAILS	16
TANKAGE ENLARGED TIE-IN PLAN	17
TANKAGE FENCING PLAN	18
TANKAGE CONSTRUCTION SILT FENCE PLAN	19
TANKAGE PIPE TRENCH DETAIL	20

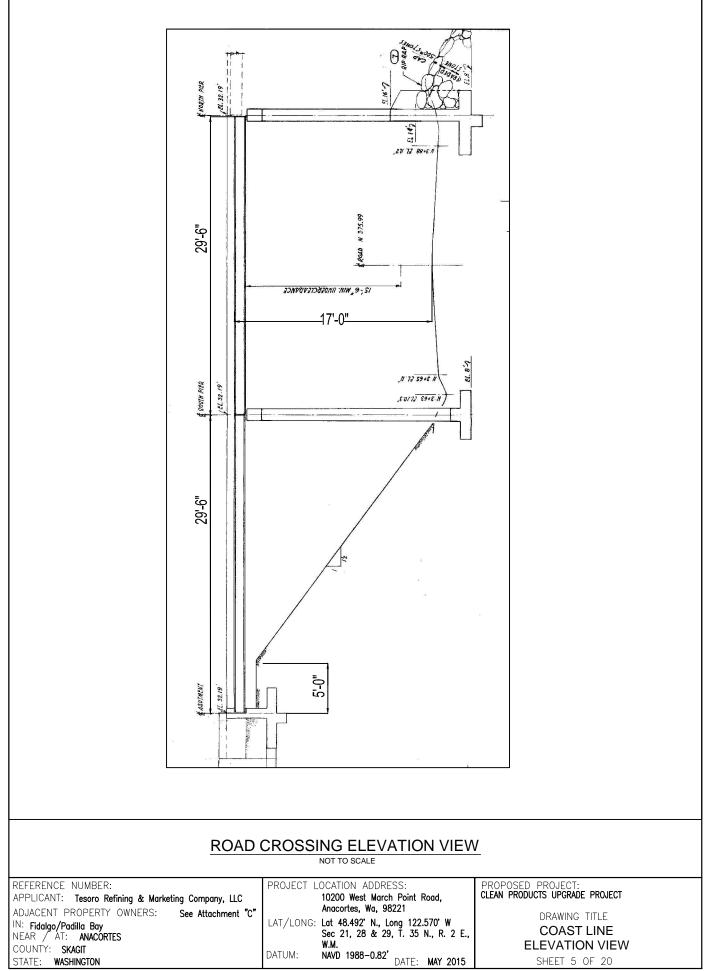
REFERENCE NUMBER: APPLICANT: Tesoro Refining & Marketing Company, LLC	PROJECT LOCATION ADDRESS: 10200 West March Point Road,	PROPOSED PROJECT: CLEAN PRODUCTS UPGRADE PROJECT
ADJACENT PROPERTY OWNERS: See Attachment "C" IN: Fidalgo/Padilla Bay NEAR / AT: ANACORTES COUNTY: SKAGIT STATE: WASHINGTON	Anacortes, Wa, 98221 LAT/LONG: Lat 48.492° N., Long 122.570° W Sec 21, 28 & 29, T. 35 N., R. 2 E., W.M. DATUM: NAVD 1988-0.82' DATE: MAY 2015	DRAWING TITLE DRAWING TABLE OF CONTENTS SHEET 2 OF 20
	FILENAME:	PLOT DATE:



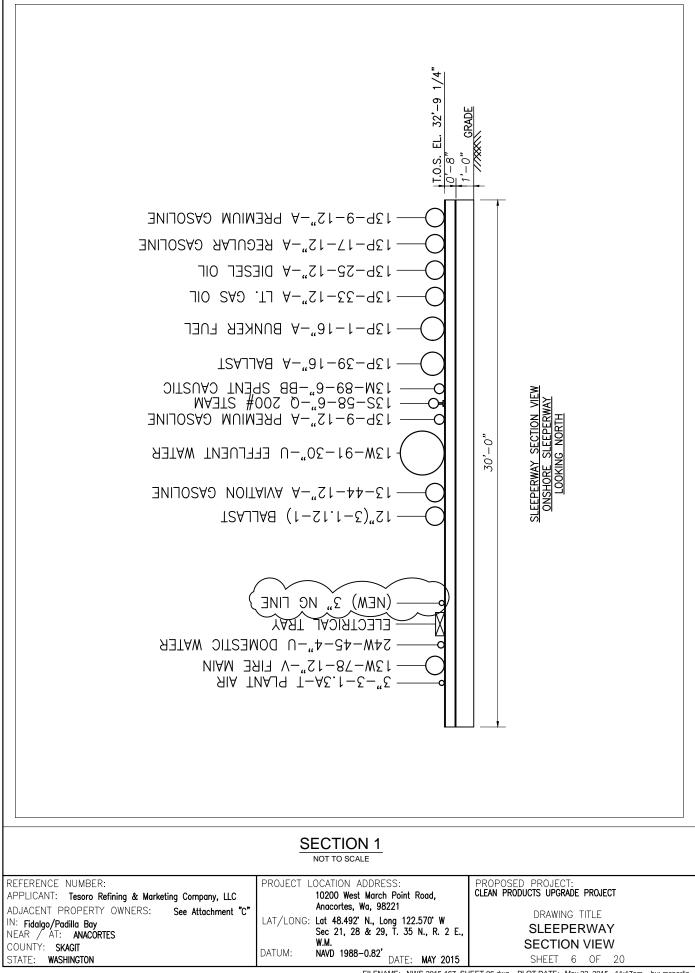
FILENAME: NWS-2015-167\_SHEET 03.dwg PLOT DATE: May 22, 2015 - 11:07am by: msparlin



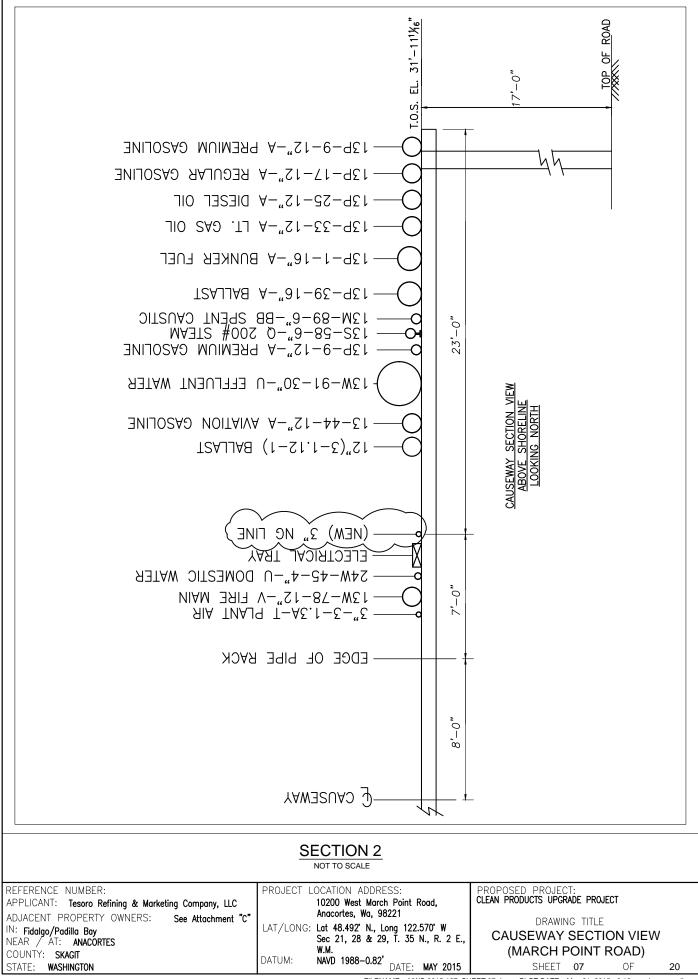
FILENAME: NWS-2015-167\_SHEET 04.dwg PLOT DATE: May 22, 2015 - 11:10am by: msparlin



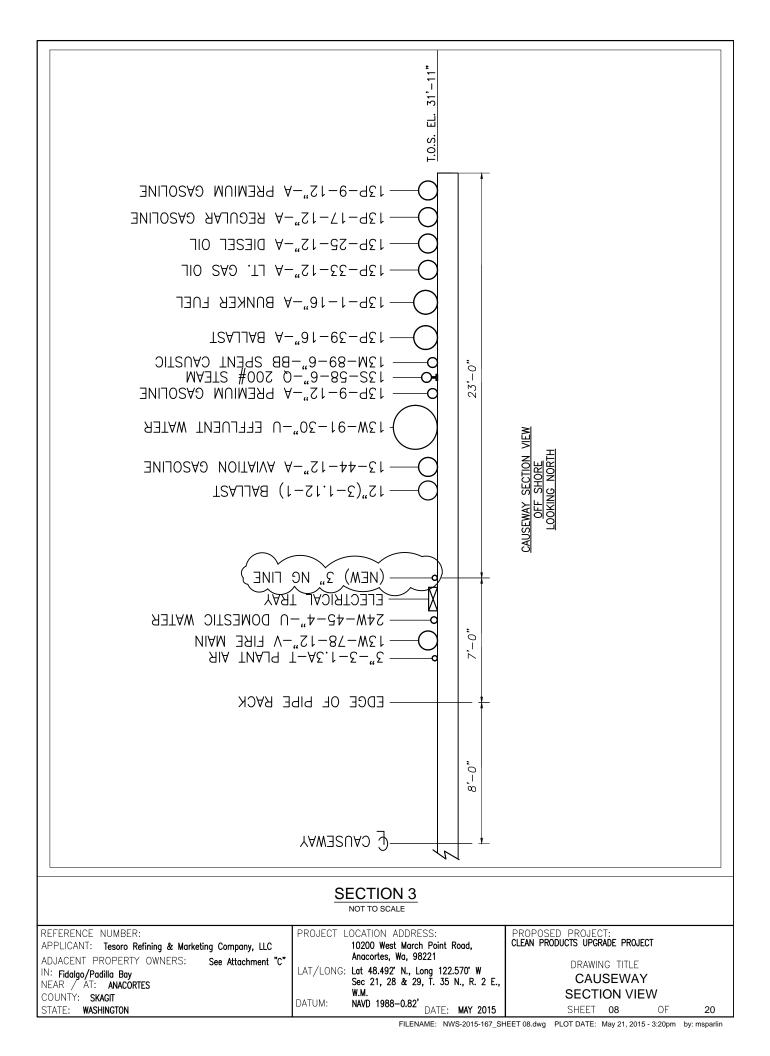
FILENAME: NWS-2015-167\_SHEET 05.dwg PLOT DATE: May 22, 2015 - 11:12am by: msparlin

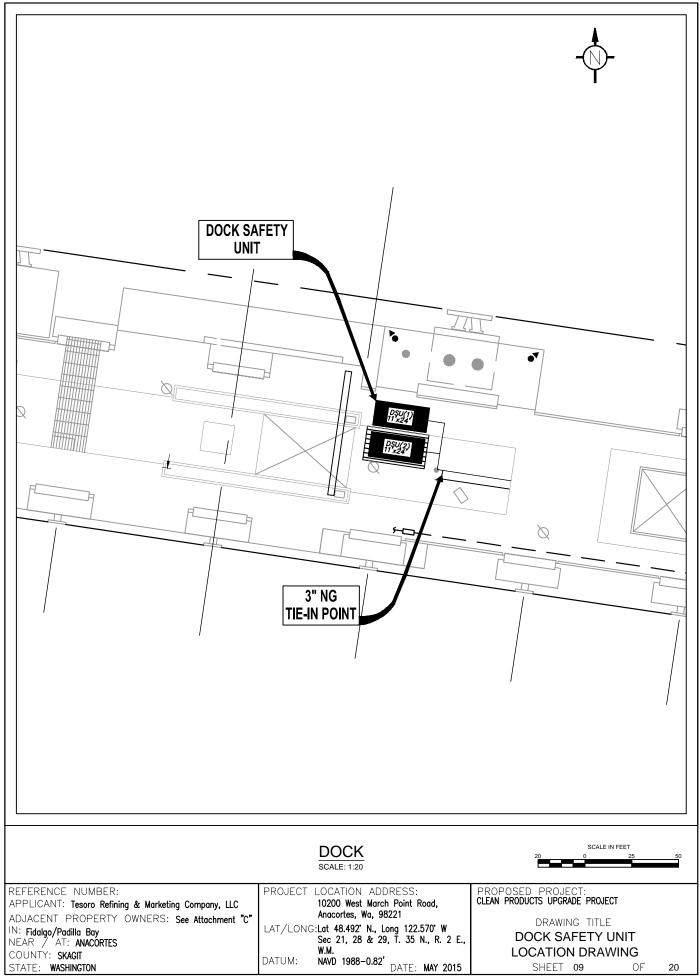


FILENAME: NWS-2015-167\_SHEET 06.dwg PLOT DATE: May 22, 2015 - 11:17am by: msparlin



FILENAME: NWS-2015-167\_SHEET 07.dwg PLOT DATE: May 21, 2015 - 3:19pm by: msparlin





FILENAME: NWS-2015-167\_SHEET 09.dwg PLOT DATE: May 21, 2015 - 3:22pm by: msparlin

