

1: Introduction & Summary

#### Preface

- 1 Contents
- 2 Land Use
- 3 Rural
- 4 Natural Resource Lands
- 5 Environment
- 6 Shoreline
- 7 Housing
- 8 Transportation
- 9 Utilities
- 10 Capital Facilities
- 11 Economic

  Development
- 12 Climate and Resiliency
- 13 Implementation

Appendices

# Skagit County Comprehensive Plan 2025-2045

Adopted by the Board of County Commissioners through Ordinance



## Comprehensive Plan

2025-2045

### 1: Introduction & Summary

#### Preface

- 1 Contents
- 2 Land Use
- 3 Rural
- 4 Natural Resource Lands
- 5 Environment
- 6 Shoreline
- 7 Housing
- 8 Transportation
- 9 Utilities
- 10 Capital Facilities
- 11 Economic Development
- 12 Climate and Resiliency
- 13 Implementation

Appendices

## **Contents**

Pre	face		4
1	Introduction & Summary		23
2	Urban, Open Space, and La	nd Use	44
3	Rural		74
4	Natural Resource Lands		116
5	Environment		166
6	Shoreline Master Program.		192
7	Housing		193
8	Transportation		237
9	Utilities		301
10	Capital Facilities		320
11	Economic Development		340
12	Climate and Resiliency		367
13	Implementation and Monit	oring	381
Арі	oendices		400
Apı	oendix A	Acronyms and Definitions	400
Арі	pendix B Background	Historical Context and Comprehensive Planning 423	
Apı	oendix C	Transportation Element Technical Appendix	436



### Comprehensive Plan

2025-2045

1: Introduction & Summary

Growth Management
 Act ♥

#### Preface

- 1 Contents
- 2 Land Use
- 3 Rural
- 4 Natural Resource Lands
- 5 Environment
- 6 Shoreline
- 7 Housing
- 8 Transportation
- 9 Utilities
- 10 Capital Facilities
- 11 Economic

  Development
- 12 Climate and Resiliency
- 13 Implementation

**Appendices** 

## Preface

### **Growth Management Act**

The Growth Management Act (GMA) is a series of state statutes, first adopted in 1990, that requires fast-growing cities and counties to develop a comprehensive plan to manage their population growth. It is primarily codified under Chapter 36.70A RCW, although it has been amended and added to in several other parts of the Revised Code of Washington (RCW)<sup>1</sup>. The goals of the Growth Management Act, not listed in order of priority, for guiding the development of comprehensive plans and development for cities and counties:

- 1. Urban growth. Encourage development in urban areas.
- 2. Reduce Sprawl. Reduce the inappropriate conversion of undeveloped land.
- 3. Transportation. Encourage efficient multimodal transportation systems.
- 4. Housing. Plan for and accommodate housing affordable to all economic segments.
- 5. Economic development. Encourage economic development throughout the state.
- 6. Property rights. Private property shall not be taken for public use without just compensation having been made.
- 7. Permits. Applications should be processed in a timely and fair manner.
- 8. Natural resource industries. Maintain and enhance natural resource-based industries.
- 9. Open space and recreation. Retain open space, enhance recreational opportunities.
- 10. Environment. Protect the environment and enhance the state's high quality of life, including air and water quality, and the availability of water.
- 11. Citizen participation and coordination. Encourage the involvement of citizens.
- 12. Public facilities and services. Ensure that those public facilities and services necessary to support development shall be adequate.
- 13. Historic preservation. Identify and encourage preservation.
- 14. Climate change and resiliency. Ensure that comprehensive plans, development regulations, and regional policies, plans, and strategies adapt to and mitigate the effects of a changing climate.
- 15. Shoreline management (RCW 36.70A.480)<sup>2</sup>.

The Growth Management Act regulates every element in the Comprehensive Plan including the new Climate Element and Resiliency and Greenhouse Gas Emissions Sub-Elements. The general requirements for all elements in the Comprehensive Plan can be found in RCW 36.70A.070.

<sup>&</sup>lt;sup>1</sup> Municipal Research and Services Center (MRSC), Growth Management Act Basics, 2024 https://mrsc.org/explore-topics/planning/gma/growth-management-act-basics

<sup>&</sup>lt;sup>2</sup> Revised Code of Washington RCW 36.70A.020



1: Introduction & Summary

Solution Countywide Planning Policies Solution

#### Preface

- 1 Contents
- 2 Land Use
- 3 Rural
- 4 Natural Resource Lands
- 5 Environment
- 6 Shoreline
- 7 Housing
- 8 Transportation
- 9 Utilities
- 10 Capital Facilities
- 11 Economic

  Development
- 12 Climate and Resiliency
- 13 Implementation

**Appendices** 

4

Specific Growth Management Act requirements have been cited throughout the document as footnotes and linked to the Washington State Legislature website.

### Countywide Planning Policies

A city or county must coordinate its comprehensive plan with any other cities or counties with which it shares a common border (RCW 36.70A.100). To help facilitate this requirement, counties, in cooperation with cities within their boundaries, are responsible for establishing "countywide planning policies" (sometimes referred to as CPPs) that create a framework for where population growth and infrastructure investment will be directed within a given county (RCW 36.70A.210)<sup>3</sup>.

The Growth Management Act Steering Committee (GMASC) is the governing body of the Growth Management Act Committee – a planning organization composed of cities, towns, and Skagit County. An agreement, executed in 2002, established the Growth Management Act Committee and its steering and advisory committees. The GMASC develops recommendations on countywide planning policies, urban growth areas, and employment and population allocations to the Board of Skagit County Commissioners. A technical advisory committee provides advice to the GMASC and is composed of planning staffs from member jurisdictions<sup>4</sup>.

The Countywide Planning Policies establish regionally specific policies that are applied to all cities and Skagit County. The policies are revised concurrently with the Comprehensive Plan periodic updates. To review the most recently adopted Countywide Planning Policies visit <a href="https://www.skagitcounty.net/comprehensiveplan.">www.skagitcounty.net/comprehensiveplan.</a>

### Statewide and Regional Planning

The Growth Management Act encourages and, in some cases, mandates regional collaboration between jurisdictions and agencies. The Skagit County Comprehensive Plan is meant to work in conjunction with other partners and agency plans like:

- Skagit Council of Governments (SCOG) Comprehensive Plan Economic Development Strategy (CDES)
- Skagit 2040 (SCOG Regional Transportation Plan)
- Washington State Department of Transportation (WSDOT) Freight Mobility Plan
- WSDOT Rail Plan

<sup>&</sup>lt;sup>3</sup> Municipal Research and Services Center (MRSC), Comprehensive Planning, 2024, https://mrsc.org/explore-topics/planning/gma/comprehensive-planning#coordination

<sup>&</sup>lt;sup>4</sup> Skagit Council of Governments (SCOG), Growth Management Act Steering Committee, 2024, https://www.scog.net/growth-management/growth-management-act-steering-committee/



### Comprehensive Plan

2025-2045

#### 1: Introduction & Summary

Statewide and Regional Planning

#### Preface

- 1 Contents
- 2 Land Use
- 3 Rural
- 4 Natural Resource Lands
- 5 Environment
- 6 Shoreline
- 7 Housing
- 8 Transportation
- 9 Utilities
- 10 Capital Facilities
- 11 Economic

  Development
- 12 Climate and Resiliency
- 13 Implementation

**Appendices** 

- WSDOT Long-range Ferry Plan
- WSDOT Long-Range Statewide Transportation Plan
- WSDOT Bicycle Transportation and Pedestrian Walkways Plan
- WSDOT Statewide Public Transportation Plan (under development)
- Island & Skagit Counties Coordinated Public Transit Human Services Transportation Plan Update
- Skagit Transit Development Plan 2014-2019
- WSDOT Ferries Division Final Long Range Plan 2040

#### **Tribal Coordination**

Skagit County encompasses land within the ancestral territory of Indigenous Coast Salish Tribes named under the 1855 Treaty of Point Elliott. The County is committed to coordinating with Tribal Governments in its planning processes and continues to enhance government-to-government relations. Skagit County will continue to work with tribal governments and their representatives in its planning efforts and policies to protect cultural and natural resources.



## Comprehensive Plan

2025-2045

### 1: Introduction & Summary

Skagit County
Planning
Framework

#### Preface

- 1 Contents
- 2 Land Use
- 3 Rural
- 4 Natural Resource Lands
- 5 Environment
- 6 Shoreline
- 7 Housing
- 8 Transportation
- 9 Utilities
- 10 Capital Facilities
- 11 Economic

  Development
- 12 Climate and Resiliency
- 13 Implementation

Appendices

### Skagit County Planning Framework

#### **Growth Management Act**

**Skagit Countywide Planning Policies** 



#### **Skagit County Comprehensive Plan**

Comprehensive Plan/Zoning Map

2025 Capital Facilities Plan

2025 Transportation Improvement Program

2022 Parks and Recreation Plan

2025 Shoreline Master Program

#### Subarea Plans, Including:

Alger Community Plan (adopted by O20080015 on December 23, 2008);

Bayview Ridge Subarea Plan(most recently amended by O20140005 on November 17, 2014);

Guemes Island Subarea Plan (adopted by O20110001 on January 18, 2011);

Hamilton Subarea Plan (adopted by O20080010 on August 12, 2018).

#### Each of these plans other available at

www.skagitcounty.net/comprehensiveplan.



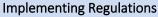
#### **Regional Plans**

Skagit Transit Long Range
Transportation Plan
SCOG Regional Transportation
Plan
SCOG Comprehensive

Economic Development Strategy

#### **Related Skagit County Plans**

Hazard Mitigation Plan Housing Action Plan



Skagit County Code Title 14 Unified Development Code





 Introduction & Summary

♦ The 2025 Update

#### Preface

- 1 Contents
- 2 Land Use
- 3 Rural
- 4 Natural Resource Lands
- 5 Environment
- 6 Shoreline
- 7 Housing
- 8 Transportation
- 9 Utilities
- 10 Capital Facilities
- 11 Economic

  Development
- 12 Climate and Resiliency
- 13 Implementation

Appendices

## The 2025 Update The Growth Management Act requi

The Growth Management Act requires local jurisdictions to periodically review and update their plans and development regulations every ten years in accordance with the Growth Management Act. The plans can be amended annually as well, but the periodic update requires a more comprehensive review to consider:

- Updated population and employment projections;
- Urban growth area sizing;
- Consistency with GMA and any recent updates to the act and related state statutes; and
- Evolving local circumstances.

For this periodic update there were two important pieces of legislation that impacted the Comprehensive Plan analysis and ultimately the final goals and policies adopted into the plan.

HB 1220 - In 2021, the Washington Legislature changed the way communities are required to plan for housing. House Bill 1220 (2021) amended the Growth Management Act (GMA) to instruct local governments to "plan for and accommodate" housing affordable to all income levels. This significantly strengthened the previous goal, which was to encourage affordable housing.

The amended law also directed the Department of Commerce to project future housing needs for jurisdictions by income level and made significant updates to how jurisdictions are to plan for housing in the housing element of their comprehensive plans. These new changes to local housing elements include:

- Planning for sufficient land capacity for housing needs, including all economic segments
  of the population (moderate, low, very low and extremely low income, as well as
  emergency housing and permanent supportive housing).
- Providing for moderate density housing options within Urban Growth Areas (UGAs), including but not limited to duplexes, triplexes and townhomes.
- Making adequate provisions for housing for existing and projected needs for all economic segments of the community, including documenting programs and actions needed to achieve housing availability.



1: Introduction & Summary

♦ The 2025 Update

#### Preface

- 1 Contents
- 2 Land Use
- 3 Rural
- 4 Natural Resource Lands
- 5 Environment
- 6 Shoreline
- 7 Housing
- 8 Transportation
- 9 Utilities
- 10 Capital Facilities
- 11 Economic

  Development
- 12 Climate and Resiliency
- 13 Implementation

**Appendices** 

8

Identifying racially disparate impacts, displacement and exclusion in housing policies and regulations, and beginning to undo those impacts; and identifying areas at higher risk of displacement and establishing anti-displacement policies<sup>5</sup>.

This legislation revised the following sections of the Growth Management Act: 36.70A.020, 36.70A.390, and 36.70A.030.

HB 1181 - Legislation signed into law in 2023 (HB1181) added a climate goal to the Growth Management Act (GMA) and requires local comprehensive plans to have a climate element. Climate elements must maximize economic, environmental, and social co-benefits and prioritize environmental justice to avoid worsening environmental health disparities. A climate element can take the form of a single comprehensive plan chapter or be integrated into several chapters/elements such as housing, transportation, and land use<sup>6</sup>. Skagit County is also required to adopt a resiliency sub-element and greenhouse gas emissions reductions sub-element.

This legislation revised the following sections of the Growth Management Act: 36.70A.020, 36.70A.480, 36.70A.280, 36.70A.320, 36.70A.190, 86.12.200, 36.70A.030, and 70A.125.180.

### 2025 Growth Forecast

In 205, the Board of County Commissioners adopted the Final 2045 Population, Housing, and Employment Targets, commonly referred to as growth targets in the State of Washington. The growth targets are set collaboratively with cities, towns, the County and the Skagit Council of Governments to help distribute growth where adequate services, facilities, and land are available. The Countywide Planning Policies set forth regional growth target policies, including requiring that eighty percent of the growth is allocated to urban growth areas and twenty percent of the growth is allocated to rural Skagit County. These growth targets are used to assess how land use needs to change to accommodate growth, housing, and employment.

#### 2025 Population Allocations

Urban Growth Areas	2022 Population Estimates	2045 Population Allocations	Amount	Percent of Total Growth
Anacortes	17,983	22,971	4,988	16.9%

<sup>&</sup>lt;sup>5</sup> Washington Department of Commerce, Updating GMA Housing Element, 2024 https://www.commerce.wa.gov/growth-management/housing-planning/housing-guidance/

 $<sup>^6</sup>$  Washington Department of Commerce, Climate Planning, 2024 https://www.commerce.wa.gov/growth-management/climate-planning/



# Comprehensive Plan 2025-2045

1: Introduction & Summary

The 2025 Update ♥

#### Preface

- 1 Contents
- 2 Land Use
- 3 Rural
- 4 Natural Resource Lands
- 5 Environment
- 6 Shoreline
- 7 Housing
- 8 Transportation
- 9 Utilities
- 10 Capital Facilities
- 11 Economic Development
- 12 Climate and Resiliency
- 13 Implementation

Appendices

Urban Growth Areas	2022 Population Estimates	2045 Population Allocations	Amount	Percent of Total Growth
Burlington	12,111	16,930	4,819	16.3%
Mount Vernon	37,679	46,460	8,781	29.7%
Sedro-Woolley	14,096	18,582	4,486	15.2%
Concrete	949	1,130	181	0.6%
Hamilton	302	302	0	0.0%
La Conner	980	1,191	211	0.7%
Lyman	425	425	0	0.0%
Bayview Ridge	1,694	1,694	0	0.0%
Swinomish	2,565	2,746	199	0.7%
Urban Growth Areas Subtotal	88,784	112,449	23,665	80.0%
Skagit County Rural Areas	42,465	48,381	5,916	20.0%
Total	131,249	160,830	29,581	100.0%

#### 2025 Housing Allocations

Urban Growth Areas	0-30%	31-50%	51-80&	81-100%	101-120%	Above	Total
	AMI	AMI	AMI	AMI	AMI	120% AMI	
Anacortes	943	604	422	226	201	546	2,942
Burlington	911	584	408	218	194	528	2,843
Mount Vernon	1,659	1,064	743	398	353	963	5,180
Sedro-Woolley	848	544	380	203	180	491	2,646
Concrete	35	22	15	8	7	20	107
Hamilton	0	0	0	0	0	0	0
La Conner	40	26	18	10	8	22	124
Lyman	0	0	0	0	0	0	0
Bayview Ridge	0	0	0	0	0	0	0
Swinomish	38	24	17	9	8	22	118
Urban Growth Areas	4,474	2,868	2,003	1,072	951	2,592	13,960
Subtotal							
Skagit County Rural	0	0	501	268	238	2,483	3,490
Areas							
Total	4,474	2,868	2,504	1,340	1,189	5,075	17,450



1: Introduction & Summary

♦ The 2025 Update

#### Preface

- 1 Contents
- 2 Land Use
- 3 Rural
- 4 Natural Resource
- 5 Environment
- 6 Shoreline
- 7 Housing
- 8 Transportation
- 9 Utilities
- 10 Capital Facilities
- 11 Economic

  Development
- 12 Climate and Resiliency
- 13 Implementation

**Appendices** 

Urban Growth Areas	2022 Population Estimates	2045 Population Allocations	Amount	Percent of Total Growth
Anacortes	9,503	12,648	3,145	15.3%
Burlington	11,640	17,410	5,770	28.1%
Mount Vernon	18,781	23,559	4,778	23.3%
Sedro-Woolley	4,640	7,040	2,400	11.7%
Concrete	391	506	115	0.6%
Hamilton	466	489	23	0.1%
La Conner	1,020	1,905	885	4.3%
Lyman	56	76	20	0.1%
Bayview Ridge	2,962	4,901	1,939	9.4%
Swinomish	1,140	1,579	439	2.1%
Urban Growth Areas Subtotal	50,599	70,113	19,514	95.1%
Skagit County Rural Areas	8,972	9,987	1,015	4.9%
Total	59,571	80,100	20,529	100.0%

### **Update Process**

The 2025 periodic update for the comprehensive plan was completed between January 2024 to June 2025. The periodic update was completed in the following phases listed below. For details about the public participation events and results please see the public participation results report in the appendix.

#### Comprehensive Plan Periodic Update Process Phases

#### 1. January to September 2024: Growth Allocations Adoption

Before the County can assess land capacity and housing availability for the Comprehensive Plan policies, the growth targets must be established through the Growth Management Act Steering Committee. Preliminary targets were released in early 2024, however, the growth targets for Skagit County were reconciled and finalized in September 2024. The Steering Committee made a recommendation for the Board of County Commissioners to adopt the growth targets in December 2024. The Board of County Commissioners adopted the growth targets in March 2025.

#### 2. January to July 2024: Data Collection and Analysis



1: Introduction & Summary

♦ The 2025 Update
§

#### Preface

- 1 Contents
- 2 Land Use
- 3 Rural
- 4 Natural Resource Lands
- 5 Environment
- 6 Shoreline
- 7 Housing
- 8 Transportation
- 9 Utilities
- 10 Capital Facilities
- 11 Economic

  Development
- 12 Climate and Resiliency
- 13 Implementation

**Appendices** 

11

As part of the data collection and analysis for the Comprehensive Plan, the County completed a land capacity analysis, housing needs assessments, transportation analysis, and review of existing regional and supporting plans and documents. These documents are available in the appendices.

#### 3. July to October 2024: Release Draft Comprehensive Plan Policies

Preliminary draft policies for all elements were presented at the Planning Commission between July to October 2024. For each meeting where preliminary draft policies were presented, a 30-day comment period was opened for public comments following the presentation.

#### 4. October 2024 to January 2025: Incorporate Comments Received

Based on the feedback collected from the Planning Commission and through public comment, Skagit County reviewed and revised the policies to better align with the County's collective vision and respond to agency comments collected.

#### 5. January to June 2025: Public Hearings and Adoption Process

The Planning Commission and Board of County Commissioners held several public briefings and public hearings with comments period between January 2025 to June 2025 for the Comprehensive Plan, updates to Title 14 development regulations, and Critical Areas Ordinance Update.

#### Climate Element Process (with Resiliency and Greenhouse Gas Emission Sub-elements)

In drafting a new climate element and sub-elements, Skagit County followed the guidance provided by the Washington Department of Commerce. The Climate Element Planning Guidebook was released in January 2024. Based on the guidance Skagit County completed the following analysis and engagement for the climate element and sub-elements. Reports for analyses mentioned below can be found in the appendix.

#### 1. Inventory Greenhouse Gas Emissions

The State completed a Greenhouse Gas Emissions inventory for Skagit County. This report establishes a baseline of greenhouse gas emissions to establish policies that will reduce greenhouse gases to net zero by 2050 in accordance with the State's Climate Commitment Act. The results of this inventory influenced the recommended policies in the GHG sub-element to support the statewide goal to reduce greenhouse gas emissions.

#### 2. Review Existing Policies and Plans

The current comprehensive plan was reviewed to identify gaps in climate related policy required for all Comprehensive Plans as of 2023 per HB 1181. Some climate related policies were integrated throughout the Comprehensive Plan elements to promote a user-friendly, efficient, method of implementing new climate related state requirements.

#### 3. Identify Climate Hazards, Inventory County Assets, Assess Vulnerability and Risk



1: Introduction & Summary

♥ Putting the Plan into Action ♥

#### Preface

- 1 Contents
- 2 Land Use
- 3 Rural
- 4 Natural Resource Lands
- 5 Environment
- 6 Shoreline
- 7 Housing
- 8 Transportation
- 9 Utilities
- 10 Capital Facilities
- 11 Economic

  Development
- 12 Climate and Resiliency
- 13 Implementation

**Appendices** 

12

Per the guidance provided by the State, Skagit County reviewed best available science to assess all possible climate related hazards that may impact Skagit County. County controlled or owned assets were also reviewed against each climate hazard to determine the assets with the vulnerability and risk from potential climate impacts. These results influenced the recommended policies in the Climate Element to substantially reduce the adverse impacts of climate related hazards, as required by state law<sup>7</sup>.

#### 4. Proposed Preliminary Draft Policies

Based on the results collected from the Greenhouse Gas Emissions inventory, review of climate hazards and assets, and review of vulnerability and risks, draft policies were presented to the Planning Commission in October 2024. A 30-day comment period was open following the Planning Commission meeting.

#### 5. Release Final Draft Policies with Comprehensive Plan

After reviewing public comments and comments received from regional and state agencies the final goals and policies were released with the entire comprehensive plan in February 2025 and presented at a series of meetings and hearings with the Planning Commission and Board of County Commissioners.

### Putting the Plan into Action

The Skagit County Comprehensive Plan provides a legally recognized framework for making decisions about land use in the unincorporated areas of Skagit County. It is intended to aid a broad range of public and private users, including property owners, the general public, community groups, developers, Skagit County officials, and other government agencies in making choices and decisions that may affect the quality of life in Skagit County. Responsibility for putting the Plan's policies into action relies on an understanding of several characteristics of the Comprehensive Plan:

It is a declaration of the community's vision, standards and expectations for future growth and development. The Plan's general goals and policies inform the purpose and intent of specific land use and development regulations, and contribute to a stable and predictable setting for economic and community development.

It guides the development of additional community plans and implementing regulations. The Plan is the framework for more detailed community plans. These more detailed community plans and

<sup>&</sup>lt;sup>7</sup> Revised Code of Washington, 36.70A.070 (9)(e) https://app.leg.wa.gov/rcw/default.aspx?cite=36.70a.070



 Introduction & Summary

♥ Plan Organization ♥

#### Preface

- 1 Contents
- 2 Land Use
- 3 Rural
- 4 Natural Resource Lands
- 5 Environment
- 6 Shoreline
- 7 Housing
- 8 Transportation
- 9 Utilities
- 10 Capital Facilities
- 11 Economic

  Development
- 12 Climate and Resiliency
- 13 Implementation

**Appendices** 

regulations consider specific local circumstances that may be unique to certain areas of unincorporated Skagit County.

It guides the provision of public facilities and services by integrating land use, infrastructure and human service delivery. The Comprehensive Plan provides the framework for decisions about public facilities and services (such as where facilities should be located to support planned growth). The Plan directs public spending to areas where growth is targeted.

It provides regional coordination and consistency with other jurisdictional planning efforts. The intent is that other public agencies (local, regional, state, federal, and tribal), in cooperation with Skagit County, use the Comprehensive Plan in conjunction with the Countywide Planning Policies, as a regional perspective or guidepost when developing other plans and growth policies, and when making project decisions.

It allows for citizen participation and involvement. Comprehensive planning is an evolving process which allows for periodic review and updates in response to changing community goals and vision as articulated by citizens, businesses, and interested organizations.

It protects citizen property rights while achieving countywide goals and policies. Implementation of the comprehensive plan is carried out through a process that assures regulatory or administrative actions do not result in unconstitutional taking of private property. The land use plan and implementing zoning provide reasonable use of private properties. A permit process system implements the Comprehensive Plan to ensure that there is consideration of applications in a timely manner. Comment and appeal procedures are included as appropriate to provide avenues for public and property owner input.

### Plan Organization

### Comprehensive Plan Policy Elements

Each element contains narrative description of the intent, context, or history related to the goals and policies. This narrative is not itself policy, but rather ancillary information that supports the policies. Following the narrative, each element recites the underlying Growth Management Act goals and Countywide Planning Policies, followed by the Comprehensive Plan's binding goals and policies.



 Introduction & Summary

♥ Plan Organization ♥

#### Preface

- 1 Contents
- 2 Land Use
- 3 Rural
- 4 Natural Resource Lands
- 5 Environment
- 6 Shoreline
- 7 Housing
- 8 Transportation
- 9 Utilities
- 10 Capital Facilities
- 11 Economic

  Development
- 12 Climate and Resiliency
- 13 Implementation

**Appendices** 

#### 1: Introduction and Summary.

This chapter does not contain policies, but provides a brief history and general description of Skagit County today, and offers a brief discussion on the Skagit Valley in its earlier days. It includes information on past comprehensive planning and public involvement, as well as how this comprehensive plan was developed and updated.

#### Consolidated Land Use Element

Land uses recognized in the Comprehensive Plan fall into four general categories: Urban, Rural, Natural Resource Lands, and Open Space. The following three chapters contain guiding policies for these land-uses, and together comprise the Land Use Element of the Comprehensive Plan:

#### 2: Urban, Open Space and Land Use Element

This Element addresses the general distribution and location, and the appropriate intensity and density of Urban and Open Space land uses. The Element also addresses certain land use goals and policies that are generally applied consistently across all land use categories: the treatment of historic land use approvals; pre-existing non-conforming uses; public uses; lot certification; and land divisions. The element also includes goals and policies for the establishment of regional, or difficult-to-site facilities referred to under state law as essential public facilities.

#### 3: Rural Element

This Element establishes broad goals and policies guiding residential, commercial, and industrial uses in unincorporated Skagit County consistent with the Growth Management Act's allowance of development in the rural area, including "limited areas of more intensive rural development," otherwise referred to as LAMIRDs.

#### 4: Natural Resource Lands Element

These policies guide long-range planning, programs, and regulations to conserve agricultural, forest and mineral resource lands.

#### **Unconsolidated Elements**

#### 5: Environment Element

The Environment Element provides the policy basis for the protection and regulation of critical areas, such as wetlands, aquifer recharge areas, frequently flooded areas, geologically hazardous areas, and fish & wildlife habitat conservation areas.



 Introduction & Summary

♥ Plan Organization ♥

#### Preface

- 1 Contents
- 2 Land Use
- 3 Rural
- 4 Natural Resource Lands
- 5 Environment
- 6 Shoreline
- 7 Housing
- 8 Transportation
- 9 Utilities
- 10 Capital Facilities
- 11 Economic

  Development
- 12 Climate and Resiliency
- 13 Implementation

**Appendices** 

15

#### 6: Shorelines Master Program Element

This element contains the goals, policies, and implementation procedures of the Skagit County Shorelines Master Program. Topics addressed include: shoreline use, conservation, public access, circulation, economic development, recreation, protection of historical, cultural, and educational values and, restoration and enhancement.

#### 7: Housing Element

This element contains plan policies that promote suitable living environments at all income levels, encourage housing maintenance, redevelopment, and safety, and promote faster approval time, when possible, in the permitting process.

#### 8: Transportation Element

This element details the transportation goals, objectives, and policies which set forth the adopted Level of Service (LOS) standards and other policy commitments for Skagit County as described in the Technical Appendix adopted as part of this Plan.

#### 9: Utilities Element

The policies in this element discuss the following: natural gas, telecommunications, electricity, solid waste, sewer, public water, water quality, drainage, flooding and storm runoff.

#### 10: Capital Facilities Element

The focus of this element is the planning and provision of needed public facilities for the County's unincorporated and countywide populations. This element includes the specific goals and policies that address capital costs, financing, levels of service methods and consequences, statutory requirements, and specific related goals and policies.

#### 11: Economic Development Element

This element details policies relating to economic needs such as: creating and maintaining diverse employment opportunities, protecting natural resource utilization, increasing non-resource industry diversity, promoting a range of commercial retail and service businesses, increasing tourism, conserving natural resources and open spaces and fostering a healthy public-private cooperative partnership in support of diverse business operations and investment.

### 12: Climate and Resiliency with Resiliency Sub-Element and Greehouse Gas Emissions Sub-Element

This element addresses how Skagit County can address natural hazards aggrevated by climate change, enhance natural areas for the purposes of hazard protection, enhance community resilience, reduce greenhouse gas emissions, reduce vehicle miles traveled, and prioritize reductions that benefit overburdened communities and promote environmental justice.



1: Introduction & Summary

♥ Plan Organization ♥

#### Preface

- 1 Contents
- 2 Land Use
- 3 Rural
- 4 Natural Resource Lands
- 5 Environment
- 6 Shoreline
- 7 Housing
- 8 Transportation
- 9 Utilities
- 10 Capital Facilities
- 11 Economic

  Development
- 12 Climate and Resiliency
- 13 Implementation

**Appendices** 

16

The Skagit County climate and resiliency element and sub-elements are integrated across all elements through policies. Policies that promote climate, resiliency, and GHG reductions are noted across the whole comprehensive plan will the following icons.



This resiliency icon appears throughout the Comprehensive Plan and represents policies that help address natural hazards aggravated by climate change, protect natural areas, and enhance community resilience.



This GHG icon appears throughout the Comprehensive Plan and represents policies that help address natural hazards aggravated by climate change, protect natural areas, and enhance community resilience.

#### 13: Implementation and Monitoring

This element describes the concepts involved in putting a plan into action, how this Plan is updated and amended, and how the Plan is monitored and evaluated. This element also addresses how the Plan and its development regulations will be applied at the community level, through the community planning process.

### **Appendices**

- Appendix A Acronyms and Definitions: Provides a list of key definitions and acronyms used throughout this document.
- Appendix B Skagit County Comprehensive Planning History: process from 1965 to the initial adoption of this Comprehensive Plan in 1997.
- Appendix C Transportation Element Technical Appendix
- Appendix D Land Capacity Analysis
- Appendix E Housing Needs Assessment
- Appendix F Climate Hazards and Assets Inventory
- Appendix G Climate Vulnerability Assessment
- Appendix H Greenhouse Gas Emissions Inventory
- Appendix I Public Participation Plan
- Appendix J Community Engagement Results Report



1: Introduction & Summary

♥ Plan Organization ♥

#### Preface

- 1 Contents
- 2 Land Use
- 3 Rural
- 4 Natural Resource Lands
- 5 Environment
- 6 Shoreline
- 7 Housing
- 8 Transportation
- 9 Utilities
- 10 Capital Facilities
- 11 Economic

  Development
- 12 Climate and Resiliency
- 13 Implementation

**Appendices** 

## Comprehensive Plan/Zoning Map and Supplemental Maps (under separate cover)

The Skagit County Comprehensive Plan/Zoning Map depicts general land uses, such as Urban Growth Areas, Rural lands, and Natural Resource Lands, among others. These land uses are guided by and designated countywide based on the policies and criteria set forth in the Comprehensive Plan. The Map also establishes zoning boundaries that are part and parcel of the Skagit County Code. Each land use designation includes one or more zoning districts, within which specific Skagit County land-use regulations apply. Such regulations are consistent with and carry out the policies of the Comprehensive Plan. Also shown on the map are federally designated lands such as national parks and wilderness areas.

In recent years, Skagit County has maintained a variety of maps on the County's website, such as the iMap interactive mapping tool at www.skagitcounty.net/maps/imap. Online mapping technology allows for greater public access, decreased mapping costs, and provides the most upto-date information available.



## Comprehensive Plan

2025-2045

1: Introduction & Summary

Skagit County
 Background
 Backgroun

#### Preface

- 1 Contents
- 2 Land Use
- 3 Rural
- 4 Natural Resource Lands
- 5 Environment
- 6 Shoreline
- 7 Housing
- 8 Transportation
- 9 Utilities
- 10 Capital Facilities
- 11 Economic

  Development
- 12 Climate and Resiliency
- 13 Implementation

Appendices

## 18

## 1 Introduction & Summary

Skagit County Background	20
Skagit County Values & Vision	21
Major Themes of the Community Vision	21

The primary purpose of comprehensive planning is to help the public and elected officials define objectives, set priorities, and seek solutions to long-term issues. The Comprehensive Plan provides a sense of direction, a broad overview of where a community is (existing conditions) and where it is going (trends and vision). It is a way of assuring that a community's health, safety and general welfare are protected by striving for and creating a better, more healthful, efficient and aesthetically pleasing environment in which to live.

The purpose of the Skagit County Comprehensive Plan is to address these principles within the framework of the Growth Management Act, providing goals, policies, and strategies for managing growth over the next 20 years.

### Skagit County Background

Skagit County is located in the northwestern portion of Washington State. It encompasses 1,735 square miles, ranks 21st in geographic size among the state's counties and had approximately 131,250 residents as of December 2022(Washington State Office of Financial Management).

Skagit County was established in 1883 and named after the river and one of the Indian tribes that lived along its banks. The Skagit River is the third largest in the western United States, flowing 78 miles through a diverse and beautiful land. The county stretches from the crest of the rugged North Cascade Mountains on the east, down through the fertile valleys, to saltwater beaches. The topography of Skagit County ranges from sea level to 8,966-foot Mount Logan and is reflected in the terms used for such places as the Skagit Flats, western islands, upper Skagit, Sauk, and Samish River Valleys, and the Cascades.

Skagit County has a marine climate affected by its proximity to Puget Sound and the Pacific Ocean resulting in mild winters and warm, drier summers. Agriculture is the dominant factor in Skagit County's economy and community character. Farming and ranching have been an important part



1: Introduction & Summary

Skagit County Values& Vision

#### Preface

- 1 Contents
- 2 Land Use
- 3 Rural
- 4 Natural Resource Lands
- 5 Environment
- 6 Shoreline
- 7 Housing
- 8 Transportation
- 9 Utilities
- 10 Capital Facilities
- 11 Economic

  Development
- 12 Climate and Resiliency
- 13 Implementation

**Appendices** 

19

of the community's heritage since early settlement in the 1800's. The Skagit Valley is regarded as one of the most fertile valleys in the world, producing major commodities, specialty crops, and vegetable seeds and flowers with unique market niches. Forest lands, which predominate much of the county's upland landscape, are another significant natural resource. The practice of forestry (logging, reforestation, and timber management) was established in the earliest stages of settlement in the county. Large-scale commercial forestry remains a vital industry and is practiced on well over 300,000 acres, or about 29% of Skagit County's total land area of 1.1 million acres. Fishing, both commercially and recreationally, is another natural resource industry that has influenced Skagit County economically and culturally. The mining industry similarly has much importance to the County economy. In addition to natural resource-based industries, the economy has diversified to include strengths in the areas of retail sales, contracting, fabrication, and services.

### **Skagit County Values & Vision**

Skagit County has a 60-year commitment to the value of planning. The first Comprehensive Plan was adopted in 1965 and was the guiding document for the county's physical development until the growth management era.

The 1965 Comprehensive Plan:

- Set the stage for farmland preservation.
- Identified logical areas for industrial and residential uses.
- Called for avoiding development in areas sensitive to or suffering from pollution.
- Introduced the County's first zoning and subdivision regulations.

### **Community Values**

The goals, objectives and policies of the Comprehensive Plan are based on these community vision statements and are an expansion of the Countywide Planning Policies and State GMA goals. The goals and policies are based on vision and values gathered through the 60-year planning of Skagit County with the 1965 being the foundational values for the Comprehensive Plan.

*Preserve the high quality of life*: Residents of Skagit County choose to live here for many reasons: natural beauty, clean air, good jobs, a good place to create a home and family. This plan seeks to



1: Introduction & Summary

Skagit County Values& Vision

#### Preface

- 1 Contents
- 2 Land Use
- 3 Rural
- 4 Natural Resource Lands
- 5 Environment
- 6 Shoreline
- 7 Housing
- 8 Transportation
- 9 Utilities
- 10 Capital Facilities
- 11 Economic

  Development
- 12 Climate and Resiliency
- 13 Implementation

**Appendices** 

20

foster this high quality of life for residents and future generations by providing for social, cultural, educational, economic, recreational, civic, transit, health, and safety needs.

Strive for government efficiency: This plan calls for efficient delivery of services in a cost-effective way by:

- Concentrating infrastructure investments and service delivery to support development patterns near cities and towns where a full range of local services are or can be made available.
- Looking to Skagit County to provide certain countywide, regional facilities and services.
- Relying primarily upon cities, towns and special purpose districts as the providers of local facilities and services appropriate to serve those local needs, except where the County is a local service provider.

Support economic opportunities: This plan strives to promote a strong and diverse economy for Skagit County residents through policies and programs that promote new business opportunities, increase family wage jobs and create a predictable regulatory environment for businesses and citizens. Sustainable economic development efforts will focus on providing all communities with a balance of jobs and housing and helping communities with redevelopment or new economic initiatives.

Increase the housing choices for all residents: Skagit County unincorporated residents live in a wide variety of home types: single family houses with yards, large rural lots, duplexes, apartments, and mobile homes. This plan seeks to increase housing opportunities for all residents (families, individuals, seniors, and persons with special needs). The plan promotes more choices for both owners and renters alike, such as single family homes on smaller lots, middle housing in LAMIRDS, creative opportunities for all types of home ownership, and high quality housing design that fits with surrounding neighborhoods and is located closer to jobs, in particular within UGAs.

Ensure that necessary transportation facilities and services are available to serve development at the time of occupancy and use: This plan provides a basis for targeting road and transit investments where growth is desired and for equitable contributions to the transportation system by new development.

Balance urban uses and environmental protection: This plan promotes an efficient and effective land use pattern within urban growth areas that respects environmental values by balancing urban uses with nature and open space. This will be achieved through careful site planning that maximizes developable land while respecting natural systems. This plan also proposes that the



1: Introduction & Summary

Skagit County Values& Vision

#### Preface

- 1 Contents
- 2 Land Use
- 3 Rural
- 4 Natural Resource Lands
- 5 Environment
- 6 Shoreline
- 7 Housing
- 8 Transportation
- 9 Utilities
- 10 Capital Facilities
- 11 Economic

  Development
- 12 Climate and Resiliency
- 13 Implementation

**Appendices** 

21

County consider community and joint planning to ensure natural systems continue functioning at a smaller geographical level while allowing the economy to expand.

Protect and retain rural lifestyles: This plan seeks to maintain the unique rural lifestyle for which Skagit County is widely known and cherished. Skagit County's rural communities and open spaces require protection and conservation from urban sprawl and suburban development patterns. Rural community character and open spaces are a valued part of Skagit County's diversity.

Protect and conserve agriculture, forest and mineral resource lands: Natural resource lands, such as farms and timber lands, provide economic, social, cultural and environmental benefits. This plan ensures that these areas, including mineral resource lands, continue to be viable today and into the future.

Protect and conserve the environment and ecologically sensitive areas, and preclude development and land uses which are incompatible with critical areas: This plan recognizes that the environment is an important public resource. Protecting and conserving the environment and ecologically sensitive areas is in the community's best interest. Development of areas susceptible to natural hazards may lead to inefficient use of limited public resources, jeopardize environmental resource functions and values, subject persons and property to unsafe conditions, and affect the quality of life.

Respect property rights: This plan respects private property rights by assuring that regulatory and administrative actions do not result in an unconstitutional taking of private property. Skagit County, in exercising its land use regulatory authority to protect the public health, safety and general welfare (Article XI Section 11 of the State Constitution), must respect private property rights by not exceeding the constitutional limits on its authority. Planning, land use regulations and zoning protect individual and community rights in the following ways:

- By avoiding nuisances through ensuring against incompatible neighboring land uses;
- By balancing public and private responsibilities that may have conflicting interests;
- By providing predictability that enhances the value of private property;
- By incorporating trends of population growth and resource availability to provide necessary public facilities;
- By providing codes, ordinances and regulations that organize a community's physical layout;
- By protecting and conserving the natural resources that provide us with clean air and water;



1: Introduction 8 Summary

Skagit County Values& Vision

#### Preface

- 1 Contents
- 2 Land Use
- 3 Rural
- 4 Natural Resource Lands
- 5 Environment
- 6 Shoreline
- 7 Housing
- 8 Transportation
- 9 Utilities
- 10 Capital Facilities
- 11 Economic

  Development
- 12 Climate and Resiliency
- 13 Implementation

**Appendices** 

22

- By protecting our heritage by preserving both natural and man-made resources, and scenic and cultural areas that generate civic pride;
- By assuring that each generation has responsibilities as a trustee of the environment for future generations;
- By attaining the widest range of land uses without degradation, risk to health or safety, or other undesirable and unintended consequences; and
- By recognizing that each person has a fundamental and inalienable right to a healthful environment and that each person has a responsibility to contribute to the protection and enhancement of the environment;
- By recognizing existing non-conforming land uses and the development rights associated with them.

Encourage citizen participation and involvement: This plan derives its strength from the thousands of citizens who have participated throughout the planning process to develop a vision for Skagit County's future. Skagit County has a diverse and vocal population whose opinions continually shape public policy. The development of Skagit County's Comprehensive Plan is the product of a planning process that included extensive public participation. Procedures provided for broad dissemination of all plan proposals and alternatives, opportunities for written comments, public meetings after effective notice, provision for open discussion, communication programs, information services and consideration of and response to public comments.

*Urban growth coordination: Continue inter-agency and city coordination to best use land in urban growth areas and focus growth near adequate facilities and services.* 

Emphasis on employment growth: This was identified in the 2016 update and reflects the desire by local elected officials to strengthen the local economy and emphasize growth in family wage jobs.

Emphasis on the preservation of resource land band: This was identified in the 2005 update highlighting the concern of farming, forestry, and other resource activities being threatened by the loss of the land to non-resource uses. In particular, the transfer of resource lands to non-profit corporations and other agencies for purposes of habitat protection or enhancement results in farms and forest land being taken out of natural resource production.

Closer coordination with natural hazard avoidance: This was identified in the 2005 update emphasizing the need to be more sensitive to the threats posed by devastating natural hazard events, particularly flooding. UGA expansion, rural community development, public facility siting



1: Introduction 8 Summary

Skagit County Values& Vision

#### Preface

- 1 Contents
- 2 Land Use
- 3 Rural
- 4 Natural Resource Lands
- 5 Environment
- 6 Shoreline
- 7 Housing
- 8 Transportation
- 9 Utilities
- 10 Capital Facilities
- 11 Economic

  Development
- 12 Climate and Resiliency
- 13 Implementation

**Appendices** 

and other forms of growth in identified hazard areas should be avoided through integrated comprehensive and hazard mitigation plans.

More and better incentives: This was identified during the 2005 update and called for toolbox methods for achieving the County's growth management goals for the preservations of resource lands, protection of critical areas, and preservation of property rights should be expanded.

### Themes from the 2025 Update

During the 2025 Periodic Update process between January 2024 to June 2025 Skagit County initiated a series of community and stakeholder engagement events to gather input on existing policies and new planning topics. The engagement strategies and activities used for this periodic update were heavily influenced by state legislation that required cities and counties to include new climate and resiliency elements in the comprehensive plans. Previous periodic updates included engagement data around these topics, therefore time and resources were prioritized to collect data about climate impacts, resiliency, and greenhouse gas emissions reductions.

Some of the key themes observed through this update were:

- Enhance resiliency in Skagit County: Although the climate and resiliency elements are required by the State, there is a strong sentiment in Skagit County, reflected in the engagement data, to improve the County's resiliency to climate related hazards.
- Housing Affordability: Affordable housing emerged as a top priority, with broad support for promoting housing at different income levels and in rural areas. addressing farmworker housing received particular praise, especially proposals to encourage urban housing development to minimize the impact on agricultural land. Community-oriented development strategies also garnered significant support, including reducing lot sizes in non-agricultural areas to create more parks, open spaces, and walkable neighborhoods, thereby enhancing both affordability and livability.
- Greenhouse Gas Emissions Reductions: There was strong support for reducing
  greenhouse gas emissions by promoting multi-modal transportation, expanding bike
  lanes, pedestrian infrastructure, and public transit. Commenters emphasized reducing
  vehicle miles traveled (VMT) by concentrating development and housing near existing
  infrastructure and services, creating more walkable, connected communities. Aligning
  land use with climate goals was seen as key to enhancing sustainability and resilience
  across Skagit County.

72



## Comprehensive Plan

2025-2045

2: Urban, Open Space and Land Use

♦ Introduction ♦

#### Preface

- 1 Contents
- 2 Land Use
- 3 Rural
- 4 Natural Resource Lands
- 5 Environment
- 6 Shoreline
- 7 Housing
- 8 Transportation
- 9 Utilities
- 10 Capital Facilities
- 11 Economic

  Development
- 12 Climate and Resiliency
- 13 Implementation

**Appendices** 

24

## 2 Urban, Open Space, and Land Use

Introduction	27
Land Capacity	30
Urban Growth Areas	
Bayview Ridge UGA	31
Swinomish UGA	
Open Space Areas	32
Public Open Space	
Public Open Space of Regional/Statewide Importance (OSRSI)	
Private Open Space	34
Open Space Taxation	34
Public Uses	34
Essential Public Facilities	34
GMA Mandate	35
Goals and Policies	

### Introduction

Skagit County's Comprehensive Plan focuses on a countywide, regional land use approach that is derived from Growth Management Act goals, Countywide Planning Policies, market and other factors affecting land development, projections about future trends, the community vision statements described in Chapter 1, and evolving public opinion.

The Plan is based on a vision of how Skagit County can grow and develop while protecting the region's high quality of life and equitably sharing public and private costs and benefits of growth. The Plan encourages well-managed development to protect public health, safety, and welfare,



2: Urban, Open Space and Land Use

#### Preface

- 1 Contents
- 2 Land Use
- 3 Rural
- 4 Natural Resource Lands
- 5 Environment
- 6 Shoreline
- 7 Housing
- 8 Transportation
- 9 Utilities
- 10 Capital Facilities
- 11 Economic

  Development
- 12 Climate and Resiliency
- 13 Implementation

Appendices

25

and to enhance Skagit County's community character, natural beauty, and environmental quality. The Comprehensive Plan establishes four general land use categories: Urban Growth Areas, the Rural Area, Natural Resource Lands, and Open Space areas. These various land use categories are distinguished from each other through land use *designations* that are reflected on the Skagit County Comprehensive Plan and Zoning Map. Each land use designation has a corresponding zoning district that contains the specific development standards for land use activities in that zone. Table 1 shows the general distribution of Urban, Rural, Natural Resource Land, and Open Space areas in the County.

Table 1: Land Use Designations and Acreage\*

Land Use Designations	Acreage
Public Open Space of Regional/Statewide Importance (OSRSI)	
National Forest	282,812
National Park & Recreation Areas	130,848
Wilderness	83,530
State Parks & Recreation Areas	5,425
Other	16,727
Subtotal	519,342
Natural Resource Lands (NRL)	
Secondary Forest (SF-NRL)	37,300
Industrial Forest (IF-NRL)	321,410
Rural Resource (RRc-NRL)	26,522
Agriculture (Ag-NRL)	88,506
Subtotal	473,738
Mineral Resource Overlay (MRO)	[61,492]
Rural Lands	
Rural Village Residential (RV)	2,717
Rural Intermediate (RI)	8,043
Rural Reserve (RRv)	70,126
Subtotal	80,886
Commercial/Industrial Lands	
Rural Business (RB)	184



2: Urban, Open Space and Land Use

♦ Introduction ♦

#### Preface

- 1 Contents
- 2 Land Use
- 3 Rural
- 4 Natural Resource Lands
- 5 Environment
- 6 Shoreline
- 7 Housing
- 8 Transportation
- 9 Utilities
- 10 Capital Facilities
- 11 Economic

  Development
- 12 Climate and Resiliency
- 13 Implementation

**Appendices** 

26

Land Use Designations	Acreage
Rural Freeway Service (RFS)	46
Rural Village Commercial (RVC)	25
Natural Resource Industrial (NRI)	183
Small-Scale Recreation & Tourism (SRT)	90
Rural Center (RC)	19
Rural Marine Industrial (RMI)	53
Small-Scale Business (SSB)	31
Master Planned Resort	113
Subtotal	744
Urban Growth Areas (UGA)	
Incorporated UGA Areas (not including incorporated water areas)	25,558
Unincorporated UGA Areas	12,447
Subtotal	38,005
Total	1,112,715

Source: Skagit County Mapping Services, 2024. Acreage figures are based on the best information and technology available. Accuracy may vary depending on the source of the information, changes in political boundaries or hydrological features, or the methodology used to map and calculate a particular land use. Bracketed figures represent an overlay to other land uses and do not contribute to the total acreage.

The Urban, Open Space, and Land Use Element addresses the general distribution and location, and the appropriate intensity and density, of Urban and Open Space land uses. There are separate elements for Rural and Natural Resource Lands—Element 3 and 4 respectively—because of their significance in Skagit County. The Urban, Open Space, and Land Use Element also addresses essential public facilities and certain land use goals and practices that are generally applied consistently across all land use categories: the treatment of historic land use approvals; pre-existing, non-conforming uses; public uses; lot certification; and land divisions.

The essential public facilities policies were moved from the Capital Facilities Element to the Land Use Element during the 2016 update. Essential public facilities are a land use issue because land use planning involves determining the appropriate placement of various uses in relation to other activities and functions occurring on the land. Since essential public facilities can have significant



2: Urban, Open Space and Land Use

#### Preface

- 1 Contents
- 2 Land Use
- 3 Rural
- 4 Natural Resource Lands
- 5 Environment
- 6 Shoreline
- 7 Housing
- 8 Transportation
- 9 Utilities
- 10 Capital Facilities
- 11 Economic

  Development
- 12 Climate and Resiliency
- 13 Implementation

**Appendices** 

impacts on the land and the populations living and working around them, it is important to consider how they fit into the larger land use planning picture.

### **Land Capacity**

Based on 2024 land capacity analyses conducted by Skagit County and cities for their UGAs, collectively there is adequate capacity to accommodate the allocated residential growth of 29,581 new people and the allocated employment growth of 20,529 new jobs by 2045. Countywide planning policies were revised in 2016 to add guidance on land capacity analysis and establish an annual land use monitoring program through the GMA Steering Committee. Each city and the county were evaluating their plans and addressing land uses and zoning to address the balance of GMA goals and unique local circumstances.

### **Urban Growth Areas**

Most new growth in Skagit County is encouraged to locate in Urban Growth Areas. These areas include the incorporated cities and towns and unincorporated land surrounding the incorporated areas that the County has determined to be necessary and appropriate for urban growth through the year 2036. Urban Growth Areas are designated in policy 2A-1.5. Each city or town in Skagit County has an Urban Growth Area (or UGA). The UGAs for the towns of La Conner and Lyman do not extend beyond their town limits, whereas the UGAs for the other municipalities include the incorporated area—the city or town itself—as well as additional land which may be added to the corporate limits through annexation. There are also two non-municipal Urban Growth Areas: the Bayview Ridge UGA, and the Swinomish UGA. Only about three percent of all land in Skagit County is designated urban.

The Urban Growth Area designation recognizes historic urban development patterns and present and future needs for urban land. An adequate supply of land through 2045 will ensure that immediate and future urban needs are met, and will provide for an orderly and efficient transition from low-intensity land use to urban land use over time. The establishment or modification of Urban Growth Area boundaries takes into consideration population and employment growth projections for the planning period, the ability of local jurisdictions to provide required urban services in an efficient and economical manner, and the protection of critical areas and Natural Resource Lands of long-term commercial significance.



2: Urban, Open Space, and Land Use

♥ Urban Growth Areas ♥

#### Preface

- 1 Contents
- 2 Land Use
- 3 Rural
- 4 Natural Resource Lands
- 5 Environment
- 6 Shoreline
- 7 Housing
- 8 Transportation
- 9 Utilities
- 10 Capital Facilities
- 11 Economic

  Development
- 12 Climate and Resiliency
- 13 Implementation

**Appendices** 

28

The County, cities, and towns have worked closely together to establish development standards for the unincorporated portion of municipal Urban Growth Areas that address the needs of property owners, the local jurisdictions and service providers. Prior to annexation, only low-intensity rural residential and commercial uses are allowed, to preclude land division patterns and uses that may prevent future development at full urban densities. Urban development may only take place concurrent with the availability of public services and capital facility programs. When property is annexed and services are made available, development may occur at appropriate urban densities, resulting in an orderly, economical transition from rural to urban land use patterns.

Since many of the policies in the Urban, Open Space, and Land Use Element refer to residential density, it is important to understand the difference between "gross density" and "net density." Gross density means the total number of dwelling units divided by the total land area of the site or area, excluding nothing. Net density means the total number of dwelling units divided by the net area of the lot or site. The net area excludes roads, public open spaces, community facilities, and critical areas.

### Bayview Ridge UGA

The only unincorporated Urban Growth Areas that are not expected to be annexed by a city or town are the Bayview Ridge UGA and the Swinomish UGA. The County has adopted a subarea plan and development regulations for the Bayview Ridge UGA that includes goals, policies, and land use and zoning designations specific to that area. The plan, development regulations, and land use designations were updated in 2013 and 2014 to expand the area within the UGA available for industrial development and to remove from the UGA lands previously intended for new urban residential development. The Bayview Ridge Subarea Plan has been developed following the goals, policies, and procedures contained in the Plan Implementation and Monitoring Element12 of this Comprehensive Plan.

The Bayview Ridge Subarea is 3,586 acres located approximately one mile west of the City of Burlington. The Bayview Ridge Subarea community is characterized by a mix of industrial/business uses, airport and aviation-related uses, pastureland, and a variety of residential uses. The land use designations for the subarea include:

- Bayview Ridge Residential (BR-R)
- Bayview Ridge Light Industrial (BR-LI)
- Bayview Ridge Heavy Industrial (BR-HI)



2: Urban, Open Space and Land Use

♦ Open Space Areas

#### Preface

- 1 Contents
- 2 Land Use
- 3 Rural
- 4 Natural Resource Lands
- 5 Environment
- 6 Shoreline
- 7 Housing
- 8 Transportation
- 9 Utilities
- 10 Capital Facilities
- 11 Economic

  Development
- 12 Climate and Resiliency
- 13 Implementation

**Appendices** 

29

- Aviation Related (AVR)
- Aviation-Related Limited (AVR-L)

These designations have been created to respond to the existing and anticipated future growth conditions within the subarea based on an extensive community-based planning process including environmental review. The subarea plan includes a capital facilities element and utilities element identifying needs and solutions for infrastructure improvements in support of anticipated growth.

#### Swinomish UGA

The Swinomish UGA is located within a portion of the Swinomish Indian Reservation. The County's authority and responsibility for planning and land use management within the Reservation is promulgated by federal and case law. In general terms, within the exterior boundary of the Swinomish Indian Reservation the interests of the Tribe extend to all lands regardless of ownership while the County's regulatory authority extends only to non-trust and non-tribal fee-simple lands. As such, the County's regulatory authority is put into practice by adopting the Residential District (R) land use designation for the non-trust and non-tribal fee-simple lands within the Swinomish UGA, with the exception of the Hope Island Inn which is designated Commercial (C).

### **Open Space Areas**

There are a variety of types of open space lands in Skagit County. Open space areas include greenbelt corridors within and between urban growth areas, green belts which connect critical areas, lands receiving open space tax incentives, resource lands, conservation easements, rural open space areas, park lands, and significant historic, archaeological, scenic and cultural lands.

In January 2009, Skagit County adopted the Skagit Countywide UGA Open Space Concept Plan, which identifies and prioritizes open space corridors and greenbelts within and between UGAs that include lands useful for recreation, wildlife habitat, trails, and connection of critical areas, and working farm and forestlands. The plan identifies and prioritizes open space and greenbelt lands desirable for public acquisition or continued private ownership and conservation. Any land acquisition under the plan will not include any condemnation actions but instead will only be achieved by voluntary donation, CaRD subdivision, or mutually agreeable sale.



## Comprehensive Plan

2025-2045

2: Urban, Open Space and Land Use

♦ Open Space Areas

#### Preface

- 1 Contents
- 2 Land Use
- 3 Rural
- 4 Natural Resource Lands
- 5 Environment
- 6 Shoreline
- 7 Housing
- 8 Transportation
- 9 Utilities
- 10 Capital Facilities
- 11 Economic

  Development
- 12 Climate and Resiliency
- 13 Implementation

**Appendices** 

30

### Public Open Space

Public open space areas include publicly owned lands that are dedicated or reserved for public use or enjoyment for recreation, scenic amenities, natural resource land management, or for the protection of environmentally sensitive areas. Where identified below to be of regional or statewide importance, such lands are designated on the Comprehensive Plan/Zoning Map. Other publicly held lands, such as local neighborhood parks, scenic roads and highways, shorelines, rivers and streams, and utility corridors, although not designated as open space on the Comprehensive Plan Map, nevertheless offer similar open space functions and benefits. However, certain areas may not be open to the public, such as utility corridors, road easements, etc., where ownership or public safety reasons may preclude public access, even though these areas may provide open space benefits to wildlife.

## Public Open Space of Regional/Statewide Importance (OSRSI)

The County has designated certain public open space areas on the Comprehensive Plan/Zoning Map as Public Open Space of Regional/Statewide Importance (OSRSI). These areas are so identified because their recreational, environmental, scenic, cultural and other open space benefit extend beyond the local area to be regional or statewide in significance. They include:

Deception Pass State Park; Sharpes Park and Montgomery-Duban Headlands; Burrows Island, Saddlebag Island; Hope Island; Ika Island; Huckleberry Island; Skagit Island; Hat Island; Larrabee, Rasar, and Bayview State Parks; PUD #1 Judy Reservoir; Skagit Wildlife Refuge; North Cascades National Park; Noisy Diobsud Wilderness; Glacier Peak Wilderness; Ross Lake National Recreation Area; Mount Baker National Forest; Seattle City Light Wildlife Mitigation Lands; Rockport State Park; WA Department of Natural Resources Natural Resource Conservation Areas and Natural Area Preserves; and portions of the Northern State Recreation Area.

### Private Open Space

There are several private organizations in Skagit County that in some way set aside lands for conservation purposes, such as for their ecological, scenic, or natural resource values. Private land trusts, such as Skagit Land Trust, San Juan Preservation Trust, and Nature Conservancy, among others, own or in some way administer a significant amount of land in Skagit County.



2: Urban, Open Space and Land Use

♥ Public Uses

#### Preface

- 1 Contents
- 2 Land Use
- 3 Rural
- 4 Natural Resource Lands
- 5 Environment
- 6 Shoreline
- 7 Housing
- 8 Transportation
- 9 Utilities
- 10 Capital Facilities
- 11 Economic

  Development
- 12 Climate and Resiliency
- 13 Implementation

**Appendices** 

31

These private organizations contribute to the preservation of wildlife habitat, biodiversity, natural and scenic greenbelts and open-space corridors. Through the use of such techniques as conservation easements, purchase of development rights, or the outright purchase of land, development of these lands is limited or precluded altogether.

### Open Space Taxation

Lands enrolled in a taxation program as defined in RCW 84.34 are identified in the Current Use Open Space Taxation Program map. This map also may change over time according to participation.

### **Public Uses**

Public Uses generally are government or quasi-government owned and operated facilities including primary and secondary schools, libraries, postal services, offices, training facilities, fire and police stations, and courts. Public Uses do not necessarily include Essential Public Facilities as provided for in Element 10 of this Comprehensive Plan.

Within each Comprehensive Plan land use designation, public uses may be considered as "special uses" under the Skagit County Unified Development Code. Public uses are reviewed as site specific projects so that public benefits and land use impacts can be analyzed and, if necessary, appropriate mitigation applied.

### **Essential Public Facilities**

State laws under the Growth Management Act require that comprehensive plans include a process for identifying and siting essential public facilities, or facilities that are generally difficult to site (RCW 36.70A.200). Examples of an essential public facility include state educational facilities, correctional facilities, transportation facilities, solid waste handling, mental health facilities, human services and more. As such, no local plan or development regulations can preclude the siting of these facilities.

Existing essential public facilities in Skagit County include:

- Skagit County Fairgrounds
- Skagit Regional Airport



2: Urban, Open Space and Land Use

#### Preface

- 1 Contents
- 2 Land Use
- 3 Rural
- 4 Natural Resource Lands
- 5 Environment
- 6 Shoreline
- 7 Housing
- 8 Transportation
- 9 Utilities
- 10 Capital Facilities
- 11 Economic

  Development
- 12 Climate and Resiliency
- 13 Implementation

**Appendices** 

- Skagit Transit Station
- Puget Sound Energy Fredonia Generating Station
- Skagit Valley Hospital
- Skagit County Jail
- Interstate 5
- State Route 20
- Washington State Ferries Anacortes Terminal



### Goals and Policies

Skagit County's land use goals and policies are implemented through land use designations and related zoning districts and regulations. Comprehensive Plan land use designations are intended to represent the most appropriate uses of land in the unincorporated portion of Skagit County. Designation criteria provide objective rationale for the application of land use designations to the Skagit County Comprehensive Plan/Zoning Map, based on the characteristics of the land.

This next portion of the Urban, Open Space, and Land Use Element describes the criteria and procedures for designating Urban Growth Areas; the policies that guide development and the provision of infrastructure within those areas; and the need for coordination and joint planning between the County and cities, towns, and tribal governments to ensure the necessary transition of governmental services within the Urban Growth Areas. In discussing municipal Urban Growth Areas, or those associated with a city or town, it is important to keep in mind that there is both an *incorporated portion* which is the area within the city or town limits, and an *unincorporated portion*, or the area outside of the municipal limits that may be added through annexation.



## Comprehensive Plan

2025-2045

2: Urban, Open Space and Land Use

#### Preface

- 1 Contents
- 2 Land Use
- 3 Rural
- 4 Natural Resource Lands
- 5 Environment
- 6 Shoreline
- 7 Housing
- 8 Transportation
- 9 Utilities
- 10 Capital Facilities
- 11 Economic

  Development
- 12 Climate and Resiliency
- 13 Implementation

**Appendices** 

33

#### **Urban Growth Areas**

Goal 2A Guide most future development into concentrated urban growth areas where adequate public facilities, utilities, and services can be provided consistent with the Countywide Planning Policies.

#### **Urban Growth Area Designation**

Goal 2A-1 Establish Urban Growth Areas in which urban development will be encouraged and outside of which growth can occur only if it is rural in character.



- policy 2A-1.1 Work with local jurisdictions to designate and maintain Urban Growth Areas (UGAs) of sufficient size to accommodate the County's 20-year urban population and employment allocations. Areas proposed for UGA designation shall meet the following criteria:
  - (a) Compact development can be accomplished through infill or expansion, while minimizing the fiscal and environmental impacts of growth and assuring opportunities for housing, jobs, and commerce.
  - (b) A range of governmental facilities and services presently exists or can be economically and efficiently provided at urban levels of service in a timely manner. These services include sewer, water, storm drainage, transportation improvements, fire and law enforcement protection, and parks and recreation.
  - (c) The area has a physical identity or social connection to an existing urban environment.
  - (d) Natural features and land characteristics are capable of supporting urban development without significant environmental degradation.
  - (e) The land does not have long-term, commercially significant value for agriculture, forestry, or mineral production and that can accommodate additional development without conflicting with activities on nearby natural resource lands.



2: Urban, Open Space and Land Use

Goals and Policies
 Goals and Policies
 Goals
 G

#### Preface

- 1 Contents
- 2 Land Use
- 3 Rural
- 4 Natural Resource Lands
- 5 Environment
- 6 Shoreline
- 7 Housing
- 8 Transportation
- 9 Utilities
- 10 Capital Facilities
- 11 Economic

  Development
- 12 Climate and Resiliency
- 13 Implementation

Appendices

34

The area includes identified patterns of development and likely future development pressure that needs to be addressed according to RCW 36.70A.130.Proposals for Urban Growth Area expansions shall be evaluated by the Growth Management Act Steering Committee. Proposals for Urban Growth Areas shall include a land capacity analysis; ability to provide urban services; patterns of development, impacts on critical areas, natural resource lands, and hazard areas; and compliance with related Countywide Planning Policies.

Urban Growth Area expansion proposals shall demonstrate that expansion is necessary within the 20-year planning period, that public facilities and services can be provided concurrent with development, and that reasonable efforts have been made to encourage infill and redevelopment within existing Urban Growth Area boundaries before those boundaries can be expanded.

policy 2A-1.3 In designating Urban Growth Areas, consider GMA requirements to provide for recreational lands, critical areas, open space corridors, greenbelts, and view sheds, and to avoid natural hazard areas prone to flooding or other risks to public safety.

policy 2A-1.4 Engage federally recognized Indian tribes that may be potentially affected by the proposed revision in meaningful consultation prior to the revision of the county's urban growth area according to RCW 36.70A.110.

policy 2A-1.5 The following Urban Growth Areas are designated within Skagit County:

#### Non-Municipal UGAs

Bayview Ridge

Swinomish

policy 2A-1.2

#### Municipal UGAs

Anacortes

Burlington

Concrete

Hamilton

La Conner



2: Urban, Open Space and Land Use

Goals and Policies
 Goals and Policies
 Goals
 G

#### Preface

- 1 Contents
- 2 Land Use
- 3 Rural
- 4 Natural Resource Lands
- 5 Environment
- 6 Shoreline
- 7 Housing
- 8 Transportation
- 9 Utilities
- 10 Capital Facilities
- 11 Economic

  Development
- 12 Climate and Resiliency
- 13 Implementation

**Appendices** 

35

Lyman

Mount Vernon

Sedro-Woolley

policy 2A-1.6 Overall residential densities within Urban Growth Areas shall be a minimum of four (4) dwelling units per net acre, when urban services are provided. Allow at least 2 accessory dwelling units on residential lots, and duplexes and other middle housing types in the UGAs where sewer is available according to RCW 36.70A.635.



#### Concurrency

- Goal 2A-2 Adequate urban public facilities and services shall be provided concurrently with urban development, as appropriate for each type of designated land use in the Urban Growth Area.
- policy 2A-2.1 Encourage growth in areas already characterized by urban development or where the appropriate levels of urban public facilities and services are established in adopted capital facilities plans.
  - (a) Ensure that adequate urban public facilities and services are provided in Urban Growth Areas concurrent with urban development.
  - (b) Implement streamlined standards and development procedures to encourage and facilitate development within the Urban Growth Areas.

#### **Urban Services**

- Goal 2A-3 Within the designated Urban Growth Areas, coordinate with the respective local jurisdictions and other service providers within the Urban Growth Areas to ensure that growth and development are timed, phased, and consistent with adopted urban level of service standards.
- policy 2A-3.1 Urban public facilities include: improved streets, roads, highways, sidewalks, road lighting systems and traffic signals; urban level domestic water systems, sanitary sewer systems, storm sewer systems, park and recreational facilities and schools



2: Urban, Open Space and Land Use

#### Preface

- 1 Contents
- 2 Land Use
- 3 Rural
- 4 Natural Resource Lands
- 5 Environment
- 6 Shoreline
- 7 Housing
- 8 Transportation
- 9 Utilities
- 10 Capital Facilities
- 11 Economic

  Development
- 12 Climate and Resiliency
- 13 Implementation

Appendices

36

as defined in the Capital Facilities Element with adopted level of service standards.

policy 2A-3.2 Urban public services include fire protection and suppression; emergency medical services; public safety; public health; education; recreation; environmental protection; and other services as identified in the Capital Facilities Element with adopted level of service standards.

policy 2A-3.3 Urban governmental services should not be extended to, or expanded in, rural areas except in those limited circumstances necessary to protect basic public health and safety and the environment, and when such services are financially supportable at rural densities and do not support urban development.

policy 2A-3.4 The process of siting of major industrial developments in the rural area with associated provision of urban facilities and services shall be in conformance with RCW 36.70A.365 and Countywide Planning Policy 2.6.

policy 2A-3.5 The process of siting new fully self-contained communities in the rural area with associated provision of urban facilities and services shall be in conformance with RCW 36.70A.350 and the Countywide Planning Policies.

#### Joint City-County Planning

Goal 2A-4 Conduct joint planning between the County and local jurisdictions for future annexation areas within the Urban Growth Areas in accordance with the Framework Agreement and the Countywide Planning Policies.



policy 2A-4.1 Joint planning should consider issues including, but not limited to:

- (a) coordination of development permit review.
- (b) assessment of the capacity of current public facilities and services to accommodate projected growth.
- (c) the phasing of development within the Urban Growth Area and the provision of capital improvements to the area concurrent with development.
- (d) the impacts of annexation on property owners, service providers, and other stakeholders in the Urban Growth Area.



2: Urban, Open Space and Land Use

Goals and Policies
 Goals and Policies
 Goals
 G

#### Preface

- 1 Contents
- 2 Land Use
- 3 Rural
- 4 Natural Resource Lands
- 5 Environment
- 6 Shoreline
- 7 Housing
- 8 Transportation
- 9 Utilities
- 10 Capital Facilities
- 11 Economic

  Development
- 12 Climate and Resiliency
- 13 Implementation

Appendices

37

- (e) fiscal impacts and cost/revenue implications of future annexations.
- (f) patterns of development in the UGAs.
- policy 2A-4.2 Use interlocal agreements, pre-annexation agreements, and/or development agreements to equitably allocate financial burdens and resolve other issues resulting from the transition of governance from the County to local jurisdictions.
- policy 2A-4.3 Work with local jurisdictions to implement the Countywide Planning Policies and address other regional land use, economic, and transportation issues through interlocal agreements and codes.

### **Commercial Development**

- Goal 2A-5 Encourage commercial and industrial development to locate in well-defined centers within the Urban Growth Areas. Prohibit new zoning that furthers the continuation of strip commercial development.
- policy 2A-5.1 Plan for compact commercial and industrial centers in the Urban Growth Areas and provide infrastructure accordingly.
- policy 2A-5.2 Attract commerce and industry to designated areas within Urban Growth Areas by ensuring an adequate supply of land with adequate urban public facilities and services.

### **Quality of Life**

- Goal 2A-6 Ensure a high quality of life within Urban Growth Areas.
- policy 2A-6.1 Foster development within Urban Growth Areas that creates and maintains safe, healthy and diverse communities. These communities should contain a range of affordable housing and employment opportunities, and school and recreational facilities, and be designed to protect the natural environment and significant cultural resources.
- policy 2A-6.2 Adopt plans, policies, codes, and development standards that promote public health by increasing opportunities for residents to be more physically active.

  Such actions include: concentrating growth into Urban Growth Areas, promoting



2: Urban, Open Space and Land Use

Goals and Policies
 Goals and Policies
 Goals
 G

#### Preface

- 1 Contents
- 2 Land Use
- 3 Rural
- 4 Natural Resource Lands
- 5 Environment
- 6 Shoreline
- 7 Housing
- 8 Transportation
- 9 Utilities
- 10 Capital Facilities
- 11 Economic

  Development
- 12 Climate and Resiliency
- 13 Implementation

Appendices

38

more compact urban development, allowing mixed-use developments, and adding pedestrian and non-motorized linkages where appropriate.

policy 2A-6.3 Concentrate facilities and services within Urban Growth Areas, using urban design principles, to make them desirable places to live, work, and play; increase the opportunities for walking and biking within the community; use existing infrastructure capacity more efficiently; and reduce the long-term costs of infrastructure maintenance.

### **Transformance of Governance**

- Goal 2A-7 Provide for the orderly transition from rural to urban development patterns within the unincorporated portions of the municipal Urban Growth Areas.
- policy 2A-7.1 Work with the cities and towns to ensure the cooperative and timely transfer of governmental responsibilities as urban development occurs.
- policy 2A-7.2 Limit land divisions and development intensities within the unincorporated Urban Growth Areas to rural levels until property is annexed, thereby creating an economic incentive to encourage annexation. Encourage annexation prioritization or phasing plans to ensure that utility extension is done in an orderly and affordable manner.
- policy 2A-7.3 Allow residential development within unincorporated Urban Growth Areas at rural densities prior to the provision of urban infrastructure, provided that future development at urban densities is not precluded.

### **Development Process**

- Goal 2A-8 Work with local jurisdictions to simplify the permitting process for land owners and developers within the unincorporated portions of the Urban Growth Areas.
- policy 2A-8.1 Maintain, in consultation with local jurisdictions, a common set of municipal Urban Growth Area zoning districts and development regulations for residential, commercial, industrial, and other land uses in the Urban Growth Areas.



Urban, Open Space and Land Use

Goals and Policies ♥

### Preface

- 1 Contents
- 2 Land Use
- 3 Rural
- 4 Natural Resource Lands
- 5 Environment
- 6 Shoreline
- 7 Housing
- 8 Transportation
- 9 Utilities
- 10 Capital Facilities
- 11 Economic

  Development
- 12 Climate and Resiliency
- 13 Implementation

**Appendices** 

39

- policy 2A-8.2 Maintain development regulations that follow standards generally consistent with those applied in the rural portions of the County prior to annexation and infrastructure availability. Through joint planning consider joint development standards between the County and city assigned to a UGA to facilitate urban development consistent with the community character and housing needs at all income levels.
- policy 2A-8.3 Maintain zoning maps for each of the Urban Growth Areas showing the zoning of all lands within the unincorporated portions of the Urban Growth Areas.
- policy 2A-8.4 Development at urban densities and/or intensities may be allowed prior to annexation. However, such development shall only be allowed if urban infrastructure is provided, and shall be subject to the standards of the future annexing jurisdiction.
- policy 2A-8.5 Any subdivision of land under these regulations shall include measures to ensure the accommodation of future rights-of-way for urban transportation infrastructure and utilities that will be required when the property is further subdivided and developed at urban densities and land uses.
- policy 2A-8.6 Collaborate with cities and towns to explore the feasibility of allowing urban levels of development within unincorporated urban growth areas.
- policy 2A-8.7 Collaborate with the Skagit Council of Governments to investigate the feasibility of revising Countywide Planning Policy 1.2 by reducing target growth allocations in rural areas.



### **Open Space**

As discussed in greater detail above, there are two major categories of Open Space in Skagit County: public, and private. Open space lands in private ownership play an important role in maintaining ecological, scenic, and natural resource values, but because of their private nature they are not shown on the Comprehensive Plan/Zoning Map. Public open space lands are those lands in public ownership that are dedicated or reserved for public use or enjoyment for recreation, scenic amenities, natural resource land management, or for the protection of environmentally sensitive areas. Where identified below to be of regional or statewide importance, such lands are designated on the Comprehensive Plan/Zoning Map. Other publicly



2: Urban, Open Space, and Land Use

Goals and Policies
 Goals and Policies
 Goals
 G

#### Preface

- 1 Contents
- 2 Land Use
- 3 Rural
- 4 Natural Resource Lands
- 5 Environment
- 6 Shoreline
- 7 Housing
- 8 Transportation
- 9 Utilities
- 10 Capital Facilities
- 11 Economic

  Development
- 12 Climate and Resiliency
- 13 Implementation

**Appendices** 

40

held lands, such as local neighborhood parks, scenic roads and highways, shorelines, rivers and streams, and utility corridors, *although not designated as open space on the Comprehensive Plan Map*, nevertheless offer similar open space functions and benefits.

- Goal 2B Recognize the important functions served by private and public open space, designate and map public open space of regional importance, and designate open space corridors within and between urban growth areas.
- policy 2B-1.1 Public open space areas shall be those lands in public ownership that are dedicated or reserved for public use or enjoyment for recreation, scenic amenities, natural resource land management, or for the protection of environmentally sensitive. These open space areas may include:
  - (a) Neighborhood and community parks. These should be linked by open space networks whenever possible.
  - (b) Land that offers special natural resource-based and recreational opportunities, such as: federal, state and local regionally important parks and recreation areas; islands; federal wilderness areas; wildlife refuges; lakes; reservoirs; creeks; streams; river corridors; shorelines and areas with prominent views.
  - (c) Lands which include a significant historic, archaeological, scenic, cultural or unique natural feature.
  - (d) Areas that take advantage of natural processes, wetlands, tidal actions and unusual landscape features such as cliffs and bluffs.
- policy 2B-1.2 Recognize public open space with recreational, environmental, scenic, cultural and other open space benefits that extend beyond the local area to be regional or statewide significance as Public Open Space of Regional/Statewide Importance (OSRSI).
- policy 2B-1.3 Consistent with RCW 36.70A.160, Skagit County should continue to work with its partners—partner governments, organizations, residents, and property owners—to identify, prioritize and conserve open space corridors within and between urban growth areas, including lands useful for recreation, wildlife habitat, trails, and connection of critical areas.



Urban, Open Space and Land Use

Goals and Policies
 Goals and Policies
 Goals
 G

#### Preface

- 1 Contents
- 2 Land Use
- 3 Rural
- 4 Natural Resource Lands
- 5 Environment
- 6 Shoreline
- 7 Housing
- 8 Transportation
- 9 Utilities
- 10 Capital Facilities
- 11 Economic

  Development
- 12 Climate and Resiliency
- 13 Implementation

**Appendices** 

- policy 2B-1.4 Private Open Space is privately owned land that has been or will be set aside by the operation of the Critical Areas Ordinance, by voluntary conservation or by other means. These lands may include:
  - (a) Critical areas as defined in the Critical Areas Ordinance.
  - (b) Lands with conservation and land reserve easements in place.
  - (c) Lands within urban growth areas that are wooded and serve a functional purpose in climate, noise, light or pollution control, or provide wildlife habitat or greenbelts.
  - (d) Lands that can provide for a separation between communities, minimize or prevent sprawl, provide a buffer between urban and rural areas, or between natural resource lands and rural areas.
- policy 2B-1.5 The Current Use Open Space Taxation Program includes properties utilized for agricultural, timber and open space uses as provided in RCW 84.34. Property owners should be encouraged to enroll in the Current Use Open Space Taxation Program.

### Land Use Approvals

- Goal 2C Recognize for a reasonable period of time land use approvals that have been granted but not yet acted upon. After landowner notification and the designated period of time, those approvals shall expire.
- policy 2C-1.1 Historic land use approvals such as conditional use permits, special use permits, and contract rezones that already have been exercised may continue to operate under the conditions of their original permit or land use approval. Any expansion or change beyond the conditions of the original permit or land use approval shall require a revised permit or land use approval.



Urban, Open Space and Land Use

#### Preface

- 1 Contents
- 2 Land Use
- 3 Rural
- 4 Natural Resource Lands
- 5 Environment
- 6 Shoreline
- 7 Housing
- 8 Transportation
- 9 Utilities
- 10 Capital Facilities
- 11 Economic

  Development
- 12 Climate and Resiliency
- 13 Implementation

**Appendices** 

42

### **Pre-Existing Non-Conforming Uses**

Goal 2D Prohibit expansions of pre-existing non-conforming uses that are not in conformance with the Comprehensive Plan or development regulations.

policy 2D-1.1 Nonconforming uses will be allowed to continue operation subject to County regulations governing nonconforming uses and general municipal police powers regarding health and safety. Expansion of such uses shall be limited to certain previously approved and therefore vested expansion plans.

### **Public Uses**

Public Uses, generally, are government or quasi-government owned and operated facilities such as primary and secondary schools, libraries, postal services, offices, training facilities, fire and police stations, and courts. Public Uses under this section do not necessarily include Essential Public Facilities.

Goal 2E Allow public uses as special uses in most comprehensive land use designations, to be reviewed on a site-specific basis.

policy 2E-1.1 Allow public uses in most land use designations. They should be reviewed as site-specific projects so that public benefits and land use impacts can be analyzed and, if necessary, mitigated.

Public uses on Natural Resource Lands are limited to those providing emergency services. Alternatives to the development of the use in the natural resource land must be provided.

### Lot Certification

Goal 2F Allow develop permits only for lots created in a legal manner consistent with state law and County regulations.

policy 2F-1.1 Establish and maintain a review process to determine whether lots on which development is proposed were created legally. Only lots created legally shall be considered for development permits pursuant to the provisions of RCW 58.17.210.



2: Urban, Open Space and Land Use

♥ Goals and Policies ♥

#### Preface

- 1 Contents
- 2 Land Use
- 3 Rural
- 4 Natural Resource Lands
- 5 Environment
- 6 Shoreline
- 7 Housing
- 8 Transportation
- 9 Utilities
- 10 Capital Facilities
- 11 Economic

  Development
- 12 Climate and Resiliency
- 13 Implementation

**Appendices** 

43

policy 2F-1.2 The performance standards used in reviewing substandard lots will seek to protect property rights and investment-backed expectations, as well as preserve natural resource lands and prevent sprawl.

### **Land Division**

Goal 2G Allow for the orderly division of land by providing for the creation of new lots meeting the dimensional standards of the zoning district in which the lots are located.

Encourage innovative land division technique as an alternative to traditional land division practices. These techniques allow flexibility in design and provide for better preservation of critical areas, natural resource lands and rural character.

Agricultural Land Preservation allows for the separation of an existing house from the existing larger parcel on lands designated Agricultural-Natural Resource Land and Rural Resource-Natural Resource Land, and is intended to encourage long-term agricultural land protection. This type of division allows flexibility to the landowner and protects the land with a conservation easement held in perpetuity.

Planned Unit Developments (PUD) or Planning Residential Developments (PRD) allow variations in controls related to density and other design elements. PUDs/PRDs are more appropriately located in urban growth areas or new fully contained communities where urban services and utilities are provided. They differ from standard land divisions because they routinely involve density bonus beyond what is normally permitted in a given land use designation or zone in exchange for meeting certain land use management objectives. PUDs often involve permitting of mixed uses (commercial/residential) development whereas PRDs are typically limited to residential uses.

- policy 2G-1.1 Allow the separation of an existing house from the larger parcel where it is located on lands designated Agricultural-Natural Resource Land and Rural Resource-Natural Resource Land in order to encourage long-term protection of agricultural land. Establish conservation easement on the separated resource land in perpetuity.
- policy 2G-1.2 Planned Unit Developments and Planned Residential Developments shall be allowed only in Urban Growth Areas where public services and utilities are available or will be provided concurrent with development.



2: Urban, Open Space and Land Use

#### Preface

- 1 Contents
- 2 Land Use
- 3 Rural
- 4 Natural Resource Lands
- 5 Environment
- 6 Shoreline
- 7 Housing
- 8 Transportation
- 9 Utilities
- 10 Capital Facilities
- 11 Economic

  Development
- 12 Climate and Resiliency
- 13 Implementation

Appendices

44

The Conservation and Reserve Development (CaRD) provisions allow innovative techniques to be used for land divisions in the Rural area and in certain circumstances on Natural Resource Lands. The CaRD land division concept is attractive because it provides future land use options and protects and conserves open space, natural resource lands, rural character and critical areas. It also allows landowners to maintain some equity and development potential on the land while retaining open spaces and minimizing infrastructure costs. In certain Rural land use designations, incentives are provided in the form of density bonuses to encourage voluntary participation in this approach to land division. Even where density bonuses are not provided, CaRD land divisions can reduce infrastructure and other costs.

policy 2G-1.3 Consider the following benefits when applying CaRD land divisions:

- (a) Flexibility in site development, which may result in more compact, clustered lots or environmentally sound use of the land, while maintaining the County's rural character.
- (b) Buffer areas to reduce land use conflicts between Rural and natural resource uses and the loss of Natural Resource Lands.
- (c) Reduction in housing costs due to reduced engineering, infrastructure, and development costs, smaller lot sizes, and more intense use of buildable areas.
- (d) Greater opportunity for property owners to derive reasonable economic use of the land by maintaining larger open space areas that may be used for the production of food, fiber, or minerals.
- (e) More flexible land development options in areas with potential to be designated urban growth areas in the future.
- (f) Allowance of bonus development lots when a landowner meets the various requirements of the CaRD provisions.
- (g) Large tracts of open space land held for recreation, natural resource management, and protection of critical areas and significant cultural resources.
- policy 2G-1.4 CaRD land divisions shall be designed to minimize impacts on neighbors, infrastructure systems, and the surrounding environment.



Urban, Open Space and Land Use

### Preface

- 1 Contents
- 2 Land Use
- 3 Rural
- 4 Natural Resource Lands
- 5 Environment
- 6 Shoreline
- 7 Housing
- 8 Transportation
- 9 Utilities
- 10 Capital Facilities
- 11 Economic

  Development
- 12 Climate and Resiliency
- 13 Implementation

**Appendices** 

45

policy 2G-1.5 Place conservation easements or conditions/covenants/restrictions (CCRs) for a specified period of time when CaRD land divisions are approved.

### **Essential Public Facilities**

Essential public facilities are facilities "typically difficult to site, such as airports, state education facilities, state or regional transportation facilities, state and local correctional facilities, solid waste handling facilities, and in-patient facilities including substance abuse facilities, mental health facilities, and group homes" (RCW 36.70A.200). The County and the cities may also identify additional public facilities that are essential to providing services without which development cannot occur.

These policies guide the process of identifying and siting of essential public facilities. The Comprehensive Plan may not preclude the siting of essential public facilities.

- Goal 2H Establish siting criteria and procedures for Essential Public Facilities of a statewide and countywide nature to ensure that they will not be excluded from Skagit County as long as their siting conforms with this Comprehensive Plan and the Countywide Planning Policies.
- policy 2H-1.1 Ensure that Comprehensive Plan policies do not prohibit or exclude the siting of essential public facilities.
- policy 2H-1.2 Use regulations and procedures to identify and site essential public facilities where there is a need, public review, and mitigation appropriate to the facility as follows:
  - (a) The state or local government proposing to site an essential public facility must provide a justifiable need for a public facility and for its location in Skagit County based upon forecasted needs and a logical service area;
  - (b) The state or local government proposing to site an essential public facility must establish a public process by which the residents of the County and affected communities, "host" municipalities, and all other affected jurisdictions, agencies and utilities have a reasonable opportunity to participate in and comment on the site selection process.



2: Urban, Open Space and Land Use

### Preface

- 1 Contents
- 2 Land Use
- 3 Rural
- 4 Natural Resource Lands
- 5 Environment
- 6 Shoreline
- 7 Housing
- 8 Transportation
- 9 Utilities
- 10 Capital Facilities
- 11 Economic

  Development
- 12 Climate and Resiliency
- 13 Implementation

**Appendices** 

- (c) The impact of siting new essential public facilities should be weighed against the impact of expansion of existing essential public facilities, with appropriate buffering and mitigation. During this process, possible appropriate mitigation measures may be determined.
- policy 2H-1.3 Ensure consistency with all federal, state, and county land use, development, and operational regulations and requirements including the policies of this plan. All State Environmental Policy Act provisions and concurrency of supporting capital facilities must be addressed as part of any project approval by Skagit County.
- policy 2H-1.4 Establish approval criteria for facility requirements and impacts. Proposals should be conditioned to be consistent with the County Comprehensive Plan, functional plans, and development regulations. The County may execute interlocal agreements regarding the siting, operation and/or expansion of such facilities within Skagit County. Agreements are encouraged to the extent they would result in locally beneficial siting decisions, facilitate the sponsor's voluntary provision of enhanced mitigation measures exceeding those required by applicable regulatory standards, and/or provide for mitigation of any disproportionate financial burden on the County created by the proposed facility.
- policy 2H-1.5 Ensure the applicant for a proposed essential public facility provides justification for the location of the facility based upon anticipated need and the service area.
- policy 2H-1.6 Encourage the siting of essential public facilities equitably so that no single community and no racial, cultural or socio-economic group should absorb an inequitable share of these facilities and their impacts. In addition, siting should consider environmental, economic, technical, and service area factors.



## Comprehensive Plan

2025-2045

3: Rura

♦ Introduction ♦

### Preface

- 1 Contents
- 2 Land Use
- 3 Rural
- 4 Natural Resource Lands
- 5 Environment
- 6 Shoreline
- 7 Housing
- 8 Transportation
- 9 Utilities
- 10 Capital Facilities
- 11 Economic

  Development
- 12 Climate and Resiliency
- 13 Implementation

Appendices

47

## 3 Rural

Intr	oduction	56	
Rur	al Character	57	
Rur	al Growth and Development	57	
Commercial and Industrial Uses Outside UGAs		60	
	Rural Village Commercial	61	
	Rural Center	61	
	Rural Freeway Service	61	
	Small Scale Recreation and Tourism	62	
	Natural Resource Industrial	62	
	Rural Marine Industrial	62	
	Small Scale Business	63	
	Rural Business	63	
	Master Planned Resorts	63	
Rur	al Water		
GM	A Mandate	65	
Goa	Goals and Policies		

## Introduction

The Growth Management Act requires counties include in their comprehensive plans:

a rural element [which includes] lands that are not designated for urban growth, agriculture, forest, or mineral resources. The rural element shall permit appropriate land uses that are compatible with the rural character of such lands and provide for a variety of rural densities and uses. It may also provide for clustering, density transfer, design guidelines, conservation easements, and other innovative techniques that will accommodate appropriate rural uses not characterized by urban growth. (RCW 36.70A.070 (5))



3: Rura

♥ Rural Character ♥

### Preface

- 1 Contents
- 2 Land Use
- 3 Rural
- 4 Natural Resource Lands
- 5 Environment
- 6 Shoreline
- 7 Housing
- 8 Transportation
- 9 Utilities
- 10 Capital Facilities
- 11 Economic

  Development
- 12 Climate and Resiliency
- 13 Implementation

**Appendices** 

48

This Element establishes broad goals and policies guiding residential, commercial, and industrial uses in unincorporated Skagit County consistent with the Growth Management Act's allowance of development in the rural area, including "limited areas of more intensive rural development."

This section provides documentation supporting the goals and policies in the Rural Element. It summarizes current conditions, describes the character of Skagit County's rural area, and provides background information on the rural land use designations. The Natural Resource Conservation Element describes the County's designated Natural Resource Lands, while the Land Use Element discusses Urban Growth Areas, Open Space areas, Public Uses, and other general land use matters.

### **Rural Character**

About 80,000 acres in Skagit County fall under one of the rural area designations. These lands are outside of the Urban Growth Areas and the designated Natural Resource Lands (Agriculture-NRL, Industrial and Secondary Forest-NRL, and Rural Resource-NRL). Table 2-1 on the following page shows the acreage of the various rural land use designations.

Skagit County's rural area is characterized by: large areas of relatively undeveloped land, in which natural features and vegetation predominate over the built environment; scattered unincorporated rural communities and villages; isolated rural businesses and industries; and regionally important recreation areas. The rural area land use designations provide a variety of living environments at lower than urban densities which are compatible with farming, fishing and timber management. Rural areas preserve historic and cultural structures and landscapes, retain open spaces, protect designated Natural Resource Lands and identified critical areas, and minimize service demands and costs on County government.

## Rural Growth and Development

In 2022, the population of the rural area was estimated to be 42,465 (including the small number of residents living on designated Natural Resource Lands). This was about one-third of the total County population. By 2036, the rural population is expected to be about 45,665, or less than 30 percent of the total. The rate of growth in the rural area should be lower than the urban rate. The Countywide Planning Policies state that over the 20-year planning period, no more than 20 percent of the County's growth should locate in the rural area. Based on the 2022 Skagit Council of Governments Growth Monitoring Report, the County and cities achieved a 75.4% urban and



## Comprehensive Plan

2025-2045

3: Rura

Rural Growth and Development \$\\ \\$

#### Preface

- 1 Contents
- 2 Land Use
- 3 Rural
- 4 Natural Resource Lands
- 5 Environment
- 6 Shoreline
- 7 Housing
- 8 Transportation
- 9 Utilities
- 10 Capital Facilities
- 11 Economic

  Development
- 12 Climate and Resiliency
- 13 Implementation

**Appendices** 

49

24.6% rural growth split over the years 2017-2022 reflecting the general success of growth management planning by the County and cities. In addition, limitations on water rights and measures to protect critical areas and resource lands may tend to further restrict rural residential development.

Table 1: Land Use Designations and Acreage\* (Source: Skagit County Mapping Services)

Land Use Designations	Acreage	
Rural Lands		
Rural Village Residential (RV)	2,717	
Rural Intermediate (RI)	8,043	
Rural Reserve (RRv)	70,126	
Subtotal	80,886	
Rural Commercial/Industrial Lands		
Rural Business (RB)	184	
Rural Freeway Service (RFS)	46	
Rural Village Commercial (RVC)	25	
Natural Resource Industrial (NRI)	183	
Small-Scale Recreation & Tourism (SRT)	90	
Rural Center (RC)	19	
Rural Marine Industrial (RMI)	53	
Small-Scale Business (SSB)	31	
Master Planned Resort (MPR)	113	
Subtotal	744	
Total	81,630	

<sup>\*</sup>Acreage figures are derived based on the best information and technology available. Accuracy may vary depending on the source of the information, changes in political boundaries or hydrological features, or the methodology used to map and calculate a particular land use.

The land use designations for the Rural Area allow for a variety of residential densities and ruraland natural resource-related businesses while protecting rural character. Several of these designations implement the Growth Management Act's allowance of "limited areas of more intensive rural development," or LAMIRDs, based on 1997 amendments to the Act. LAMIRDs allow greater development than is generally allowed in the rural area, provided that certain



## Comprehensive Plan

2025-2045

3: Rural

#### Preface

- 1 Contents
- 2 Land Use
- 3 Rural
- 4 Natural Resource Lands
- 5 Environment
- 6 Shoreline
- 7 Housing
- 8 Transportation
- 9 Utilities
- 10 Capital Facilities
- 11 Economic

  Development
- 12 Climate and Resiliency
- 13 Implementation

**Appendices** 

50

limitations are maintained to retain rural character and prevent sprawl. One category of LAMIRD recognizes areas that were already for the most part developed in 1990, when the Growth Management Act was adopted. These existing residential, commercial, or industrial areas primarily allow infill development, and must be contained within logical outer boundaries to prevent sprawl. Two other types of commercial LAMIRDs – small scale recreation and tourism uses, and isolated small scale businesses – may allow new development provided that development is contained and consistent with the surrounding rural character.

## Rural Residential Designations

The residential land use designations in the Rural Area are:

- Rural Intermediate (RI)
- Rural Village Residential (RVR)
- Rural Reserve (RRv)

All lands designated Rural Intermediate and Rural Village Residential are considered to be part of a LAMIRD that was predominantly developed by 1990 and contained by a logical outer boundary consisting of the "built environment."

In contrast to Rural Village Residential and Rural Intermediate, the Rural Reserve designation covers those portions of the rural area that were not already developed at higher densities in 1990. The Growth Management Hearings Boards have generally said that rural area densities must be one residence per five acres or lower – equating to lot sizes of five acres or larger – unless the area is designated a LAMIRD.

## Commercial and Industrial Uses Outside UGAs

In developing its rural commercial and industrial designations 1998 - 2000, Skagit County undertook an extensive review of existing commercial and industrial uses and zoning in the rural area. The County combined this information with an analysis of the commercial, industrial, and natural resource industrial uses allowed in the rural area under the Growth Management Act, to develop the following rural commercial and industrial land use designations:

- Rural Village Commercial (RVC)
- Rural Center (RC)



3: Rural

Substitution Commercial and Industrial Uses
Outside UGAs Substitution

### Preface

- 1 Contents
- 2 Land Use
- 3 Rural
- 4 Natural Resource Lands
- 5 Environment
- 6 Shoreline
- 7 Housing
- 8 Transportation
- 9 Utilities
- 10 Capital Facilities
- 11 Economic

  Development
- 12 Climate and Resiliency
- 13 Implementation

Appendices

51

- Rural Freeway Service (RFS)
- Small Scale Recreation and Tourism (SRT)
- Small Scale Business (SSB)
- Rural Business (RB)
- Natural Resource Industrial (NRI)
- Rural Marine Industrial (RMI)

Virtually all of these rural commercial or industrial designations may be categorized as a type of LAMIRD allowed under GMA. These designations are shown on the Comprehensive Plan/Zoning Map to indicate an existing use in the rural area meeting the appropriate land use designation criteria. In some cases, new rural commercial or industrial uses may be designated on the map following the map amendment process described in the Community Plans and Implementation Element. Comprehensive Plan amendment applications for new rural commercial or industrial designations require the submittal of a development proposal consistent with the designation criteria for the commercial or industrial designation being requested.

Following is a brief description of the various rural commercial and industrial land use designations. Greater detail is provided in the goals, policies, and designation criteria contained in the Rural Element. In some cases, detailed information has been removed from the designation policies and added to the narrative as a way to maintain the legislative history behind certain land use decisions.

## Rural Village Commercial

Rural Village Commercial districts are intended to serve as the major centers of rural commercial activity in the County unincorporated area. A Rural Village Commercial district is identified for each of the 10 Rural Villages in the County (Alger, Bay View, Big Lake, Clear Lake, Conway, Edison, Lake Cavanaugh, Lake McMurray, Marblemount and Rockport). Rural Village Commercial districts may be expanded through the annual Comprehensive Plan amendment cycle or through a community plan, provided that the district remains within the boundaries of the Rural Village itself. Rural Village Commercial districts are the top priority location under the Comprehensive Plan for new commercial development in the rural area. Rural Village Commercial districts existing within Rural Villages, which are pre-existing LAMIRDs surrounded by logical outer boundaries as allowed by RCW 36.70A.070(5)(d)(i) and (iv).



## Comprehensive Plan

2025-2045

### 3: Rural

School Commercial and Industrial Uses
Outside UGAs

#### Preface

- 1 Contents
- 2 Land Use
- 3 Rural
- 4 Natural Resource Lands
- 5 Environment
- 6 Shoreline
- 7 Housing
- 8 Transportation
- 9 Utilities
- 10 Capital Facilities
- 11 Economic

  Development
- 12 Climate and Resiliency
- 13 Implementation

**Appendices** 

52

### **Rural Center**

Rural Centers are clusters of small-scale commercial uses at selected locations in the unincorporated portion of the County. In some cases they include public uses such as a fire hall or post office. Typically they are located at crossroads of County roads, state routes, or major arterials. They are smaller in size and intensity than Rural Villages, but like their larger counterparts above, Rural Centers are intended to help meet existing and future commercial needs at existing areas of commercial activity. Rural Centers are pre-existing LAMIRDs surrounded by logical outer boundaries as allowed by RCW 36.70A.070(5)(d)(i) and (iv).

### Rural Freeway Service

Rural Freeway Service (RFS) areas were designated at portions of four Interstate 5 freeway interchanges in the rural area that had existing commercial development (or development commitments) as of 1990. They qualify as pre-existing LAMIRDs surrounded by logical outer boundaries as allowed by RCW 36.70A.070(5)(d)(i) and (iv). The County conducted extensive research in 1998 – 2001 to establish and verify that the properties currently designated RFS meet the GMA and Comprehensive Plan LAMIRD requirements. Each RFS-designated area underwent close scrutiny by the Western Washington Growth Management Hearings Board following appeals of those designations. Because the RFS designation recognizes areas that had existing commercial development or development commitments in 1990, Skagit County does not expect that new RFS areas will be designated.

### Small Scale Recreation and Tourism

The Small-Scale Recreation and Tourism designation is intended to foster economic development and diversification that is recreational or tourist-related, that relies on a rural location and setting, and that incorporates the scenic and natural features of the land. The SRT designation is consistent with the type of LAMIRD authorized by RCW 36.70A.070(5)(d)(ii).

### Natural Resource Industrial

The Natural Resource Industrial (NRI) designation is intended to support the production of agricultural, forest, and aquatic products by allowing processing facilities, limited direct resource sales, and limited natural resource support services. Examples of typical NRI uses include saw mills, agricultural or forest industry equipment maintenance, agricultural processing plants, and seafood processing and on-site sales. Mineral processing activities are generally guided by



## Comprehensive Plan

2025-2045

3: Rural

Substitution Commercial and Industrial Uses
Outside UGAs Substitution

### Preface

- 1 Contents
- 2 Land Use
- 3 Rural
- 4 Natural Resource Lands
- 5 Environment
- 6 Shoreline
- 7 Housing
- 8 Transportation
- 9 Utilities
- 10 Capital Facilities
- 11 Economic

  Development
- 12 Climate and Resiliency
- 13 Implementation

**Appendices** 

53

separate policies found in the Natural Resource Lands Element of the Comprehensive Plan. The NRI designation provides a location for natural resource processing and support services that does not remove designated natural resource lands from production. The NRI designation may qualify as a LAMIRD under RCW 36.70A.070(5)(d)(ii), if the site has been in industrial use since 1990, or under RCW 36.70A.070(5)(d)(iii), if the use is new.

### Rural Marine Industrial

The Rural Marine Industrial (RMI) designation is intended to recognize existing rural marine industrial facilities, to permit expansion of existing rural marine industrial activities that are water or shoreline dependent, and to provide for limited changes of use. The term "rural marine industrial facilities" includes harbors, marinas, docks, moorages, and other existing or permitted facilities that support and enable marine industry and commerce.

Because Skagit County has significant navigable waters, and a long and continuing history of marine related commerce and industry, a rural marine industrial designation is an essential component of Skagit County's comprehensive land use plan and its rural and natural resource-based economy.

Despite the abundance of navigable waters in Skagit County, marine access is very limited, particularly outside of Urban Growth Areas. Due to the state's Shoreline Management Act, the siting of new marine industrial facilities would be difficult. The Rural Marine Industrial designation seeks to utilize to best advantage those existing locations in the rural area with a history of marine industrial activity or regulatory approval, and with continuing use of the property for marine industrial purposes.

The RMI-designated properties were reviewed under, and found to comply with, the GMA criteria for limited industrial areas of more intensive rural development as authorized by RCW 36.70A.070(5)(d)(i).

### **Small Scale Business**

The Small-Scale Business (SSB) designation allows small-scale commercial or industrial activities involving the provision of services or fabrication or production of goods, primarily for clients and markets outside of the immediate rural area. The SSB designation may be applied to existing or new businesses, whereas the Rural Business designation applies only to businesses that were established as of June 1, 1997. The name of the designation was changed during the 2005 GMA Update from Cottage Industry/Small Scale Business to avoid any confusion with Home Based Business. A SSB may be substantially larger, and requires a designation on the Comprehensive



3: Rura

♥ Rural Water ♥

#### Preface

- 1 Contents
- 2 Land Use
- 3 Rural
- 4 Natural Resource Lands
- 5 Environment
- 6 Shoreline
- 7 Housing
- 8 Transportation
- 9 Utilities
- 10 Capital Facilities
- 11 Economic

  Development
- 12 Climate and Resiliency
- 13 Implementation

**Appendices** 

54

Plan/Zoning map, whereas Home Based Business does not. The SSB designation is a type of LAMIRD authorized by RCW 36.70A.070(5)(d)(iii).

### **Rural Business**

The Rural Business designation is intended to acknowledge certain significant uses in the rural area that were in existence as of June 1, 1997, when the Skagit County Comprehensive Plan was adopted, that do not match any of the other commercial and industrial Comprehensive Plan designations. The Rural Business (RB) designation provides reasonable expansion and change of use opportunities for these pre-existing rural uses. The designation is consistent with the Growth Management Act's allowance for "the intensification of development on lots containing isolated nonresidential uses" (RCW 36.70A.070(5)(d)(iii)). The Rural Business designation may not be appropriate for all pre-existing commercial uses in the rural area, if the use is more consistent continuing to operate under a special use permit, or if the granting of a commercial designation might jeopardize the appropriate use of surrounding Natural Resource Lands.

### Master Planned Resorts

Master planned resorts are self-contained and fully integrated planned unit developments, in settings of significant natural amenities, providing short-term visitor accommodations including a range of indoor or outdoor recreational facilities and visitor services. Master planned resorts are larger in scale, and involve greater potential impacts on the surrounding area, than uses permitted under the Small-Scale Recreation and Tourism designation. Master planned resorts may constitute urban growth outside of urban growth areas as limited by RCW 36.70A.360 and RCW 36.70A.362. Designation of Master Planned Resorts requires amending the Comprehensive Plan and Zoning Maps, prior to, or concurrent with an application for master plan review. The comprehensive plan amendment process should evaluate all the probable significant adverse environmental impacts from the entire proposal, even if the proposal is to be developed in phases, and these impacts shall be considered in determining whether any particular location is suitable for a Master Planned Resort.

### **Rural Water**

Pursuant to RCW 19.27.097 and RCW 58.17.110, Skagit County legally cannot issue a permit for a building requiring potable water or approve subdivision applications unless the applicant has a lawful and adequate water supply. Typically, the applicant provides a letter of availability from a



3: Rura

#### Preface

- 1 Contents
- 2 Land Use
- 3 Rural
- 4 Natural Resource Lands
- 5 Environment
- 6 Shoreline
- 7 Housing
- 8 Transportation
- 9 Utilities
- 10 Capital Facilities
- 11 Economic

  Development
- 12 Climate and Resiliency
- 13 Implementation

**Appendices** 

55

public water source such as PUD, provides demonstration of a water right, or proposes to use a permit-exempt well. Under Washington law, the State of Washington regulates water and its availability for appropriation, determining whether an applicant's proposed use of a well is lawful.

In 2001, the State of Washington adopted an Instream Flow Rule for the Skagit River Basin, establishing minimum river and stream flows for salmon habitat. Although the 2001 Rule in draft form allocated water for rural landowners and agriculture, the published 2001 Rule failed to provide a water allocation for rural landowners or agriculture.

In 2006, the State amended the 2001 Rule in an effort to fix this problem, establishing a small allocation for rural landowners and agriculture in the Skagit River Basin and each of its tributaries (the "2006 Amendment").

In 2008, the Swinomish Indian Tribal Community ("Swinomish") filed suit against the State in an effort to invalidate the 2006 Amendment. On October 3, 2013, the Washington Supreme Court ruled in favor of Swinomish, invalidating the 2006 Amendment. Swinomish v. State, Wa. Sup. Ct. Case No. 87672-0.

As a result of the *Swinomish* lawsuit, the State Department of Ecology provided the following guidance to Skagit County:

Skagit County is legally required to stop issuing building permits and subdivision approvals in the Skagit Basin that rely on new wells, unless Ecology approves a plan for mitigation (or a plan for reliance on an alternative water source during times when the minimum instream flow requirements set in WAC 173-503 are not met).

Skagit County is working with the State, PUD, and other stakeholders to ensure that rural landowners are able to utilize their land consistent with rural zoning requirements.

## **Goals and Policies**

### **Rural Area Characteristics**

The Skagit County rural landscape is characterized by open spaces with natural vegetation; a variety of rural residential densities; farms, forests, mining, and aquatic resource areas; small unincorporated rural communities; small, isolated rural commercial and industrial developments; and regionally important recreation areas.



3: Rura

#### Preface

- 1 Contents
- 2 Land Use
- 3 Rural
- 4 Natural Resource Lands
- 5 Environment
- 6 Shoreline
- 7 Housing
- 8 Transportation
- 9 Utilities
- 10 Capital Facilities
- 11 Economic

  Development
- 12 Climate and Resiliency
- 13 Implementation

**Appendices** 

The Rural Area land use designations provide a variety of living environments at lower than urban densities which are compatible with farming, fishing and timber management. Rural areas preserve historic and cultural structures and landscapes, retain open spaces, protect designated natural resource lands and identified critical areas and minimize service demands and costs on county government. The following goals and policies for the rural area include general intent statements based on the above discussion as well as the more formal policies for the designation of rural land uses. Urban and resource land use goals and policies are included in the Land Use and Resource Lands Elements.

### Goal 3A-1 Protect the rural landscape, character, and lifestyle by:

- (a) Defining and identifying rural lands for long-term use and conservation and resilience;
- (b) Providing for a variety of rural densities and housing opportunities;
- (c) Maintaining the character and historic and cultural roles of existing rural communities;
- (d) Allowing land uses which are compatible and in keeping with the protection of important rural landscape features, resources, and values;
- (e) Encouraging economic prosperity for rural areas; and
- (f) Ensuring that appropriate and adequate rural levels of service are provided.

### **Monitoring Rural Growth**

policy 3A-1.1 Monitor rural growth in relation to the target established in Countywide Planning Policy 1.2 that 80 percent of new growth should locate in urban areas. Analyze development trends to determine if changes in land use designations are necessary or additional regulatory techniques or measures are needed to assure compliance with targeted urban/rural population distribution goals.



3: Rura

#### Preface

- 1 Contents
- 2 Land Use
- 3 Rural
- 4 Natural Resource Lands
- 5 Environment
- 6 Shoreline
- 7 Housing
- 8 Transportation
- 9 Utilities
- 10 Capital Facilities
- 11 Economic

  Development
- 12 Climate and Resiliency
- 13 Implementation

Appendices

57

- Goal 3A-2 Provide for a variety of residential densities and affordable housing types and business uses that maintain rural character, respect farming and forestry, buffer natural resource lands, retain open space, minimize the demand and cost of public infrastructure improvements, provide for future Urban Growth Area expansion if needed, and allow rural property owners reasonable economic opportunities for the use of their land.
- policy 3A-2.1 Manage development in rural areas through density requirements that protect and maintain existing rural character, natural resource lands, open space, critical areas, significant cultural resources, and water resources, and that manage traffic volumes.
  - (a) Consistent with RCW 19.27.097, Skagit County will not issue a permit for a building requiring potable water unless the applicant can demonstrate they have a legal and adequate source of water and the water source meets drinking water standards.
  - (b) Consistent with RCW 58.17.110, Skagit County will not approve a land division unless the applicant can demonstrate they have a legal and adequate source of water.
  - (c) Skagit County should work with the state legislature, state agencies, landowners, tribes, and other affected parties to resolve the uncertainty over rural water availability and achieve a long-term solution that meets the needs of all affected parties consistent with state law.
- policy 3A-2.2 The rate of development in rural and resource areas should be in accordance with adopted Countywide Planning Policies stating that urban areas should accommodate 80 percent of new population growth, with the remaining 20 percent locating in non-urban areas. Monitor the pace of development in conjunction with the maintenance of data describing the inventory of available buildable land.
- policy 3A-2.3 Rural residential development near designated natural resource lands shall minimize potential conflicts and not contribute to the conversion of farm and forest land to non-resource uses. Encourage techniques such as land conservation, clustering and buffering.



3: Rural

### Preface

- 1 Contents
- 2 Land Use
- 3 Rural
- 4 Natural Resource Lands
- 5 Environment
- 6 Shoreline
- 7 Housing
- 8 Transportation
- 9 Utilities
- 10 Capital Facilities
- 11 Economic

  Development
- 12 Climate and Resiliency
- 13 Implementation

Appendices

58

- policy 3A-2.4 Encourage rural conservation and reserve development (CaRD) land divisions through public outreach and communication with property owners and developers.
- policy 3A-2.5 The design of rural residential developments near urban areas should include means to further subdivide at urban densities should these developments be added to the urban area in the future, using techniques such as conservation and reserve development (CaRD) land divisions.
- Policy 3A-2.6 Rural land-use designations within ¼ mile of the designated Mineral Resource
  Overlay shall be no greater than one dwelling unit per ten acres, except for
  isolated situations where higher densities, and an existing mining operation
  within the MRO, already exist. Where greater densities would normally be
  possible through a CaRD subdivision, such increase in density can be transferred
  to a portion of the property located outside the ¼ mile.
- policy 3A-2.7 Develop and implement standards to ensure that noise and light impacts from residential and commercial development in the rural area do not diminish rural character.
- Goal 3A-3 Ensure that public facilities, services, roads and utilities are properly planned for and provided, consistent with rural character, needs, and lifestyles.
- policy 3A-3.1 Priorities for funding public investment in rural areas shall be to maintain or upgrade existing facilities, services, and utilities to serve existing development at rural service standards. New facilities, services, roads, and utilities which support planned rural growth shall meet rural service standards.
- policy 3A-3.2 Continue to work with water providers such as Skagit PUD to extend public water service in rural areas where ground water supplies are limited, with the greatest emphasis being on areas already identified as pre-existing higher density rural areas with corresponding Comprehensive Plan designations and zoning, specifically Type 1 limited areas of more intensive rural development (LAMIRDs).
- policy 3A-3.3 Standards and plans for structures, roads and utility systems, and other public services and facilities shall be consistent with rural densities and uses. Such facilities and services shall be such designed, constructed, and provided to



3: Rural

#### Preface

- 1 Contents
- 2 Land Use
- 3 Rural
- 4 Natural Resource Lands
- 5 Environment
- 6 Shoreline
- 7 Housing
- 8 Transportation
- 9 Utilities
- 10 Capital Facilities
- 11 Economic

  Development
- 12 Climate and Resiliency
- 13 Implementation

**Appendices** 

minimize the alteration of the landscape and the impacts to rural residents and community character, to preserve natural systems, to protect critical areas, to protect important land features such as ridgelines, to retain historic and cultural structures/landscapes, and scenic amenities.

- policy 3A-3.4 The County's public health responsibility for ensuring adequate wastewater treatment includes the determination of failing on-site septic systems, technical assistance to property owners, and actions to require necessary improvements. These services may include community plans and other strategies for creating area-wide solutions when surface waters or groundwater is threatened.
- policy 3A-3.5 On-site wastewater systems are preferred to treat and dispose of effluent in rural areas. Community on-site systems or decentralized treatment systems may be used in land divisions or to serve limited areas of more intensive rural development (LAMIRDs).
  - (a) The size of a community or large on-site sewage system for a designated LAMIRD shall be limited to the build-out potential of all development within the LAMIRD's designated boundaries, unless it is also needed to addresses existing public health, safety or welfare issues of properties outside of the LAMIRD.
  - (b) The size of a community or large on-site sewage system for a land division shall be limited to the number of residential units allowed under the land division. The system may not be used for development that is not part of the proposal land division unless it is found to be needed, in the land division review process, to address existing public health, safety and welfare issues of existing development.
- policy 3A-3.6 Consistent with the Countywide Planning Policies, urban services shall not be extended into or expanded in rural areas except in those limited circumstances shown to be necessary to protect basic public health and safety and the environment, and only when the urban services are financially supportable at rural densities and their extension or expansion does not allow urban development.



3: Rura

#### Preface

- 1 Contents
- 2 Land Use
- 3 Rural
- 4 Natural Resource Lands
- 5 Environment
- 6 Shoreline
- 7 Housing
- 8 Transportation
- 9 Utilities
- 10 Capital Facilities
- 11 Economic

  Development
- 12 Climate and Resiliency
- 13 Implementation

**Appendices** 

60

### **Limited Areas of More Intensive Rural Development**

The Rural Area provides a choice of living environments and rural- and natural resource-related economic activities through a mix of large lots, conservation and reserve development (CaRD) land divisions, and limited areas of more intensive rural development. Amendments to the Growth Management Act adopted in 1997 as part of ESB 6094 established that "the rural element may allow for limited areas of more intensive rural development..." or LAMIRDs (RCW 36.70A.070(5)(d)). These limited areas include the infill, development, or redevelopment of existing commercial, industrial, residential, or mixed-use areas; the intensification of development on lots containing or new development of small scale recreational or tourist uses; and the intensification of development on lots containing isolated nonresidential uses or new development of isolated cottage industries and isolated small-scale businesses that are not principally designed to serve the rural population but that provide job opportunities for rural residents.

The identification of the Rural Village and Rural Intermediate designations as Limited Areas of More Intensive Rural Development (LAMIRD) does not by its name, label or designation automatically confer any increased development potential to these areas. The LAMIRD label is only intended to indicate that Rural Villages and Rural Intermediate areas are designated consistent with the requirements of RCW 36.70A.070(5)(d). The LAMIRD label itself does not grant any increased land uses, intensities, or densities not already allowed for in the Comprehensive Plan policies and development regulations applicable to the Rural Village Residential or Rural Intermediate designations.

- Goal 3B Allow Limited Areas of More Intensive Rural Development, consistent with the Growth Management Act, to recognize historic rural residential, commercial, and industrial development patterns, rural recreational and tourism uses, and provide employment opportunities for rural residents.
- policy 3B-1.1 Designate various rural land uses in the following Limited Areas of More Intense Rural Development (LAMIRDs) categories authorized by RCW 36.70A.070(5)(d):

  1. Existing commercial, industrial, residential, or mixed-use areas 2. Small scale recreation and tourism use areas 3. Intensification of development on lots containing nonresidential uses.
- policy 3B-1.2 Establish the logical outer boundary of an area of more intensive rural development as follows:



3: Rura

Goals and Policies
 Goals and Policies
 Goals
 G

#### Preface

- 1 Contents
- 2 Land Use
- 3 Rural
- 4 Natural Resource Lands
- 5 Environment
- 6 Shoreline
- 7 Housing
- 8 Transportation
- 9 Utilities
- 10 Capital Facilities
- 11 Economic

  Development
- 12 Climate and Resiliency
- 13 Implementation

Appendices

- (i) Ensure preservation of the character of existing natural neighborhoods and communities;
- (ii) Follow physical boundaries such as bodies of water, streets and highways, and land forms and contours,
- (iii) Prevent abnormally irregular boundaries, and
- (iv) Provide public facilities and public services in a manner that does not permit low-density sprawl; and
- (v) Shall not extend beyond the existing areas or uses as described above is one that was in existence on July 1, 1990.
- policy 3B-1.3 Allow Type 1 LAMIRDs consisting of commercial, industrial, residential, or mixed use areas in the following land use designations:
  - (a) Rural Village Residential.
  - (b) Rural Intermediate.
  - (c) Rural Village Commercial, which must fall within the Rural Village Residential boundary.
  - (d) Rural Center.
  - (e) Rural Freeway Service.
  - (f) Rural Marine Industrial.
  - (g) Some Natural Resource Industrial designations also meet these "(d)(i)" LAMIRD requirements, but not all. New natural-resource related uses are also allowed in the rural area under GMA, provided they remain compatible with rural character and do not promote sprawl.
- policy 3B-1.4 Minimize and contain Type 1 LAMIRDs, as appropriate, to avoid additional low-density sprawl in the rural area in accordance with RCW 36.70A.070(5)(d):



3: Rural

Goals and Policies
 Goals and Policies
 Goals
 G

#### Preface

- 1 Contents
- 2 Land Use
- 3 Rural
- 4 Natural Resource Lands
- 5 Environment
- 6 Shoreline
- 7 Housing
- 8 Transportation
- 9 Utilities
- 10 Capital Facilities
- 11 Economic

  Development
- 12 Climate and Resiliency
- 13 Implementation

**Appendices** 

- (a) Lands included in such existing areas or uses shall not extend beyond the logical outer boundary of the existing area or use, thereby allowing a new pattern of low-density sprawl.
- (b) Existing areas are those that are clearly identifiable and contained and where there is a logical boundary delineated predominantly by the built environment, but that may also include undeveloped lands if limited as provided in RCW 36.70A.070(5)(d).
- policy 3B-1.5 Apply Small Scale Recreation and Tourism designation as a Type 2 LAMIRD, which allows:
  - (a) The intensification of development on lots containing, or new development of, small-scale recreational or tourist uses, including commercial facilities to serve those recreational or tourist uses, that rely on a rural location and setting, but that do not include new residential development.
  - (b) A small-scale recreation or tourist use is not required to be principally designed to serve the existing and projected rural population.
  - (c) Public services and public facilities are limited to those necessary to serve the recreation or tourist use and shall be provided in a manner that does not permit low-density sprawl.
- policy 3B-1.6 The County's Small-Scale Business and Rural Business designations are based on a third type of LAMIRD allowed under GMA. There are distinctions between the two designations: Small-Scale Business may be applied to a new use in the rural area, whereas a Rural Business must have existed on June 1, 1997. Both designations are consistent with RCW 36.70(A).070(5)(d)(iii) which permits:
  - (a) The intensification of development on lots containing isolated nonresidential uses or new development of isolated cottage industries and isolated small-scale businesses that are not principally designed to serve the existing and projected rural population and nonresidential uses, but do provide job opportunities for rural residents.



3: Rura

Goals and Policies
 Goals and Policies
 Goals
 G

### Preface

- 1 Contents
- 2 Land Use
- 3 Rural
- 4 Natural Resource Lands
- 5 Environment
- 6 Shoreline
- 7 Housing
- 8 Transportation
- 9 Utilities
- 10 Capital Facilities
- 11 Economic

  Development
- 12 Climate and Resiliency
- 13 Implementation

Appendices

63

- (b) Rural counties may allow the expansion of small-scale businesses as long as those small-scale businesses conform with the rural character of the area as defined by the local government according to RCW 36.70A.030(14).
- policy 3B-1.7 Expand the type of housing units allowed in LAMIRDs where public facilities and services provide sufficient capacity, to include middle housing types such as townhouses, triplexes, and fourplexes and manufactured and tiny homes.
- policy 3B-1.8 Consider a demonstration program within LAMIRDs to encourage and incentivize more affordable housing types, where it can be demonstrated that public facilities and services provide sufficient capacity.
- Resorts and Major Industrial Developments, both of which are a type of urban use that may take place under certain circumstances in the rural area; and Open Space uses. Land use designation policies for agricultural, forest, rural resource, and mineral resource lands are included in the Natural Resource Lands Element.

## **Rural Residential Designations**

- Goal 3C Provide for a variety of rural residential land use densities while retaining the rural landscape, character, and lifestyles.
- policy 3C-1.1 Rural Reserve (RRv). The Rural Reserve designation applies to all rural areas outside of the following designations: Natural Resource Lands, Rural Intermediate, Rural Village Residential, any of the various Rural commercial/industrial designations, Open Space of Statewide/Regional Significance, or Urban Growth Area. The maximum allowed residential gross density is 1 residence per 5 acres in conservation and reserve development (CaRD) land divisions, and 1 residence per 10 acres in standard land divisions.
- policy 3C-1.2 Apply Rural Intermediate and Rural Village Residential Type 1 LAMIRDs under RCW 36.70A.070(5)(d)(i).
- policy 3C-1.3 **Rural Intermediate (RI).** The Rural Intermediate (RI) designation applies to rural areas where the average existing and/or surrounding parcel density is predominantly more than or equal to 1 parcel per 2.5 acres or 1/256th of a section, not including any lands within a UGA. If rural lands proposed to be added



3: Rura

Goals and Policies
 Goals and Policies
 Goals
 G

#### Preface

- 1 Contents
- 2 Land Use
- 3 Rural
- 4 Natural Resource Lands
- 5 Environment
- 6 Shoreline
- 7 Housing
- 8 Transportation
- 9 Utilities
- 10 Capital Facilities
- 11 Economic

  Development
- 12 Climate and Resiliency
- 13 Implementation

Appendices

64

to the RI designation have a density of less than 1 parcel per 2.5 acres, these lands must be included in any calculation of "average existing and/or surrounding parcel density." These RI designations are intended to balance property rights in the legally vested lots and the built environment that is reflected in certain rural areas of the County with the GMA requirements to minimize sprawl and concentrate growth in urban areas. (There are many pre-existing lots in the RI designation that are significantly smaller than the 2.5 acre minimum parcel size that applies to new land divisions in RI.)

Areas may be considered for designation as RI by identifying clearly-contained logical boundaries that are delineated predominantly by the built environment existing on July 1, 1990, per policy 3B-1.2 above. However, in some cases, where lots were legally created since that time, but prior to adoption of the Comprehensive Plan and have either been developed, or have vested rights to develop at those densities, RI designation may be appropriate on those lots as well. Finally, as described in more detail under the Rural Study Areas policies in the Plan Implementation and Monitoring Element, some RI density may be appropriate in one or more of those study areas, but only after completion of the necessary community plan.

- (a) The RI designation does not necessarily apply to every existing lot smaller than 2.5 acres in the County since, to do so, could result in a pattern of scattered and unconsolidated areas of more intense rural development.
- (b) Within the Rural Intermediate designation, the minimum lot size that may be created through a land division is 2.5 acres, resulting in a maximum residential gross density of 1 dwelling unit per 2.5 acres.
- policy 3C-1.4 The purpose of the Rural Intermediate designation is to provide and protect land for residential living in a rural atmosphere, taking priority over, but not precluding, limited non-residential uses appropriate to the density and character of this designation. Long-term open space retention and critical area protection are encouraged.
- policy 3C-1.5 Rural Village Residential (RVR). shall be located only in designated Rural areas.

  Rural Village designation and densities are based on existing rural residential and commercial development patterns and uses, environmental constraints,



3: Rura

#### Preface

- 1 Contents
- 2 Land Use
- 3 Rural
- 4 Natural Resource Lands
- 5 Environment
- 6 Shoreline
- 7 Housing
- 8 Transportation
- 9 Utilities
- 10 Capital Facilities
- 11 Economic

  Development
- 12 Climate and Resiliency
- 13 Implementation

Appendices

65

presence of critical areas, proximity to designated natural resource lands, and adequate capacity to maintain existing rural levels of service.

policy 3C-1.6 Areas designated Rural Village Residential represent historical communities throughout the County with future development limited to infill within designated boundaries.

### Residential densities for land designated as Rural Village Residential are:

- (a) 1 residential dwelling unit per acre, with public water and an approved onsite septic system;
- (b) Up to 4 dwelling per acres for housing types which may be more affordable including accessory dwelling units, duplexes, triplexes, fourplexes, manufactured homes, and tiny homes, when the following criteria are met:
  - (i) Public water is provided and an on-site septic system is approved.
  - (ii) Confirmation is provided from all existing providers of public facilities and public services of sufficient capacity to serve the development.
- (c) 1 dwelling unit per 2.5 acres, with private water and an approved on-site septic system.

policy 3C-1.7

policy 3C-1.8 The Board of County Commissioners will work with the Department to prioritize community planning efforts for Rural Villages and other areas of more detailed rural planning, as further discussed in the Plan Implementation and Monitoring Flement.

### **Rural Commercial and Industrial Designations**

Goal 3C-2 Support the rural economy by fostering opportunities for rural-based employment, home businesses, natural resource-related industries, and economic diversification in tourism and recreation, of an appropriate size and scale to maintain rural character.



3: Rural

#### Preface

- 1 Contents
- 2 Land Use
- 3 Rural
- 4 Natural Resource Lands
- 5 Environment
- 6 Shoreline
- 7 Housing
- 8 Transportation
- 9 Utilities
- 10 Capital Facilities
- 11 Economic

  Development
- 12 Climate and Resiliency
- 13 Implementation

Appendices

66

Policy 3C-2.1 New rural commercial and industrial uses should be located principally within designated commercial areas to avoid the proliferation of commercial businesses throughout the rural area. However, certain limited commercial uses, resource-related uses, home based businesses and other non-residential uses may be permitted if carefully reviewed, conditioned and found to be compatible with rural areas. To encourage efficient use of the land, the broadest range of commercial and industrial uses should be allowed in areas already accommodating such use and development, with greater limitations placed upon such uses within areas devoted predominantly to residential use (i.e., Rural Intermediate, Rural Village Residential and Rural Reserve areas). Comprehensive Plan and Zoning designations devoted principally to commercial and industrial uses in the unincorporated portions of the county are:

- (a) Rural Village Commercial
- (b) Rural Center
- (c) Rural Freeway Service
- (d) Small-Scale Recreation and Tourism
- (e) Natural Resource Industrial
- (f) Rural Marine Industrial
- (g) Major Industrial Developments
- (h) Master Planned Resorts
- (i) Small-Scale Business
- (j) Rural Business
- policy 3C-2.2 Comprehensive Plan Amendment applications to any of the rural commercial or industrial designations must meet the following criteria in order to be found consistent with the Comprehensive Plan. The proposed designation and use must:
  - (a) be consistent with the existing rural character of the area;



3: Rural

Goals and Policies
 Goals and Policies
 Goals
 G

#### Preface

- 1 Contents
- 2 Land Use
- 3 Rural
- 4 Natural Resource Lands
- 5 Environment
- 6 Shoreline
- 7 Housing
- 8 Transportation
- 9 Utilities
- 10 Capital Facilities
- 11 Economic

  Development
- 12 Climate and Resiliency
- 13 Implementation

Appendices

67

- (b) not create conflicts with surrounding agricultural, forest, and mineral resource lands and practices; and
- (c) provide for the protection of critical areas, frequently flooded areas, and surface water and ground water resources, including sole source aquifers.
- policy 3C-2.3 An applicant for any of the rural commercial or industrial designations available under this plan must submit, at the time of application, a development proposal that is consistent with the appropriate designation criteria.
- policy 3C-2.4 Public services and public facilities necessary for rural commercial and industrial uses shall be rural in nature, limited to those necessary to serve the use, and provided in a manner that does not permit low-density sprawl. Uses may utilize urban services that previously have been made available to the site.

The following policies describe the various rural commercial and industrial designations, and provide guidance on the types and scale of permitted uses within them.

### Rural Village Commercial (RVC)

- policy 3C-2.5 The Rural Village Commercial District provides for a range of commercial uses and services to meet the everyday needs of rural residents and natural resource industries, and to provide goods, services, and lodging for travelers and tourists to the rural area.
- policy 3C-2.6 Generally, there should be only one contiguous area designated Rural Village
  Commercial in each Rural Village. New uses should be clustered around the
  existing Rural Village Commercial district, unless the particular nature of the new
  use justifies an alternative location within the Rural Village.
- policy 3C-2.7 Typical uses in the Rural Village Commercial district include small retail and service businesses that primarily serve the needs of the surrounding population or support natural resource businesses and industries, art and performance galleries and studios, overnight lodging and related services for visitors to the rural area, and minor public uses.
- policy 3C-2.8 Maximum size limits for uses within the Rural Village Commercial district are intended to retain the rural character of the Rural Villages and are based on the size of existing commercial uses within the Rural Villages. A community plan may



3: Rura

#### Preface

- 1 Contents
- 2 Land Use
- 3 Rural
- 4 Natural Resource Lands
- 5 Environment
- 6 Shoreline
- 7 Housing
- 8 Transportation
- 9 Utilities
- 10 Capital Facilities
- 11 Economic

  Development
- 12 Climate and Resiliency
- 13 Implementation

Appendices

68

modify the dimensional standards for a particular Rural Village Commercial district, provided that the newly developed standards are consistent with existing commercial uses within that Rural Village.

policy 3C-2.9 Land within a Rural Village may be redesignated to one of the other rural commercial or industrial designations, based on the appropriate land use designation criteria, and subject to a Rural Village community plan if one has been adopted.

### Rural Center (RC)

- policy 3C-2.10 Rural Centers are small-scale commercial clusters at selected locations in the rural portion of the County. They are smaller in size and intensity than Rural Villages and generally serve the population residing within a 2 ½ mile radius.
- policy 3C-2.11 Typical uses in Rural Centers are small retail and service businesses that primarily serve the needs of the surrounding rural population and visitors to the rural area. Examples include: retail food, drug, feed, nursery, and hardware stores, specialty shops, restaurants, bed and breakfasts, service stations, and personal care services.
- policy 3C-2.12 Rural Centers may not include new residential uses other than business-owner or operator residences and loft living quarters over store fronts, unless such residential uses are specifically authorized through a community plan.
- policy 3C-2.13 Rural Centers are designated at specific, limited sites in the following areas: Allen, Birdsview, Day Creek, Dewey Beach, East Edison, and Guemes Island.
- policy 3C-2.14 Rural Centers of sufficient number and size will be designated to meet existing and projected rural commercial needs for retail and service businesses serving the surrounding rural population and visitors.
- policy 3C-2.15 Substantial infill, development, and redevelopment shall occur within existing Rural Centers and Rural Village Commercial districts before any new Rural Centers may be designated.
- policy 3C-2.16 Before additional acreage may be added to an existing Rural Center, the County shall conduct an analysis of the logical outer boundaries of that Rural Center, in accordance with RCW 36.70A.070(5)(d)(iv).



3: Rural

#### Preface

- 1 Contents
- 2 Land Use
- 3 Rural
- 4 Natural Resource Lands
- 5 Environment
- 6 Shoreline
- 7 Housing
- 8 Transportation
- 9 Utilities
- 10 Capital Facilities
- 11 Economic

  Development
- 12 Climate and Resiliency
- 13 Implementation

**Appendices** 

## 69

### **Rural Freeway Service (RFS)**

- Goal 3C-3 Serve local rural populations and the traveling public with appropriate commercial goods and services at certain Interstate 5 interchanges already characterized by more intensive rural development.
- policy 3C-3.1 Rural Freeway Service areas provide freeway-oriented goods and services at certain Interstate 5 interchanges in Skagit County that meet the GMA definition of "limited areas of more intensive rural development" in RCW 36.70A.070(5)(d)(i). The following portions of the Bow Hill, Conway, Alger, and Cook Road interchanges are designated RFS:
  - (a) Conway: the approximately 1.3 acre parcel in the southeast quadrant where there was commercial development as of July 1, 1990.
  - (b) Bow Hill: the approximately 2.4 acre parcel at the northwest quadrant, and approximately 10 acres in the southwest quadrant that has existing urban sewer service (pre-1990) and water service.
  - (c) Alger: four parcels totaling approximately 5 acres in the southeast quadrant that are served by, or are prepared to be served by, water, sewer and power, and are bounded by elements of the built or natural environment which create logical boundaries to any future commercial sprawl.
  - (d) Cook Road: approximately nine acres at the northeast quadrant, and approximately six acres at the southeast quadrant. Both areas are surrounded by logical boundaries consisting of the built or natural environment, have paid sewer commitments dating back to the late 1970s and are served by public sewer and public water.
- policy 3C-3.2 New development at these locations is subject to development regulations and design guidelines intended to maintain the rural character of the area, and to minimize impacts to rural residential areas, resource lands, critical areas, and other sensitive natural features of the environment. Such development shall not be expanded into designated natural resource lands or create conflicts with natural resource practices.



# Comprehensive Plan 2025-2045

3: Rural

Goals and Policies
 Goals and Policies
 Goals
 G

#### Preface

- 1 Contents
- 2 Land Use
- 3 Rural
- 4 Natural Resource Lands
- 5 Environment
- 6 Shoreline
- 7 Housing
- 8 Transportation
- 9 Utilities
- 10 Capital Facilities
- 11 Economic

  Development
- 12 Climate and Resiliency
- 13 Implementation

Appendices

## 70

### Small-Scale Recreation and Tourism (SRT)

- Goal 3C-4 Use the County's abundant recreational opportunities and scenic and natural amenities to diversify the economy of rural Skagit County by allowing small-scale recreational and tourist uses in an environmentally sensitive manner.
- policy 3C-4.1 The Small-Scale Recreation and Tourism designation is intended to provide opportunities for businesses that create recreational or tourist-oriented jobs for rural residents. Proponents may apply for a Comprehensive Plan/Zoning map amendment and rezone to the SRT designation and zone demonstrating that the proposed location or use:
  - (a) Relies on a particular rural location and setting;
  - (b) incorporates the scenic and natural features of the land; and
  - (c) would be inappropriate or infeasible in a Rural Village, Rural Center, or Urban Growth Area.
- policy 3C-4.2 Small-Scale Recreation and Tourism areas shall not be created from lands designated Ag-NRL or IF-NRL.
- policy 3C-4.3 Typical uses within small-scale recreational or tourist areas may include but are not limited to: cabins, cottages, campgrounds, recreational vehicle (RV) parks, and other forms of overnight lodging that are rural in scale; outdoor recreational equipment rental and/or guide services; outdoor recreational facilities; recreational, cultural, or religious retreats; and accessory uses such as restaurants and small retail shops. Owner or caretaker housing is also permitted. Other residential uses are not permitted.
- policy 3C-4.4 SRT areas and uses are limited in size and scale so as to be rural in nature and compatible with the surrounding rural area as follows:
  - (a) Up to 20 acres of developable land may be located within an SRT designation. Additional land used for passive recreation purposes only may be included provided it remains substantially undeveloped



3: Rural

Goals and Policies
 Goals and Policies
 Goals
 G

### Preface

- 1 Contents
- 2 Land Use
- 3 Rural
- 4 Natural Resource Lands
- 5 Environment
- 6 Shoreline
- 7 Housing
- 8 Transportation
- 9 Utilities
- 10 Capital Facilities
- 11 Economic

  Development
- 12 Climate and Resiliency
- 13 Implementation

Appendices

(b) The maximum number of units of overnight lodging permitted within a SRT area is 35. This limit does not apply to the number of camping sites or recreational vehicle hook-ups within a campground or resort.

policy 3C-4.5 Proposed amendments to the Comprehensive Plan for new SRT designations shall include site plans as further specific in the Legislative Actions section of the Unified Development Code.

### Natural Resource Industrial (NRI)

- Goal 3C-5 Facilitate the production of agricultural, forestry, and aquatic products by allowing related processing facilities, limited direct resource sales, and limited natural resource support services that support local natural resource activities.
- policy 3C-5.1 The NRI designation applies to agricultural, forestry, and aquatic industries and products. Mineral processing activities are generally guided by separate policies found in the Land Use and Resource elements of the Skagit County Comprehensive Plan.
- policy 3C-5.2 Permitted uses include natural resource processing facilities; wholesaling and storage of products associated with natural resources; limited direct resource sales; and limited natural resource support services.
- policy 3C-5.3 New Natural Resource Industrial designations may be located on lands currently in one of the other Rural designations. In certain circumstances designated Natural Resource Lands may be redesignated to NRI, subject to the following provisions and the specific policies for each natural resource land or industry contained below.
  - (a) The NRI designation may generally be located on land currently in a Natural Resource Land designation for uses directly involved in the extraction, sorting, and primary processing of natural resources.
  - (b) NRI uses that are not directly involved in the extraction, sorting, and primary processing of natural resources should generally locate on rural lands.. These activities include support services, and certain storage and processing uses



3: Rura

### Preface

- 1 Contents
- 2 Land Use
- 3 Rural
- 4 Natural Resource Lands
- 5 Environment
- 6 Shoreline
- 7 Housing
- 8 Transportation
- 9 Utilities
- 10 Capital Facilities
- 11 Economic

  Development
- 12 Climate and Resiliency
- 13 Implementation

**Appendices** 

that serve natural resource industries but are not directly involved in the onsite extraction or primary processing of natural resources.

- (c) Development of the proposed NRI site would have minimal adverse impacts on nearby primary natural resource activities.
- policy 3C-5.4 In considering NRI designation requests, priority consideration will be given to properties that have had prior industrial activity and site improvements, but that may now be vacant or under-utilized, rather than to entirely undeveloped sites.

### Policies Specific to Agriculture-NRL

policy 3C-5.5 Skagit County should designate an area (or areas) in which to concentrate agriculture-related industrial uses and agricultural support services in an "agricultural industrial park." This would allow for these services and their impacts to be concentrated, rather than dispersed throughout the rural area. Designation of an agricultural industrial park is the only instance where Ag-NRL land may be converted to a NRI designation, and only based on a finding that the agricultural sector is better served by having the land in NRI designation to permit an agricultural industrial park.

### Policies Specific to Forest-NRL

- policy 3C-5.6 Certain forestry-related industrial activities are permitted outright through the Industrial Forest-NRL, Secondary Forest-NRL, and Rural Resource-NRL zoning districts and do not require a Comprehensive Plan designation to NRI.
- policy 3C-5.7 Certain forestry-related industrial activities are not permitted, or are only permitted on a temporary basis, in the Industrial Forest-NRL, Secondary Forest-NRL, and Rural Resource-NRL zoning districts. The NRI designation is an appropriate place for these uses to occur on a permanent basis.

### **Policies Specific to Aquatic Industries**

- policy 3C-5.8 Aquatic and marine uses permitted through the NRI designation shall only be located on non-NRL designated lands.
- policy 3C-5.9 Additionally, the proposed site should be close to:
  - (a) the natural resource or natural resource activities it intends to serve;



3. Rura

⇔ Goals and Policies ⇔

### Preface

- 1 Contents
- 2 Land Use
- 3 Rural
- 4 Natural Resource Lands
- 5 Environment
- 6 Shoreline
- 7 Housing
- 8 Transportation
- 9 Utilities
- 10 Capital Facilities
- 11 Economic

  Development
- 12 Climate and Resiliency
- 13 Implementation

**Appendices** 

- (b) major transportation facilities associated with the proposed use (highway, rail, water, or air); and
- (c) non-urban or existing urban services necessary for the proposed resourcerelated industrial use.

### **Rural Marine Industrial**

- Goal 3C-6 Provide a land use designation that recognizes existing industrial facilities that are directly linked to an existing rural marine location and that serve the county's rural marine industrial needs; permits expansion of existing rural marine industrial activities that are water or shoreline dependent; and provides for limited changes of use.
- policy 3C-6.1 The Rural Marine Industrial (RMI) designation is intended to recognize existing rural marine industrial facilities and to permit expansion of existing rural marine industrial activities that are water or shoreline dependent, and to provide for limited changes of use. The term "rural marine industrial facilities" includes harbors, marinas, docks, moorages, and other existing or permitted facilities that support and enable marine industry and commerce.
- policy 3C-6.2 Areas or facilities are designated RMI based on their history of marine industrial use, or regulatory approval and related site improvements for marine industrial use, prior to July 1, 1990. The RMI-designated properties were reviewed under, and found to comply with, the GMA criteria for limited industrial areas of more intensive rural development, as outlined in policy 3B-1.2. The existing areas or facilities identified as Rural Marine Industrial areas on the Comprehensive Plan/Zoning Map, are:
  - (a) Twin Bridge Marine Park, on the east side of the Swinomish Channel north of State Route 20 and Josh Green Lane.
  - (b) The former "Western Lime" property on the Swinomish Channel directly north of the Twin Bridge Marine Park.
  - (c) Property on Turner's Bay at the north end of Similk Bay, which has served historically as a marine terminal for logs and other natural resource materials, as a log storage site, and for other marine-industrial uses.



## Comprehensive Plan 2025-2045

3: Rura

Goals and Policies
 Goals and Policies
 Goals
 G

### Preface

- 1 Contents
- 2 Land Use
- 3 Rural
- 4 Natural Resource Lands
- 5 Environment
- 6 Shoreline
- 7 Housing
- 8 Transportation
- 9 Utilities
- 10 Capital Facilities
- 11 Economic

  Development
- 12 Climate and Resiliency
- 13 Implementation

Appendices

2025-2045

(d) Rozema Boat Works, located in the Bay View Rural Village, on the eastern shore of Padilla Bay.

policy 3C-6.3 Permitted uses within the Rural Marine Industrial designation are those that are "water and shoreline dependent or related," and are rural in nature, as consistent with the County's Shoreline Master Program.

## **Major Industrial Developments**

- Goal 3C-7 Ensure adequate site opportunities for major industrial developments that have land needs that cannot be met in Urban Growth Areas.
- policy 3C-7.1 A "major industrial development" is a master planned site for a business that requires a parcel of land larger than is available in the urban growth area or is a natural resource-based use requiring a location near agricultural land, forest land, or mineral resource land upon which it is dependent. The siting of major industrial developments outside of an urban growth area shall comply with the framework agreement between the County and the Cities and the criteria contained in RCW 36.70A.365 and CPP 2.6. The major industrial development designation requires the development of additional Comprehensive Plan policies and development regulations pursuant to those criteria, before any properties may be so designated.

## Master Planned Resorts (MPR)

- Goal 3C-8 Provide for the siting of Master Planned Resorts, consistent with the requirements of the Growth Management Act, in locations that are appropriate from both an economic and environmental perspective.
- policy 3C-8.1 Master planned resorts are self-contained and fully integrated planned unit developments, in settings of significant natural amenities, providing short-term visitor accommodations including a range of indoor or outdoor recreational facilities and visitor services.
- policy 3C-8.2 Master planned resorts are larger in scale, and involve greater potential impacts on the surrounding area, than uses permitted under the Small-Scale Recreation and Tourism designation. Master planned resorts may constitute urban growth



3: Rura

### Preface

- 1 Contents
- 2 Land Use
- 3 Rural
- 4 Natural Resource Lands
- 5 Environment
- 6 Shoreline
- 7 Housing
- 8 Transportation
- 9 Utilities
- 10 Capital Facilities
- 11 Economic

  Development
- 12 Climate and Resiliency
- 13 Implementation

**Appendices** 

75

outside of urban growth areas as limited by RCW 36.70A.360 and RCW 36.70A.362.

policy 3C-8.3 Designation of Master Planned Resorts requires amending the Comprehensive Plan and Zoning Maps, prior to, or concurrent with an application for master plan review. The comprehensive plan amendment process should evaluate all the probable significant adverse environmental impacts from the entire proposal, even if the proposal is to be developed in phases, and these impacts shall be considered in determining whether any particular location is suitable for a Master Planned Resort. Review and approvals will be conducted using the following criteria:

- (a) Development Agreements, as authorized by RCW 36.70B.170, may be used to implement these policies.
- (b) The development and its impacts should be buffered and mitigated from the adjacent rural areas. Master Planned Resorts should be of sufficient size to mitigate the potential impacts from the development on site. Where located in a rural area, the Master Planned Resort should also be of sufficient size to screen the development and its impacts from the adjacent rural areas.
- (c) MPRs are not allowed on designated Ag-NRL lands. Location on other Natural Resource Lands requires a County finding that the proposed site is better suited and has more long-term importance for the Master Planned Resort than for the commercial harvesting of timber or production of natural resource products, and will not adversely affect adjacent Natural Resource Land activities.
- (d) The Master Planned Resort must be developed consistent with the County's development regulations established for critical areas and consistent with lawfully established vested rights, and approved development permits.
- (e) The Master Planned Resort shall consist of predominantly short term visitor accommodations, with associated indoor and outdoor recreational facilities, conference facilities and commercial and professional activities that support and are integrated with the resort. In addition, permanent residential uses, including caretakers' or employees' residences and vacation home properties may be included, provided they must be integrated into the resort and



3: Rura

Goals and Policies
 Goals and Policies
 Goals
 G

#### Preface

- 1 Contents
- 2 Land Use
- 3 Rural
- 4 Natural Resource Lands
- 5 Environment
- 6 Shoreline
- 7 Housing
- 8 Transportation
- 9 Utilities
- 10 Capital Facilities
- 11 Economic

  Development
- 12 Climate and Resiliency
- 13 Implementation

Appendices

consistent with the on-site recreational nature of the resort. Some goods and services for the surrounding permanent residential population may also be included.

- (f) Where supported by historic use of the property and where such historic uses are intended to be integrated into the overall Master Planned Resort concept, commercial or industrial uses not typically associated with resort or recreational activities may be included, such as on-going natural resource industrial activities.
- (g) Master Planned Resorts may be developed using clustering design, setbacks, and lot sizes that vary from those provided in the Rural or Natural Resource Land designations. MPR commercial facilities necessary to serve the resort may be larger than those otherwise permitted in rural commercial areas, but nevertheless limited to primarily serving the needs of the resort.
- (h) Capital facilities and services, including wastewater, water, storm water, security, fire suppression, and emergency medical provided on-site shall be limited to meeting the needs of the resort and may be provided by outside service providers, provided that the resort pays all costs associated with service extension capacity increases, or new services that are directly attributable to the resort, and provided that the nature of the facilities and services provided are adequate to meet the increased needs of the resort.
- (i) Resort traffic mitigation should not require the construction of additional traffic lanes on State routes except in the immediate vicinity of or within the boundaries of the Master Planned Resort where necessary to accommodate increased traffic and turning movements generated at the site.
- (j) The Master Planned Resort shall contain sufficient portions of the site in undeveloped open space for buffering and recreational amenities to help preserve the natural and rural character of the area.
- (k) Master Planned Resorts may be sited within or adjacent to existing Urban Growth Areas or within or adjacent to an existing area of more intense rural development, such as an existing Rural Village or an existing Rural Intermediate designation.



# Comprehensive Plan 2025-2045

3: Rura

Goals and Policies
 Goals and Policies
 Goals
 G

### Preface

- 1 Contents
- 2 Land Use
- 3 Rural
- 4 Natural Resource Lands
- 5 Environment
- 6 Shoreline
- 7 Housing
- 8 Transportation
- 9 Utilities
- 10 Capital Facilities
- 11 Economic

  Development
- 12 Climate and Resiliency
- 13 Implementation

Appendices

## 77

## Small-Scale Business (SSB)

- Goal 3C-9 Recognize the land use needs of existing and new small-scale businesses that are beyond the size and scale of home-based businesses.
- policy 3C-9.1 The Small-Scale Business (SSB) designation is intended to provide for commercial or industrial uses involving the provision of services or the fabrication or production of goods, primarily for clients and markets outside of the rural area. The SSB designation may be applied to existing or new businesses, whereas the Rural Business designation applies only to businesses that were established as of June 1, 1997.
- policy 3C-9.2 Typical uses within the SSB zone include the small-scale production or manufacture of goods; the production, repair and servicing of specialized tools and equipment; and the provision of services, including professional, management, consulting, construction, and repair services. The business may have customers visit the site, but retail sales are limited to products primarily produced on site.

The scale of activities within a SSB is typically greater than can be accommodated through a Home Based Business. Nothing in these policies is intended to create a presumption that the property on which a Home Based Business is located should be re-designated to SSB if that business outgrows its home-based status. There is no automatic progression from Home Based Business to Small-Scale Business.

- policy 3C-9.3 Caretaker residences may be located on site in a SSB.
- policy 3C-9.4 A Small-Scale Business may have up to 20 full-time equivalent (FTE) employees, meaning an employee that visits the business site more than two times per week, including visits solely for purposes of vehicle transfer.
- policy 3C-9.5 The SSB designation is consistent with the Growth Management Act's allowance for the "intensification of development on lots containing isolated nonresidential uses or new development of isolated cottage industries and isolated small-scale businesses that are not principally designed to serve the existing and projected rural population and non-residential uses, but do provide job opportunities for rural residents." (RCW 36.70A.070(5)(d)(iii))



## Comprehensive Plan 2025-2045

#### Preface

- 1 Contents
- 2 Land Use
- 3 Rural
- 4 Natural Resource Lands
- 5 Environment
- 6 Shoreline
- 7 Housing
- 8 Transportation
- 9 Utilities
- 10 Capital Facilities
- 11 Economic Development
- 12 Climate and Resiliency
- 13 Implementation

**Appendices** 

policy 3C-9.6 Rural policy 3C-2.1 regarding priority consideration to siting of new uses in areas of existing development, shall be applied when considering new Small Scale Business designations. A home-based business shall not be considered as an already developed site for the purposes of this policy. policy 3C-9.7 A Small-Scale Business designation should not be located on designated natural resource lands, nor create the potential for conflicts with the use of agricultural, forest, and mineral resource lands of long-term commercial significance. **Home-Based Businesses** Goal 3C-10 Provide opportunities for rural entrepreneurs to establish work places within their homes that are compatible with surrounding uses. Home-Based Businesses (HBBs) are intended to provide increased rural economic policy 3C-10.1 opportunities by providing the ability to supplement a family income, start a business, or establish a work place at home. The three classes of HBB are progressively larger in size or impact on neighboring land uses. All HBBs are located inside single family homes or a permitted accessory policy 3C-10.2 outbuilding and remain clearly incidental and secondary to the primary residential use. HBB activities may consist only of business activities that are compatible with the primary use of a property as residential or resource based. The activities must support and may not diminish rural character.

policy 3C-10.3 Home-Based Business 1 (HBB1) consists of a business that is carried out exclusively by household residents and does not involve client or customer visits.

policy 3C-10.4 Home-Based Business 2 (HBB2) consists of a business that is carried out exclusively by household residents. Clients or customers may visit the site.

Home-Based Business 3 (HBB3) consists of a business that is carried out by policy 3C-10.5 household residents but may also employ a small number of employees. Clients or customers may visit the site.

For any type of HBB, there may be no indications of a commercial or industrial policy 3C-10.6 enterprise visible off-premises, and auto and truck traffic, noise, and pollutant



3: Rural

⇔ Goals and Policies ⇔

### Preface

- 1 Contents
- 2 Land Use
- 3 Rural
- 4 Natural Resource Lands
- 5 Environment
- 6 Shoreline
- 7 Housing
- 8 Transportation
- 9 Utilities
- 10 Capital Facilities
- 11 Economic

  Development
- 12 Climate and Resiliency
- 13 Implementation

Appendices

79

emissions shall not exceed that normally associated with a residential property. No outside storage is allowed.

policy 3C-10.7

Within resource lands of long-term commercial significance, care must be paid to protection of the primary resource activity and code requirements may limit the use in a manner to avoid conversion of resource lands and promote the primary resource-based uses. On lands of long-term commercial significance (Ag-NRL, IF-NRL, SF-NRL and RRc-NRL), HBB2 and HBB3 may be conditionally permitted only if no conversion of resource land is required to accommodate the business activity; except that HBB3 is not allowed in Ag-NRL under any conditions. Limitations on new structures may also be conditions.

## **Rural Business (RB)**

Goal 3C-11

The Rural Business designation is intended to accommodate significant commercial and industrial uses that existed as of July1, 1997 but do not qualify for other rural commercial and industrial Comprehensive Plan designations.

## Generally

policy 3C-11.1

Commercial and industrial uses not designation Rural Business or other rural commercial/industrial designation – for instance those operating under a special use permit – may apply for designation as Rural Business through the annual Comprehensive Plan amendment process.

policy 3C-11.2

The designation shall be evaluated based on whether the use is similar in nature and location to other uses designated Rural Business; and whether the granting of the designation would be compatible with the rural character of the area, would conflict with the conduct of natural resource activities of long-term commercial significance; and would be consistent with any adopted Community Plan for the area.

### **Expansion of Use**

policy 3C-11.3

All uses designated RB may expand by up to 50 percent of the existing building footprint and/or up to 50 percent of the existing outdoor working area, provided that the total expansion does not exceed a total of 1,500 square feet of gross



3: Rura

Goals and Policies
 Goals and Policies
 Goals
 G

### Preface

- 1 Contents
- 2 Land Use
- 3 Rural
- 4 Natural Resource Lands
- 5 Environment
- 6 Shoreline
- 7 Housing
- 8 Transportation
- 9 Utilities
- 10 Capital Facilities
- 11 Economic

  Development
- 12 Climate and Resiliency
- 13 Implementation

Appendices

floor area. The expansion must occur on the same lot upon which the existing use is located. The total square footage of allowable expansion is determined on a onetime basis, based on the area of use as of June 1, 1997.

policy 3C-11.4 Uses that were established as of July 1, 1990 may expand beyond the 1,500 sq. ft. limitation with an approved Hearing Examiner Special Use Permit, subject to criteria contained in the Unified Development Code.

policy 3C-11.5 Uses that support natural resource industries should not be subject to the expansion limitations.

### Change of Use

policy 3C-11.6 Properties with a Rural Business designation may change uses provided that the new use is rural in nature and does not result in a substantial change to rural character or create substantially greater impacts on surrounding properties, critical areas, natural resource lands, and other factors as further identified in the development regulations. A change to a new use does not create a new expansion opportunity.

- (a) Changes from one use to an identical or "substantially similar" use are subject to Administrative review only. The Administrative Official will determine if the new use is an identical or substantially similar use based on a definition contained in the development regulations.
- (b) A Hearing Examiner special use permit is required to change from one use to another use that is determined not to be identical or substantially similar to the prior use. The Hearing Examiner shall grant a special use permit for change of use only if is determined that the change of use would not result in significantly adverse impacts or be inconsistent with an adopted community plan.





2025-2045

4: Natural Resource Lands

### Preface

- 1 Contents
- 2 Land Use
- 3 Rural
- 4 Natural Resource
- 5 Environment
- 6 Shoreline
- 7 Housing
- 8 Transportation
- 9 Utilities
- 10 Capital Facilities
- 11 Economic

  Development
- 12 Climate and Resiliency
- 13 Implementation

Appendices

81

## 4 Natural Resource Lands

Introduction	82
Natural Resource Land Designations	83
Agricultural Natural Resource Lands	83
Industrial and Secondary Forest Resource Lands	84
Rural Resource Lands	86
Mineral Resource Overlay	86
Natural Resource Land Support Mechanisms	87
Right to Manage Natural Resource Lands	8
Natural Resource Lands Information Clearinghouse	88
Soils Used in Designating Agricultural and Forest Resource Lands	88
Agricultural Lands Soils	89
Goals and Policies	92
Chapter Organization	92
Agricultural Resource Lands	94
Forest Resource Lands	100
Rural Resource Lands	110
Mineral Resource Overlay (MRO)	113
Right to Manage Natural Resource Lands	124
Natural Resource Lands Information Clearinghouse	126

## Introduction

Natural Resource Lands are the cornerstone of Skagit County's economy, community, and history. As such, their protection and enhancement is of paramount importance to Skagit County and its citizens. The Natural Resource Lands Element establishes the purpose and intent of land use policies for agricultural, forest and mineral natural resource lands. These policies guide long-range planning, programs and regulations to conserve natural resource lands. In cases where some residential use is allowed on natural resource lands, development will occur in a manner



- 4: Natural Resource Lands
- ♥ Natural Resource Land Designations

### Preface

- 1 Contents
- 2 Land Use
- 3 Rural
- 4 Natural Resource Lands
- 5 Environment
- 6 Shoreline
- 7 Housing
- 8 Transportation
- 9 Utilities
- 10 Capital Facilities
- 11 Economic

  Development
- 12 Climate and Resiliency
- 13 Implementation

**Appendices** 

82

that minimizes both the amount of land converted to non-resource uses, and the associated impacts to long-term management of the natural resources.

The goals and policies set forth in the Natural Resource Lands Element represent a commitment to a viable natural resource economy in Skagit County, including natural resource lands industries and healthy natural resource systems. This section supports the goals and policies in the Natural Resource Lands Element by summarizing current conditions and describing the desired management of natural resource lands that the County will be addressing throughout the 20-year planning period.

The Element supports long-term commercial uses on natural resource lands and allows for support services and businesses that are compatible with these uses. Other uses such as residential and recreational uses on Natural Resource Lands, if allowed, are to be compatible with the long-term commercial resource use of these lands.

## Natural Resource Land Designations

The natural resource lands designation indicates areas where Skagit County land-use plans, regulations, and incentives are intended to promote long-term, commercially significant resource use. These natural resources provide valuable products and raw materials that support jobs, create tax revenues, and are an important component in regional and local economies and markets. Farmlands and forests also provide aesthetic, recreational, and environmental benefits to the public, while contributing to a diverse community lifestyle and character. The land use zoning designations for natural resource lands are:

- Agricultural Natural Resource Lands (Ag-NRL)
- Industrial Forest Natural Resource Lands (IF-NRL)
- Secondary Forest Natural Resource Lands (SF-NRL)
- Rural Resource Natural Resource Lands (RRc-NRL)
- Mineral Resource Overlay (MRO)

## Agricultural Natural Resource Lands

Agricultural Resource Lands are those lands with soils, climate, topography, parcel size, and location characteristics that have long-term commercial significance for farming. Skagit County designates agricultural lands primarily based on the presence of prime agricultural soils. These



4: Natural Resource Lands

### Preface

- 1 Contents
- 2 Land Use
- 3 Rural
- 4 Natural Resource Lands
- 5 Environment
- 6 Shoreline
- 7 Housing
- 8 Transportation
- 9 Utilities
- 10 Capital Facilities
- 11 Economic

  Development
- 12 Climate and Resiliency
- 13 Implementation

**Appendices** 

83

lands are concentrated in the fertile floodplain of the Skagit River as it flows into the Puget Sound. There are also agricultural lands designated along the upper Skagit Valley in areas of rich alluvial soils. Based on the designation criteria presented in Element 4, Natural Resource Lands, Skagit County has designated an estimated 88,506acres of land as Agricultural lands, although significantly fewer acres are in full agricultural production in any given year. Designating valuable agricultural soils protects the resource for future use, regardless of current farming conditions. Designating also ensures a cohesive and distinct agricultural area within Skagit County, and limits the extent to which non-agricultural uses can conflict and interfere with farming.

Primary crops and agricultural products in Skagit County include apples, berries, floriculture and sod, potatoes, peas and other vegetables, vegetable seeds, dairy, and ornamental nursery stock. Skagit County's annual Tulip Festival brings in over \$60 million in economic activity, adding to the over \$300 million in gross farm income annually — making agriculture a major contributor to the health of both the regional and Skagit County economies.

Despite the current strength of the agricultural industry in Skagit County, there are some significant challenges facing agriculture, primarily in maintaining the land base and ensuring long-term viability. Pressures to convert agricultural lands to residential, wildlife habitat, and other uses, conflicts with neighboring non-resource uses, regulatory limitations on farming, and fluctuating economic conditions all add to the industry's challenges.

The Natural Resource Lands Element promotes preservation of the agricultural land base, reduction of land use conflicts, and support for a diverse and economically strong agricultural industry. Conservation strategies are critical for preserving and strengthening the agricultural land base. These include a strong Purchase of Development Rights (PDR) program, and the development of a GIS database for natural resource lands. Right-to-Manage Natural Resource Lands goals, policies and ordinances promote a clear mandate for agricultural production as a priority on agricultural lands. The strength of the agricultural industry is promoted in the Natural Resource Lands Element by integrating support and information services in a Natural Resource Lands Clearinghouse, promoting the agricultural industry and supporting services and businesses that sponsor the development and diversification of agricultural products.

## Industrial and Secondary Forest Resource Lands

Forest Resource Lands are those lands with soils, parcel size, and location characteristics that have long-term commercial significance for forestry. Based on the designation criteria presented in Element 4, Natural Resource Lands, Skagit County has designated an estimated 321,410 acres of land as Industrial Forest Natural Resource Land (IF-NRL) and 37,700 acres as Secondary Forest



4: Natural Resource Lands

Natural ResourceLand Designations

### Preface

- 1 Contents
- 2 Land Use
- 3 Rural
- 4 Natural Resource Lands
- 5 Environment
- 6 Shoreline
- 7 Housing
- 8 Transportation
- 9 Utilities
- 10 Capital Facilities
- 11 Economic

  Development
- 12 Climate and Resiliency
- 13 Implementation

Appendices

84

Natural Resource Land (SF-NRL). Industrial Forest lands form the bulk and core of the commercially significant forest resource, with a surrounding Secondary Forest designation which provides a transitional density between that of Rural areas and Industrial Forest. Secondary Forest also offers the potential for smaller-scale commercial timber operations, supporting natural resource industries, and limited residential uses. These lands are concentrated in the slopes and foothills of the Cascade Mountains in the eastern and northern portions of the county.

Primary forest products in Skagit County include: raw logs, primarily for the domestic market, with some exports; lumber, both green and kiln dried; wood chips; and hog fuel (a mix of bark, sawdust, and planer shavings). Production of the later is expected to increase due to the increased development of cogeneration plants as energy sources for industry. Value-added products and industries include local cabinet making shops, engineered wood products, such as beams, and small fine wood product shops producing anything from custom wood furniture to musical instruments.

Aside from wood products, forestry is a significant contributor to the economy, environment and lifestyle in Skagit County. Support industries include logging, trucking, and equipment sales & service, small trucks, fuel, supplies and repair services. Spin-off services, such as retail grocery, clothing, restaurants, and other services also rely heavily on a healthy natural resource lands industry. An often overlooked benefit of good forest management is the industry's contribution to and protection of clean air, water, fish & wildlife habitat, and recreational activities.

Currently, there are significant challenges facing the industry, primarily in maintaining the land base and promoting a viable, long-term forest industry. The industry, and the County have seen a decline in the strength and role of forestry in the Skagit County economy over the past 20 years — much of this due to declining harvests on Federal and State lands. Other challenges result from pressures to convert forest lands to other uses; regulatory requirements, economics and market factors. At the same time, forestry is estimated to generate approximately 1,500 jobs in Skagit County and forest excise tax distributions to Skagit County (based on the value of harvested timber) more than doubled from \$749,609 in 2010 to \$1,601,896 in 2015.

The Natural Resource Lands Element promotes preservation of the forest land base, reduction of land use conflicts, and support for a diverse and economically strong forest industry.

Conservation strategies are critical for preserving and strengthening the forest land base and include incentives to conserve, and disincentives to convert, forest land to other uses. Right-to-Manage Natural Resource Lands goals, policies and ordinances promote a clear mandate for forest management as a priority on forest lands. Strength of the forest industry is promoted in the Natural Resource Lands Element by integrating support and information services in a Natural



4: Natural Resource Lands

### Preface

- 1 Contents
- 2 Land Use
- 3 Rural
- 4 Natural Resource Lands
- 5 Environment
- 6 Shoreline
- 7 Housing
- 8 Transportation
- 9 Utilities
- 10 Capital Facilities
- 11 Economic

  Development
- 12 Climate and Resiliency
- 13 Implementation

**Appendices** 

85

Resource Lands Clearinghouse to promote the diversification of forest products and encourage development of value-added products.

## Rural Resource Lands

Rural Resource lands are, generally, areas that have the combined land and land-use characteristics of long-term agricultural, forest or mineral lands, and have the potential for multiple use or smaller scale resource management. Because of this mixture, the goals, objectives and policies applicable to both Agricultural and Forest Resource lands are applicable to the Rural Resource lands. Rural Resource lands generally are not managed for industrial-scale farming or forestry but nevertheless contribute to the natural resource land base. Where the Mineral Resource Overlay designation is also applied, industrial-scale mining can occur, however. Based on the designation criteria presented in Element 4, Natural Resource Lands, Skagit County has designated an estimated 26,522acres of land as Rural Resource Natural Resource Land (RRc-NRL).

The challenges facing owners of Rural Resource land generally relate to the economic viability of managing small parcels of resource lands, and pressures to develop other uses, such as residential. This is particularly true where Rural Resource lands are located between larger natural resource land parcels and Rural designated areas.

The Natural Resource Lands Element promotes flexibility of uses on Rural Resource lands, while providing for incentives and support for small agricultural, forest and mining uses. Rural Resource lands allow for a range of uses that are complementary to natural resource land preservation. The Natural Resource Clearinghouse will provide further direction and guidance for owners of Rural Resource lands.

## Mineral Resource Overlay

The Mineral Resource Overlay is an overlay to Forest and Rural Resource lands, where geologic deposits and land use characteristics have long-term commercial significance for mineral extraction. Based on the designation criteria presented in Element 4, Natural Resource Lands, Skagit County has designated an estimated 61,682 acres of Mineral Resource Overlay. The predominant resources mapped in the Mineral Resource Overlay are sand and gravel construction materials. These resources are typically associated with alluvial and glacial deposits. Quarry rock and valuable minerals such as olivine-rich dunite and limestone have also been designated.



4: Natural Resource Lands

Natural Resource Land Support Mechanisms

### Preface

- 1 Contents
- 2 Land Use
- 3 Rural
- 4 Natural Resource Lands
- 5 Environment
- 6 Shoreline
- 7 Housing
- 8 Transportation
- 9 Utilities
- 10 Capital Facilities
- 11 Economic

  Development
- 12 Climate and Resiliency
- 13 Implementation

**Appendices** 

86

The challenges facing the mineral resource industry primarily relate to conflicting use concerns with neighboring residential uses. With increasing demands for construction materials in developing urban areas, especially in the Puget Sound region, it becomes increasingly important to identify and preserve access to the mineral resources of Skagit County. However, access to much of the county's minable resources has already been precluded by residential development. Skagit County's approach to designating mineral lands is to protect what is remaining, now and for the future. Doing so requires that mineral lands of long-term commercial significance be designated in areas where the impacts from mining, when it occurs, can be reduced to the greatest extent possible.

During the 2005-2007 update of the Mineral Resource Overlay, Skagit County conducted an indepth review of geologic formations and potential mineral resource deposits. This mapping update confirmed many known mineral resources and identified new mineral resources. A very few currently conforming mining operations did not meet the criteria for mineral resource land overlay designation as applied during this mapping review. Due to the economic conditions of these operations and their beneficial access to markets, Skagit County will consider these existing operations as conforming uses within the provisions of the Mineral Resource Overlay.

It is important to ensure that mining policies and regulations, in addition to protecting the resource and its related activities, also protect public health, safety and the environment. These policies and their implementing regulations work in concert with other federal and State laws to ensure that mining operators and surrounding land owners remain good neighbors.

The Natural Resource Lands Element also establishes Right-to-Manage Natural Resource Lands goals and policies to promote a clear mandate for mineral extraction activities as a priority on lands designated as Mineral Resource Overlay. The vitality of the mineral industry is also promoted in the Natural Resource Lands Element by integrating support and information services in a Natural Resource Lands Clearinghouse and allowing support services and businesses to encourage development of 'value-added' products.

## Natural Resource Land Support Mechanisms

## Right to Manage Natural Resource Lands

Where non-natural resource land uses (primarily residential uses) extend into natural resource areas or exist side-by-side, natural resource management operations are frequently subject to nuisance complaints. When complaints relate to the undesired effects of properly regulated and



4: Natural Resource Lands

Soils Used in
Designating
Agricultural and
Forest Resource
Lands

#### Preface

- 1 Contents
- 2 Land Use
- 3 Rural
- 4 Natural Resource Lands
- 5 Environment
- 6 Shoreline
- 7 Housing
- 8 Transportation
- 9 Utilities
- 10 Capital Facilities
- 11 Economic

  Development
- 12 Climate and Resiliency
- 13 Implementation

**Appendices** 

conducted natural resource lands activities, natural resource land managers are required to set aside time and financial resources in order to respond.

Right-to-Manage Natural Resource Lands policies are intended to promote a good neighbor policy between natural resource lands and non-natural resource land property owners by advising purchasers and users of property adjacent to or near natural resource land management operations of the inherent potential difficulties associated with such purchase or residence. It is essential that neighbors and residents of natural resource lands better understand and be prepared to accept attendant conditions and the natural result of living in or near natural resource lands and rural areas. The Right to Manage Natural Resource Land goals and policies together with supporting regulations establish mandatory disclosures for purchasers and users and provides authority to the Skagit County Assessor's Office to track these disclosures for the long-term protection of productive use of Skagit County's valuable resource lands.

## Natural Resource Lands Information Clearinghouse

The Natural Resource Lands Element introduces the concept of a Natural Resource Lands Clearinghouse to integrate the support and information services for natural resource landowners and industries. The goal of the Clearinghouse is to efficiently provide the following information and support: Information on resource land conservation, including loans and grants, and conservation easements;

- Information and support for alternatives to land conversion;
- Information on sustainable management approaches;
- Promote sustainable management practices;
- Encourage economic and market opportunities;
- Promote Skagit County products and branding; and
- Educate and inform public on Natural Resource Land values.

## Soils Used in Designating Agricultural and Forest Resource Lands

The Natural Resource Lands Element uses soil classifications from the USDA Soil Conservation Service (SCS) and the Washington State Department of Revenue's Private Forest Land Grading



2025-2045

### 4: Natural Resource Lands

Soils Used in
Designating
Agricultural and
Forest Resource
Lands

### Preface

- 1 Contents
- 2 Land Use
- 3 Rural
- 4 Natural Resource Lands
- 5 Environment
- 6 Shoreline
- 7 Housing
- 8 Transportation
- 9 Utilities
- 10 Capital Facilities
- 11 Economic

  Development
- 12 Climate and Resiliency
- 13 Implementation

**Appendices** 

(PFLG) system in designating Agricultural Resource, Forest Resource and Rural Resource Lands, abbreviated as follows:

## Agricultural Lands Soils

Designation of Agricultural Lands relies, in part, on the presence of various "Prime Alluvial" soil types indicated below. Descriptions of these soil types can be found, by SCS map unit number, in the Soil Survey of Skagit County Area, Washington, USDA Soil Conservation Service, 1998.

SC	CS Map Unit #	Soil Description
Prime Alluvial Soils		
21	L	Briscot fine sandy loam
87	7	Larush fine sandy loam
88	3	Larush silt loam
89	)	Larush variant silt loam
92	)	Minkler silt loam
12	23	Skagit silt loam
96	ò	Mt. Vernon very fine sandy loam
13	30	Snohomish silt loam
13	36	Sumas silt loam
15	57	Wickersham silt loam, 0-8% slopes
Prime Alluvial Soils (if artificially drained)		
10	)	Bellingham silt loam
11	L	Bellingham mucky silt loam
34	1	Cokedale silt loam
97	7	Mukilteo muck
10	)1	Nookachamps silt loam
10	)2	Norma silt loam
11	L4	Samish silt loam
14	11	Tacoma silt loam
14	12	Tacoma silt loam, drained



2025-2045

#### 4: Natural Resource Lands

Soils Used in
Designating
Agricultural and
Forest Resource
Lands

### Preface

- 1 Contents
- 2 Land Use
- 3 Rural
- 4 Natural Resource Lands
- 5 Environment
- 6 Shoreline
- 7 Housing
- 8 Transportation
- 9 Utilities
- 10 Capital Facilities
- 11 Economic

  Development
- 12 Climate and Resiliency
- 13 Implementation

**Appendices** 

89

SCS Map Unit #	Soil Description	
Prime Alluvial Soils (if protected from flooding)		
56	Field silt loam	
57	Field silt loam, protected	
98	Mukilteo Variant muck	
118	Sedro-Woolley silt loam	

### Forest Resource Land Soils

The soil criteria for designating Industrial Forest and Secondary Forest lands in Skagit County is derived from the Private Forest Land Grading system (PFLG). PFLG was a five year mapping program completed in 1980 for the purpose of forest land taxation. It was funded by the Washington State Department of Revenue in cooperation with the Department of Natural Resources, Soil Conservation Service (SCS), USDA Forest Service and Washington State University. State and private lands which had the potential of supporting commercial forest stands were surveyed. The Site Index Range is a measurement of the anticipated height of commercial timber species within a particular time span. For Skagit County, located in Western Washington the site-class codes are based on a 50-Year site index. The site-classes for Skagit County as derived from the PFLG soil survey are as follows:

Site Class	Site Index Range
PFLG I	137 feet +height
PFLG II	119-136 feet
PFLG III	97-118 feet
PFLG IV	76-96 feet
PFLG V	1-75 feet

### **Rural Resource Land Soils**

Designation of Rural Resource lands is determined, in part, by the application of both systems, using PFLG classes 1-3, and the SCS units listed below:

SCS Map Unit #	Soil Description
Prime Upland So	ils
59	Giles silt loam



2025-2045

### 4: Natural Resource Lands

Soils Used in
Designating
Agricultural and
Forest Resource
Lands

### Preface

- 1 Contents
- 2 Land Use
- 3 Rural
- 4 Natural Resource Lands
- 5 Environment
- 6 Shoreline
- 7 Housing
- 8 Transportation
- 9 Utilities
- 10 Capital Facilities
- 11 Economic

  Development
- 12 Climate and Resiliency
- 13 Implementation

**Appendices** 

SCS Map Unit #	Soil Description
60	Giles Variant silt loam
61	Gilligan silt loam
100	Nargar loam, 0-8% slopes
116	Sauk silt loam
119	Sehome loam, 0-8% slopes
146	Tokul gravelly loam, 0-8% slopes

## Mineral Resource Overlay

Skagit County designates, as Mineral Resource Overlay, the following geologic formations, subject to consistency with other land-use designation criteria. Exclusionary criteria may result in some, otherwise qualified mineral resources undesignated. Refer to U.S. Geological Survey and Washington State Department of Natural Resources survey maps for explanations of the classifications used below. These maps are available for viewing at Skagit County Planning & Development Services.





2025-2045

4: Natural Resource Lands

### Preface

- 1 Contents
- 2 Land Use
- 3 Rural
- 4 Natural Resource Lands
- 5 Environment
- 6 Shoreline
- 7 Housing
- 8 Transportation
- 9 Utilities
- 10 Capital Facilities
- 11 Economic

  Development
- 12 Climate and Resiliency
- 13 Implementation

Appendices

91

### Sand and Gravel Deposits

Qa	Quaternary Alluvium
Qa(s)	Holocene Alluvium – Sand
Qaf	Holocene Alluvial Fan Deposits
Qga	Advance Glacial Outwash
Qgas	Advance Glacial Outwash – Sand
Qgdm(e)	Everson Glaciomarine Drift
Qgo	Glacial Outwash
Qgo(e)	Everson Interstade – Glacial Outwash
Qgo(es)	Everson or Sumas – Glacial Outwash
Qgo(i)	Ice-Contact – Recessional Outwash
Qgo(s)	Glacial Outwash – Sumas Stade
Qgoc	Glacial Outwash, silt and clay – Vashon Stade
Qgom(s)	Glacial Outwash, marine – Sumas Stade
Qoa	Older Alluvium
Qoa(s)	Older Alluvium – Sand Facies
Bedrock Formations	
JTRu(ts)	Dunite
JMV(u)	Greenstone
JI(f)	Greenstone

## **Goals and Policies**

Limestone

PMPms(c)

## **Element Organization**

Agricultural Resource Lands. The Agricultural Resource Lands section establishes policies that ensure the long-term stability and productivity of the county's agricultural lands and industries. These policies are intended to provide clear guidelines for land use planning and implementation in agricultural areas. Also included are policies to establish programs and other measures that promote and protect the current and future needs of agriculture within Skagit County.



4: Natural Resource Lands

### Preface

- 1 Contents
- 2 Land Use
- 3 Rural
- 4 Natural Resource Lands
- 5 Environment
- 6 Shoreline
- 7 Housing
- 8 Transportation
- 9 Utilities
- 10 Capital Facilities
- 11 Economic

  Development
- 12 Climate and Resiliency
- 13 Implementation

**Appendices** 

Forest Resource Lands. The intent of the Forest Resource Lands section is to ensure that forest lands of long-term commercial significance are conserved and managed to provide for sustainable forest yields, job stability, ecological values and the continuation of a viable commercial forest industry in Skagit County. Conservation of forest land will maintain the land base needed to produce the timber for the long-term economy. Conservation of these resources must be assured through measures designed to prevent incompatible development on or adjacent to natural resource lands.

Rural Resource Lands. Rural Resource Lands are a mixture of natural resource lands that include the productive characteristics and uses of agriculture, forest or mineral resource lands and as such, the goals, objectives and policies for each of those designations are applicable to the Rural Resource Lands designation. Natural resource uses on these lands are generally smaller in scale than on other resource lands, but Rural Resource Lands are nonetheless designated lands of long-term commercial significance for resource purposes. Conservation of these lands is an important component in the long-term economic viability of countywide natural resource lands.

Mineral Resource Overlay. Skagit County supports environmentally responsible and safe mineral resource extraction and processing activities. Mineral lands of long-term commercial significance are to be designated to conserve the mineral resource. These designations apply to areas within other natural resource lands where mining and processing activities are economically and environmentally feasible and where conflicts with other land uses can be minimized. Because mineral resources cannot be replaced or relocated, Skagit County designates all commercially significant mineral resources to ensure that these lands are available for resource production far into the future.

Right to Manage Natural Resource Lands. A variety of natural resource land management activities may not be compatible with non-resource uses and may be inconvenient or cause discomfort to those residing in or near designated natural resource lands. Through mandatory disclosure policies, this section seeks to minimize nuisance complaints regarding normal and necessary natural resource lands operations.

Natural Resource Lands Clearinghouse. Skagit County operates a number of programs for the preservation of natural resource lands and related economic activities. This section provides ways in which these programs and their staffing can be organized and function as a coordinated clearinghouse for the on-going delivery of research, services, and education that are needed to achieve the goals of this element.



4: Natural Resource Lands

### Preface

- 1 Contents
- 2 Land Use
- 3 Rural
- 4 Natural Resource Lands
- 5 Environment
- 6 Shoreline
- 7 Housing
- 8 Transportation
- 9 Utilities
- 10 Capital Facilities
- 11 Economic

  Development
- 12 Climate and Resiliency
- 13 Implementation

**Appendices** 

## 93

## Agricultural Resource Lands

## Goal 4A Preserve, protect, and designate Agricultural Resource Lands.

Preserve, protect, and designate Agricultural Resource Lands with consideration to soils, climate, topography, parcel size, and location characteristics that have long-term commercial significance for farming. Skagit County is committed to preserving and enhancing the agricultural land base and promoting economic activities and marketing support for a strong agricultural industry. The agricultural community faces significant challenges in preserving the agricultural land base and a viable agricultural industry, including: conversion of agricultural lands to development and inappropriate habitat restoration; conflict with neighboring residential uses; drainage impacts; and other disruption of agricultural lands functions and values. The following policies are intended to ensure the long-term viability and productivity of agriculture in Skagit County.

## **Agricultural Resource Designation Criteria**

- Goal 4A-1 Maintain land use designation criteria and densities for agricultural natural resource lands. Designate and map long-term commercially significant agricultural resource land accordingly.
- policy 4A-1.1 Agricultural Resource Lands Designation Criteria: Consider the following criteria, together with the Washington Department of Commerce Minimum Guidelines to Classify Agricultural Lands in WAC 365-190-050, when designating Agricultural Resource Lands:
  - (a) Generally, all lands in unincorporated Skagit County which are parcels 5 acres or greater, and that contain "prime farmland soils" as determined by the USDA Natural Resource Conservation Service, shall be identified (see the narrative for a description of prime farmland soils). The County may also consider unique farmlands soils and farmlands of statewide importance.
  - (b) Then those lands meeting the parcel size and soils shall be retained in Agricultural Resource Lands designation, provided that a majority of the area falls within the 100-year floodplain as adopted by the U.S. Federal Emergency Management Agency (FEMA).



4: Natural Resource Lands

#### Preface

- 1 Contents
- 2 Land Use
- 3 Rural
- 4 Natural Resource Lands
- 5 Environment
- 6 Shoreline
- 7 Housing
- 8 Transportation
- 9 Utilities
- 10 Capital Facilities
- 11 Economic

  Development
- 12 Climate and Resiliency
- 13 Implementation

**Appendices** 

94

- (c) Parcels meeting both (a) and (b) above shall be further evaluated for inclusion or exclusion in Agricultural Resource Lands based upon the following additional factors:
  - (i) The land is in a current-use tax assessment program derived from the Open Space Taxation Act, RCW 84.34 as it pertains to agriculture.
  - (ii) The land is currently in agricultural use or has been in agricultural use within the preceding ten years.
  - (iii) Existing land uses are primarily agricultural and minimal financial commitment to non-farm uses has been made.
  - (iv) The area includes special purpose districts (such as diking and drainage districts) that are oriented to enhancing agricultural operations, including drainage improvement and flood control.
  - (v) Adjacent lands are primarily in agricultural use.
  - (vi) Land use in the area demonstrates a pattern of landowner capital investment in agricultural operation improvements such as irrigation, drainage, manure storage, barn refurbishing, enhanced livestock feeding techniques, agricultural worker housing, etc.
  - (vii) The land is not already characterized by urban growth, and designation considers the effects of proximity to population areas.
- (d) Parcels that may not meet any of the criteria described in (a), (b), and (c) above may nonetheless be included to provide logical boundaries to the Agricultural Resource lands designation and to avoid small "islands" or "peninsulas" of conflicting non-resource land uses in the midst of resource lands. Similarly, parcels that meet some or all of the criteria described in (a), (b), and (c) above may be excluded to provide logical boundaries to the Agricultural Resource lands designation and to avoid conflict with existing land uses.
- (e) Site-specific proposals to de-designate natural resource lands must be deferred until a comprehensive countywide analysis is conducted



4: Natural Resource Lands

#### Preface

- 1 Contents
- 2 Land Use
- 3 Rural
- 4 Natural Resource Lands
- 5 Environment
- 6 Shoreline
- 7 Housing
- 8 Transportation
- 9 Utilities
- 10 Capital Facilities
- 11 Economic

  Development
- 12 Climate and Resiliency
- 13 Implementation

**Appendices** 

95

policy 4A-1.2 **Agriculture Resource Land Density Policy:** Residential gross densities for new land divisions in lands designated as Agriculture Resource shall be one (1) residential dwelling unit per 40 acres or 1/16 of a section.

## **Guiding Principles: Agricultural Resource Lands**

Protect the agricultural land resource and farming in Skagit County; endeavor to minimize the loss of the resource; mitigate unavoidable losses; and replace lost resources whenever possible. These principles shall guide Skagit County's actions to:

- Preserve agricultural land for agricultural uses;
- Limit new non-agricultural uses and activities on agricultural resource lands;
- Provide education and support services that maintain the farming industry and lifestyle;
- Promote the economic benefits of farming;
- Resolve conflicts between agricultural and environmental objectives; and
- Monitor the long-term achievement of the goals and policies.

## **Agricultural Support Programs**

- Goal 4A-2 Support the Agricultural Advisory Board (AAB) and the Conservation Futures Advisory Committee (CFAC) for the purpose of protecting and promoting a viable agricultural land base and a healthy agricultural industry.
- policy 4A-2.1 Ensure the Agricultural Advisory Board represents the agricultural community; reflects the diversity of all of Skagit County agriculture, advocates sound agricultural policies and programs for Skagit County and promotes economic opportunities for the continue long-term viability of Skagit County agriculture.
- policy 4A-2.2 Support the preservation of farmland through the purchase of development rights through the County's Conservation Futures Program.
- policy 4A-2.3 Lead and coordinate policy efforts to support the long-term viability of Skagit agriculture through the Agricultural Advisory Board (AAB) and Conservation Futures Advisory Committee (CFAC).



4: Natural Resource Lands

### Preface

- 1 Contents
- 2 Land Use
- 3 Rural
- 4 Natural Resource Lands
- 5 Environment
- 6 Shoreline
- 7 Housing
- 8 Transportation
- 9 Utilities
- 10 Capital Facilities
- 11 Economic

  Development
- 12 Climate and Resiliency
- 13 Implementation

Appendices

96

- policy 4A-2.4 Establish and maintain a database of current information on land uses, farming activities, conservations of agricultural lands for development or habitat, soils, drainage systems, and other quantifiable factors for the purpose of monitoring and conserving agricultural lands.
- Prepare a periodic report on the "state of Skagit County agriculture" using the US Census of Agriculture and other sources. The report shall include case studies and other information describing successes in implementing conservation easements, purchase of development rights (PDR), and other strategies. The report shall make recommendations for actions and steps for improvement based on the viability of the agricultural land base and strength of industry.
- policy 4A-2.6 Consistent with the Growth Management Act, establish an integrated natural resources planning program to ensure parity between the protection of agricultural resources lands with other critical areas, treaty protected resources and threatened and endangered species.
- policy 4A-2.7 Develop and maintain a Natural Resource Information Clearinghouse to collect and disseminate information to benefit long-term productive management of natural resource lands, including agricultural resource lands. Functions of the Natural Resource Lands Clearinghouse are described under Goal F of this element.
- policy 4A-2.8 Encourage and support appropriate agencies to sponsor a variety of continuing educational and technical assistance programs to help farmers with financial planning. Such programs should emphasize options to protect farmland, business planning, farm transition planning, estate planning and conservation programs, techniques and strategies.

## Preserve Agricultural Land Base and Use

- Goal 4A-3 Promote preservation of agricultural land for agricultural uses, minimize non-farming uses on agricultural lands; and develop incentive programs to promote farming.
- policy 4A-3.1 Designate agricultural lands of long-term commercial significance. Dedesignation is discouraged, but may be considered only when compelled by



4: Natural Resource Lands

### Preface

- 1 Contents
- 2 Land Use
- 3 Rural
- 4 Natural Resource Lands
- 5 Environment
- 6 Shoreline
- 7 Housing
- 8 Transportation
- 9 Utilities
- 10 Capital Facilities
- 11 Economic

  Development
- 12 Climate and Resiliency
- 13 Implementation

Appendices

changes in public policy, errors in designation, new information on resource lands or critical areas, circumstances beyond the control of the landowner, or an overriding benefit to the agricultural industry. Evaluate de-designation requests with the same criteria under policy 4A-1.1 used for designation of Agricultural-Natural Resource Lands.

- policy 4A-3.2 Maintain and continue to fund the voluntary purchase of development rights through the County's Conservation Futures Program to limit potential conversions or development in agricultural lands.
- policy 4A-3.3 Encourage the voluntary donation of conservation easements where legally subdivided land would promote incompatible residential development, or other development restrictions to Skagit County or to a qualified private nonprofit organization for the purpose of preserving the perpetual agricultural use of the land.

## **Allowable Land Uses**

- Goal 4A-4 Allow land uses on designated agricultural land that support agricultural production as the highest priority and establish Agricultural Support Services, Farm-Based Businesses, and residential uses as accessory uses.
- policy 4A-4.1 Support, adopt and implement regulations and policies that support agricultural production as the highest priority use in designated agricultural resources lands.
- policy 4A-4.2 Facilitate agricultural production by allowing agricultural processing facilities, direct farm sales, and agricultural support services that support long term agricultural use. Agricultural Support Services are secondary to the primary agricultural use of a farm property, and shall not interfere with adjacent farming operations, cause nuisances for nearby residences or generate large amounts of traffic.
- policy 4A-4.3 Support farm based businesses as an agriculture accessory use.. Farm-based businesses are an accessory use, secondary to the primary agricultural use of a farm property, and shall not interfere with adjacent farming operations, cause nuisances for nearby residences or generate large amounts of traffic.



4: Natural Resource Lands

### Preface

- 1 Contents
- 2 Land Use
- 3 Rural
- 4 Natural Resource Lands
- 5 Environment
- 6 Shoreline
- 7 Housing
- 8 Transportation
- 9 Utilities
- 10 Capital Facilities
- 11 Economic

  Development
- 12 Climate and Resiliency
- 13 Implementation

**Appendices** 

98

- policy 4A-4.4 Allow residential uses only as an accessory use in Agricultural Resource Land per Policy 4A-1.2 Agricultural Resource Land Density Policy.
- policy 4A-4.5 Conduct special events and activities on agricultural lands in ways that reduce potential impacts resulting from the activity. Those impacts include but are not limited to traffic, litter, trespass, and sanitation.
- policy 4A-4.6 Permit habitat restoration projects on agricultural lands so long as it is shown through project review that the proposed restoration project does not have an adverse impact on hydrologic functions, drainage infrastructure or the ongoing agricultural use of adjacent properties.

### **Minimize Land Use Conflicts**

- Goal 4A-5 Minimize land use conflicts and promote mitigation of conflicts on the lands adjacent to agricultural resource lands.
- policy 4A-5.1 Apply Goal E, Right to Manage Natural Resource Lands, to all lands designated Agricultural Resource Lands to protect agricultural landowner rights to manage their lands for agricultural uses.
- policy 4A-5.2 Require recorded documentation of the residential owners' acknowledgment of the potential farming activities and receipt of the Right-to-Manage Natural Resource Lands information for all real estate transactions involving residential development on or within one mile of agricultural resource lands.
- policy 4A-5.3 Place clustered lots to minimize potential impacts to natural resource land production on both the subject property and any adjacent resource lands.
- policy 4A-5.4 Setback all residential development adjacent to agricultural resource lands from common property lines in order to protect agriculture from the impacts of incompatible development and to mitigate against the effects of agricultural operations on the residential developments.
- policy 4A-5.5 Within the Drainage Districts, identified in the Skagit Drainage and Fish Initiative, apply the agreements for maintenance, fish protection, and habitat restoration outlined in the Memorandum of Understanding (MOU), which will predominate over local regulations. The MOU, developed by the Western Washington



4: Natural Resource Lands

### Preface

- 1 Contents
- 2 Land Use
- 3 Rural
- 4 Natural Resource Lands
- 5 Environment
- 6 Shoreline
- 7 Housing
- 8 Transportation
- 9 Utilities
- 10 Capital Facilities
- 11 Economic

  Development
- 12 Climate and Resiliency
- 13 Implementation

**Appendices** 

99

Agricultural Association (WWAA) and Washington Department of Fish and Wildlife (WDFW) is designed to reduce conflicts between different users in the Skagit and Samish River Deltas.

policy 4A-5.6 Minimize and mitigate flooding and drainage impacts on agricultural lands. Implement enhanced drainage management practices designed to mitigate the projected impacts of extreme precipitation intensity on agricultural lands. These practices could include the installation of adaptive drainage infrastructure such as improved culverts, ditches, and water retention systems to prevent flooding and waterlogging of crops. Skagit County Public Works shall develop criteria to review development proposals for drainage impacts on agricultural lands.

Drainage plans for minimizing impacts of development shall be circulated to the affected Drainage District for comment prior to issuance of permits by Public Works.

## **Forest Resource Lands**

### Goal 4B Forest Resource Lands.

Preserve and protect forest Resource Lands with consideration to soils, climate, topography, parcel size, and location have long-term commercial significance for forestry. Skagit County is committed to preserving and enhancing the forest land base and promoting a strong forestry industry. The intent of these goals and policies is to ensure that forest lands of "long-term commercial significance" are conserved and managed to provide for sustainable forest yields, job stability, ecological values and the strengthening of a viable commercial forest industry in Skagit County. Conservation of forest land resources must be achieved through measures designed to preserve the land base, reduce the conversion of forest lands to other uses, prevent incompatible development on or adjacent to resource lands, and provide incentives to managing forest lands of all sizes for forestry.

## **Designation And Density Policies**

Goal 4B-1 Establish land use designation criteria and densities for forest resource lands.



4: Natural Resource Lands

#### Preface

- 1 Contents
- 2 Land Use
- 3 Rural
- 4 Natural Resource Lands
- 5 Environment
- 6 Shoreline
- 7 Housing
- 8 Transportation
- 9 Utilities
- 10 Capital Facilities
- 11 Economic

  Development
- 12 Climate and Resiliency
- 13 Implementation

**Appendices** 

100

- policy 4B-1.1 Consider the following criteria together with the Washington Department of Commerce Minimum Guidelines to Classify Forest Resource Lands in WAC 365-190-060, when classifying Industrial Forest lands:
  - (a) All lands in unincorporated Skagit County shall be screened for Industrial Forest designation based on an average parcel size of 40 acres or greater, with one or more of the following characteristics:
    - (i) The area contains WA State Department of Revenue Private Forest Land Grade (PFLG) soils 1-5.
    - (ii) The area includes lands which are primarily devoted to and used for growing and harvesting timber.
  - (b) Lands meeting (a), located in blocks of contiguous parcels approximately 160 acres and larger, shall be designated Industrial Forest.
  - (c) Parcels meeting both (a) and (b) above shall be further evaluated for inclusion or exclusion in Industrial Forest Lands based upon the following additional factors:
    - (i) The parcel is enrolled in a current-use tax assessment program under the provisions of RCW 84.33 and 84.34 as it pertains to forestry. Such current-use tax assessment status is not, by itself, a sufficient determining factor for inclusion or exclusion, but is only part of the relevant characteristics to be considered.
    - (ii) The area has limited public services and facilities (although the area may be located within a public water district).
    - (iii) The land is not already characterized by urban growth, and designation considers the effects of proximity to population areas.
  - (d) Parcels not meeting any of the criteria above in (a), (b), or (c) may still be included to provide logical boundaries to the Industrial Forest lands designation and to avoid small "islands" or "peninsulas" of conflicting non-resource land uses in the midst of resource lands. Similarly, parcels that meet some or all of the criteria above in (a), (b), or (c) may be excluded to provide logical boundaries to the Industrial Forest lands designation and to avoid



4: Natural Resource Lands

#### Preface

- 1 Contents
- 2 Land Use
- 3 Rural
- 4 Natural Resource Lands
- 5 Environment
- 6 Shoreline
- 7 Housing
- 8 Transportation
- 9 Utilities
- 10 Capital Facilities
- 11 Economic

  Development
- 12 Climate and Resiliency
- 13 Implementation

Appendices

101

conflict with existing land uses. For example, areas with pre-existing conditions such as vested subdivisions and rural development, other than isolated pre-existing single-family homes, where commercial forestry is not being practiced, and islands surrounded by multiple sized parcels with existing residences, shall not be classified as Industrial Forest lands. However, isolated, pre-existing residences shall not preclude the adjacent forest land areas from being classified Industrial Forest.

- (e) Conduct a comprehensive countywide analysis with WAC 365-190-040(10), and do not review forest resource lands designations solely on a parcel-by-parcel basis.
- policy 4B-1.2 Industrial Forest Resource Land Parcel Density Policy: Residential gross densities for new land divisions in lands designated as Industrial Forest shall be one (1) residential dwelling unit per 80 acres or 1/8 of a section.
- policy 4B-1.3 Consider the following criteria when designating Secondary Forest lands:
  - (a) Secondary Forest lands are derived from initially designated Industrial Forest lands, and are located primarily within a ¼ mile band at the perimeter of Industrial Forest lands which contain one or more of the following characteristics:
    - (i) The area contains WA State Department of Revenue Private Forest Land Grade (PFLG) soils 1-5.
    - (ii) The area includes lands which are primarily devoted to and used for growing and harvesting timber.
  - (b) The above-described parcels shall be further evaluated for inclusion or exclusion based on the following additional factors:
    - (i) The parcel is enrolled in a current-use tax assessment program under the provisions of RCW 84.33 and 84.34 as it pertains to forestry. Such current-use tax assessment status is not by itself a sufficient determining factor for inclusion or exclusion, but is only part of the relevant characteristics to be considered.



4: Natural Resource Lands

#### Preface

- 1 Contents
- 2 Land Use
- 3 Rural
- 4 Natural Resource Lands
- 5 Environment
- 6 Shoreline
- 7 Housing
- 8 Transportation
- 9 Utilities
- 10 Capital Facilities
- 11 Economic

  Development
- 12 Climate and Resiliency
- 13 Implementation

Appendices

102

- (ii) The area has limited public services and facilities (although the area may be located within a public water district).
- (iii) Secondary Forest lands need not be designated adjacent to Agricultural lands.
- (c) Parcels that do not meet any of the criteria described above in (a) or (b) may still be included or excluded to provide logical boundaries to the Secondary Forest lands designation and to avoid small "islands" or "peninsulas" of conflicting non-resource land uses in the midst of resource lands. Isolated, pre-existing residences shall not preclude the adjacent forest land areas from being classified Secondary Forest.
- policy 4B-1.4 Allow residential gross densities for new land divisions in lands designated as Secondary Forest shall be one (1) residential dwelling unit per 20 acres or 1/32 of a section.

## **Guiding Principles: Forest Resource Lands**

Protect the forest resource; promote forestry; minimize the loss of the resource land base; mitigate unavoidable losses; and replace lost resources whenever possible. These principles shall guide Skagit County's actions to:

- Limit new non-forestry uses and activities on forest resource lands;
- Provide education and support services that strengthen and diversify the forestry industry;
- Promote the economic and regulatory stability of the forest industry;
- Resolve conflicts between forestry activities and non-forestry activities; and
- Carry out adopted policies and programs, and enforce regulations.

## **Forestry Support Programs**

Goal 4B-2 Support the Forestry Advisory Board and establish other support programs for the purpose of promoting a viable forest land base and healthy forest products industry.



4: Natural Resource Lands

### Preface

- 1 Contents
- 2 Land Use
- 3 Rural
- 4 Natural Resource Lands
- 5 Environment
- 6 Shoreline
- 7 Housing
- 8 Transportation
- 9 Utilities
- 10 Capital Facilities
- 11 Economic

  Development
- 12 Climate and Resiliency
- 13 Implementation

Appendices

103

- policy 4B-2.1 Maintain a Forest Advisory Board comprised of forest industry representatives, agency representatives, and sustainable forestry advocates shall advise Skagit County in achieving these goals and policies.
- policy 4B-2.2 Consider having the Forest Advisory Board (FAB) develop a County-coordinated working group of non-profit organizations, industry groups and County agencies to reconcile, where possible, conflicts between the goals of protecting critical areas and habitat with those of preserving forest land for commercial forestry purposes.
- policy 4B-2.3 Establish a Natural Resource Lands Information Clearinghouse to provide information and technical assistance to the forest industries and forest landowners to conserve forest lands, promote sustainable management practices, encourage economic and market opportunities.
- policy 4B-2.4 Provide information to landowners about sustainable forestry practices, best management practices, and industry standards to promote sound forestry practices.
- policy 4B-2.5 Continue to support a countywide initiative to promote fuel-reduction and forest restoration projects in cooperation with the U.S. Department of Agriculture and other federal and state agencies.
- policy 4B-2.6 Apply Goal E, Right to Manage Natural Resource Lands of this Element, applies to all lands designated Forest Resource Lands to protect forest landowner rights to manage their lands for forestry uses.
- policy 4B-2.7 Limit residential development on Industrial Forest Resource Landsto those areas located within an existing fire protection district and within 200 feet of a county road or state highway. Skagit County shall require owners of all structures built in the designated forest lands to address forest fire prevention, reduction, and control. The Forest Advisory Board shall review the implementation of this policy annually to ensure its performance.
- policy 4B-2.8 Educate the public on forestry issues, policies and programs regarding forestry in Skagit County. Encourage community awareness of and commitment to an economically and environmentally healthy forest industry, forestry achievements, and challenges faced by the industry in Skagit County.



4: Natural Resource Lands

#### Preface

- 1 Contents
- 2 Land Use
- 3 Rural
- 4 Natural Resource Lands
- 5 Environment
- 6 Shoreline
- 7 Housing
- 8 Transportation
- 9 Utilities
- 10 Capital Facilities
- 11 Economic

  Development
- 12 Climate and Resiliency
- 13 Implementation

Appendices

104

- policy 4B-2.9 Encourage educational programs for public schools and extended education programs as part of the basic education of the county's youth. Emphasize the contribution of forestry in the county and the need to protect and preserve this valuable industry.
- policy 4B-2.10 Promote and foster new opportunities to achieve a stable and diversified forest products industry in Skagit County. Encourage and support programs to help the forest products and related industries expand into new market niches.
- policy 4B-2.11 Continue the National Fire Protection Association's "Firewise Communities Program" consistent with the Natural Hazards Mitigation Plan and with agency partners such as the Skagit Conservation District, fire districts and state agencies.
- policy 4B-2.12 Develop a county-wide comprehensive wildfire resilience strategy planning program to increase public safety and awareness regarding forest fire dangers, and establish the means of managing, reducing and suppressing catastrophic wildfires.

## Preserve the Forest Land Base

- Goal 4B-3 Preserve and enhance the forest land base as an essential component of a healthy forest economy.
- policy 4B-3.1 Implement conservation and management measures that retain commercial forestry activities in designated forest resource lands.
- policy 4B-3.2 Encourage forest resource landowners to consolidate forest ownership through land trades, or other means, to ensure consistent and effective management within the forest resource land base.
- policy 4B-3.3 Designate Forest Lands of long-term commercial significance. De-designation is discouraged, but may be considered only when compelled by changes in public policy, errors in designation, new information on resource lands or critical areas, or other circumstances beyond the control of the landowner, or an overriding benefit to the forest industry. Evaluate de-designation requests with the same criteria under 4B-1.1 and 4B-1.3 used for Industrial Forest Resource Lands and Secondary Forest Resource Lands. Consider the development of mitigation measures and criteria for the loss of productive lands.



4: Natural Resource Lands

### Preface

- 1 Contents
- 2 Land Use
- 3 Rural
- 4 Natural Resource Lands
- 5 Environment
- 6 Shoreline
- 7 Housing
- 8 Transportation
- 9 Utilities
- 10 Capital Facilities
- 11 Economic

  Development
- 12 Climate and Resiliency
- 13 Implementation

Appendices

## 105

## **Encourage Commercial Forestry**

- Goal 4B-4 Encourage active forest management in designated forestlands and other natural resource lands.
- policy 4B-4.1 Work with the Forestry Advisory Board and other entities to develop an incentive program to promote preservation of forest land for forestry. Consideration will be given to:
  - The loss of land base due to the protection of environmentally sensitive areas;
  - Compensation for development rights;
  - The promotion of healthy forests; and
  - The loss of land base to habitat conservation areas.

The County will make a determination of the state of the forestry economy, the land base, the actual threats and opportunities, types of available, practical and appropriate to the local economy, and the implications to local taxpayers and fiscal health of the County.

- policy 4B-4.2 Support growing and harvesting of trees n designated agricultural and rural land designations.
- policy 4B-4.3 **Encourage** land owners to participate in a current-use tax deferral program may be required by the Skagit County Assessor to certify, on an annual basis, that the conditions required for eligibility in the tax program are still being met, and further, that the owner acknowledge the requirement to pay any applicable penalties and back taxes should the owner fail to comply with program requirements.
- policy 4B-4.4 Discourage special purpose taxing districts and local improvement districts that plan to expand into Industrial Forest Lands, allowing as a result new residential or commercial development, shall be required to provide an analysis of impacts and related mitigation of such new, non-resource development on established commercial forestry operations.



4: Natural Resource Lands

### Preface

- 1 Contents
- 2 Land Use
- 3 Rural
- 4 Natural Resource Lands
- 5 Environment
- 6 Shoreline
- 7 Housing
- 8 Transportation
- 9 Utilities
- 10 Capital Facilities
- 11 Economic

  Development
- 12 Climate and Resiliency
- 13 Implementation

Appendices

106

### **Allowable Land Uses**

- Goal 4B-5 Allow land uses on designated forest land that conserve forest practices, provide essential forestry support services, and promote diverse forest-based industries.
- policy 4B-5.1 Allow the principal uses of Industrial Forest and Secondary Forest lands as the practice of commercial forestry, forestry support services, and forest-based businesses. Secondary Forest lands are intended to provide a transitional density between Rural-designated lands and Industrial Forest lands. Secondary Forest lands also offer the potential for smaller-scale commercial timber operations, supporting natural resource industries, and limited residential uses. Secondary Forest lands may include low-density residential use if consistent with the goals and policies of this element. Mining is also allowed in Industrial Forest and Secondary Forest on parcels located within a Mineral Resource Overlay designation.
- policy 4B-5.2 Support temporary and permanent support uses that are related to forestry in forest lands. Festivals, logging shows, and demonstration areas, mining uses where designated, limited residential development, and non-residential structures subordinate to forest management may be allowed if it is demonstrated that there is compatibility with the goals and policies of this element.
- policy 4B-5.3 Limit impacts of residential development on all Forest Resource Land.

  Conservation and Reserve Development (CaRD) land divisions are encouraged in all forest lands with the residences sited as far as possible from adjacent Industrial Forest lands.
- policy 4B-5.4 Permit recreational opportunities on Forest Resource land where they will not conflict with forest practice activities on these lands or when such impacts can be fully mitigated. Proposed acquisitions of forest land for public recreational, scenic and park purposes shall be evaluated to determine the potential impacts on the economic viability and sustainability of forestry. Lands removed from forestry production for recreation and park uses shall be included in the Converted Natural Resource Lands Database (Policy 4F-1.4).



4: Natural Resource Lands

### Preface

- 1 Contents
- 2 Land Use
- 3 Rural
- 4 Natural Resource Lands
- 5 Environment
- 6 Shoreline
- 7 Housing
- 8 Transportation
- 9 Utilities
- 10 Capital Facilities
- 11 Economic

  Development
- 12 Climate and Resiliency
- 13 Implementation

**Appendices** 

107

policy 4B-5.5 Continue Natural Resource Conservation Areas (NRCA) and Natural Area Preserves (NAP), as defined by RCW 79.71 compatible with Industrial Forest. However, Skagit County strongly encourages that these lands be maintained in forest production. If NRCA or NAP lands are taken out of forestry production, they shall be included in the Converted Natural Resource Lands Database (Policy 4F-1.4).

policy 4B-5.6 Allow special events and activities on Forest Resource lands conducted in ways that reduce potential impacts resulting from the activity. Those impacts include but are not limited to traffic, litter, trespass, and sanitation.

## **Minimize Land Use Conflicts**

- Goal 4B-6 Minimize land use conflicts and promote mitigation of conflicts on the lands adjacent to Forest Lands.
- policy 4B-6.1 All real estate transactions involving development on or within one-quarter (1/4) mile of Forest Resource lands shall contain recorded documentation of the owners' acknowledgment of the potential forestry activities and receipt of the Right-to-Manage Natural Resource Land information.
- policy 4B-6.2 Locate land use buffers or setbacks intended to mitigate for critical areas or potential conflicts between residential and forestry uses on the area proposed for residential, or other non-resource use or development.
- policy 4B-6.3 Skagit County shall provide an officer from the Sheriff's Department to protect against damage to private property, materials, and equipment, and to improve investigation and prosecuting efforts on behalf of protecting forest natural resource lands, land owners, and their contractors.

## **Effective Regulatory Environment**

- Goal 4B-7 Establish, in all aspects of forest management regulations, support for the forest product industry and its ability to keep and economically manage forest lands.
- policy 4B-7.1 Maintain efficient, effective local forest policies, ordinances, and programs.



4: Natural Resource Lands

#### Preface

- 1 Contents
- 2 Land Use
- 3 Rural
- 4 Natural Resource Lands
- 5 Environment
- 6 Shoreline
- 7 Housing
- 8 Transportation
- 9 Utilities
- 10 Capital Facilities
- 11 Economic

  Development
- 12 Climate and Resiliency
- 13 Implementation

Appendices

108

- policy 4B-7.2 Work with the Washington State Department of Natural Resources (DNR) to formally establish a coordinated review process designed to transfer the processing of Forest Practice Act (FPA) conversion applications from the DNR to the County as required by Chapter 76.09 RCW and Title 222 WAC. A Memorandum of Agreement with the Department of Natural Resources (DNR) shall address:
  - (a) A coordinated and efficient review process for all forest practices applications where Skagit County has jurisdiction;
  - (b) Conditions of approval by Skagit County for such forest practice applications consistent with Chapter 76.09 RCW and Title 222 WAC;
  - (c) A facilitation process for landowners wishing to utilize the conversion option harvest plan as outlined under WAC 222-20-050; and
  - (d) Criteria for permitting only those recreational activities that are compatible with resource management. The proposed recreational uses shall not adversely affect the intent of these forest resource policies.
- policy 4B-7.3 A six-year moratorium on all building permits and land use approvals shall be mandatory for all forest practice activities involving those portions of land harvested under the provisions of a Forest Practice application, where the landowner has not indicated that the land will be converted. If applicable, measures will be taken to exclude cedar salvage and work to carry out a Road Maintenance and Abandonment Plan (RMAP).
- policy 4B-7.4 Work with forest land owners to establish an alternative Conversion Option Harvest Plan (COHP) process for the purpose of expediting and minimizing the cost of certain non-conversion forest practice activities as follows:
  - (a) Salvage operations as defined in WAC 222-16-010.
  - (b) Forest Practices on partially converted or vacant property (over 2 acres) which was platted after January 1, 1960, where the landowner does not have immediate intent to convert the timbered portion thereof.



4: Natural Resource Lands

#### Preface

- 1 Contents
- 2 Land Use
- 3 Rural
- 4 Natural Resource Lands
- 5 Environment
- 6 Shoreline
- 7 Housing
- 8 Transportation
- 9 Utilities
- 10 Capital Facilities
- 11 Economic

  Development
- 12 Climate and Resiliency
- 13 Implementation

**Appendices** 

109

## **Rural Resource Lands**

Goal 4C Conserve Rural Resource Lands that have characteristics of long-term agricultural, forest or mineral lands of long-term commercial significance and have the potential for multiple use or smaller scale resource management.

Rural Resource lands are, generally, areas that have the combined land and land-use characteristics of long-term agricultural, forest or mineral lands of long-term commercial significance, and have the potential for multiple use or smaller scale resource management. Rural Resource lands generally are not managed for industrial-scale farming or forestry but nevertheless contribute to the natural resource land base. Where the Mineral Resource Overlay designation is also applied, industrial-scale mining can occur.

## **Rural Resource Designation Criteria**

- Goal 4C-1 Establish land use designation criteria and residential densities for Rural Resource lands.
- policy 4C-1.1 **Rural Resource Land Designation Criteria:** All lands in rural unincorporated Skagit County not designated as Agriculture, Industrial Forest or Secondary Forest are subject to Rural Resource lands designation according to the following criteria:
  - (a) All parcels approximately 40 acres or greater that contain one or both of "Prime upland farmland soils" as determined by USDA Soil Conservation Service (see the narrative), or Washington State Department of Revenue private forest land grades (PFLG) 1–3.
  - (b) Lands meeting (a) above that comprise contiguous areas of approximately 160 acres and larger; provided that any parcel 40 acres or larger that is located contiguous to any land designated Agriculture, Industrial Forest or Secondary Forest generally may be designated Rural Resource regardless of whether it is contained within such a large area.
  - (c) Parcels meeting both (a) and (b) above shall be further evaluated for inclusion or exclusion in Rural Resource Lands based upon the following additional factors:



4: Natural Resource Lands

### Preface

- 1 Contents
- 2 Land Use
- 3 Rural
- 4 Natural Resource Lands
- 5 Environment
- 6 Shoreline
- 7 Housing
- 8 Transportation
- 9 Utilities
- 10 Capital Facilities
- 11 Economic

  Development
- 12 Climate and Resiliency
- 13 Implementation

Appendices

- Participation in a current-use tax assessment program. Such current-use tax assessment status is not, by itself, a determining factor for inclusion or exclusion, but is only part of the relevant characteristics to be considered;
- (ii) Whether the area is currently in small-scale agriculture or forestry use or has been in agricultural or forestry use within the preceding ten years, and minimal improvements or financial expenditures have been made to non-resource related uses in the area as a whole. Construction of a single-family residence on any parcel of land shall not be deemed a sufficient non-resource related expenditure for purposes of this subsection; and
- (iii) Whether the area has limited availability of public services and facilities (although the area may be located within a public water district).
- (d) Parcels that do not meet any of the criteria described above in (a), (b), or (c) may be designated as Rural Resource to provide logical boundaries to the Rural Resource lands designation and to avoid small "islands" or "peninsulas" of conflicting non-resource land uses in the midst of resource lands. Similarly, parcels that meet some or all of the criteria described above in (a), (b), or (c) may be excluded to provide logical boundaries to the Rural Resource lands designation and to avoid conflict with existing land uses.
- policy 4C-1.2 Rural Resource Land Density Policy: The standard maximum residential density in Rural Resource Land for new land divisions shall be one dwelling unit per 40 acres, or 1/16 of a section. One dwelling unit per 10 acres may be allowed if a condition, covenant, restriction or a conservation easement is executed that is designed to encourage long-term forest and agricultural land conservation consistent with the Conservation and Reserve Development (CaRD) land division regulations.



4: Natural Resource Lands

### Preface

- 1 Contents
- 2 Land Use
- 3 Rural
- 4 Natural Resource Lands
- 5 Environment
- 6 Shoreline
- 7 Housing
- 8 Transportation
- 9 Utilities
- 10 Capital Facilities
- 11 Economic

  Development
- 12 Climate and Resiliency
- 13 Implementation

Appendices

111

## **Guiding Principles: Rural Resource Lands**

Allow a range of natural resource related uses on Rural Resource land and provide for reasonable uses of the land that will be compatible with the long-term production of agricultural and forest products. These principles shall guide Skagit County's actions to:

- Preserve Rural Resource lands primarily for agricultural and forestry uses;
- Promote the rural qualities that characterize Skagit County; and
- Resolve conflicts between natural resource related activities and non-resource activities.

## **Resource Lands Support Programs**

- Goal 4C-2 Establish programs to provide information and technical assistance to Rural Resource Lands managers and planners.
- policy 4C-2.1 Natural Resource Information Clearinghouse: Establish a Natural Resource Lands Information Clearinghouse to provide information and technical assistance to owners of Rural Resource lands to conserve natural resource lands, promote sustainable management practices, encourage economic and market opportunities, and provide other vital information.
- policy 4C-2.2 **Rural Resource Lands Database:** Develop a Rural Resource lands database including information on soil types, land use, productivity and ownership to promote appropriate future land use planning on these lands.

## Allowable Land Uses

- Goal 4C-3 Allow uses in Rural Resource Lands that further the use of the lands for the production of agricultural, forest and mining products and uses.
- policy 4C-3.1 **Principal uses** of Rural Resource Lands include natural resource production and businesses that support or are compatible with agriculture, forestry and mining activities.
- policy 4C-3.2 **Accessory uses** allowed on Rural Resource Lands include agricultural and forest-based businesses and small businesses that support or are compatible with natural resource production.



4: Natural Resource Lands

### Preface

- 1 Contents
- 2 Land Use
- 3 Rural
- 4 Natural Resource Lands
- 5 Environment
- 6 Shoreline
- 7 Housing
- 8 Transportation
- 9 Utilities
- 10 Capital Facilities
- 11 Economic

  Development
- 12 Climate and Resiliency
- 13 Implementation

Appendices

112

policy 4C-3.3 **Residential uses** are allowed on Rural Resource Lands consistent with the density policies of this element.

## **Minimize Land Use Conflicts**

- Goal 4C-4 Minimize land use conflicts and promote mitigation for potential conflicts on the non-Rural Resource property.
- policy 4C-4.1 **Right to Manage Rural Resource Lands:** Goal 4E, Right to Manage Natural Resource Lands, applies to all lands designated Rural Resource to protect landowner rights to manage their lands for natural resource production.
- policy 4C-4.2 **Deed Restrictions:** All real estate transactions involving development on or within one-quarter (1/4) mile of Rural Resource lands shall contain recorded documentation of the residential owners' acknowledgment of the potential natural resource management activities and receipt of the Right-to-Manage Natural Resource Lands information.
- policy 4C-4.3 **Special Events and Activities:** Special events such as festivals and fairs proposed for Rural Resource lands shall only be permitted when impacts such as traffic, litter, trespass, and sanitation are mitigated.

## Mineral Resource Overlay (MRO)

Goal 4D Conserve mineral resource lands of long-term commercial significance where mining and processing activities are economically and environmentally feasible and where conflicts with other land uses can be minimized.

Skagit County supports environmentally responsible and safe mineral resource extraction and processing activities. Mineral resource lands where mining and processing activities are economically and environmentally feasible and where conflicts with other land uses can be minimized are to be identified and designated as a Mineral Resource Overlay (MRO) to conserve mineral resource lands of long-term commercial significance. Because mineral extraction sites can take 20 to 40 years or longer to excavate, identifying and protecting opportunities for mineral extraction operations requires a long-term planning horizon.



4: Natural Resource Lands

### Preface

- 1 Contents
- 2 Land Use
- 3 Rural
- 4 Natural Resource Lands
- 5 Environment
- 6 Shoreline
- 7 Housing
- 8 Transportation
- 9 Utilities
- 10 Capital Facilities
- 11 Economic

  Development
- 12 Climate and Resiliency
- 13 Implementation

Appendices

113

Extraction and processing of construction material such as sand and gravel make up most of the mining activity in Skagit County, although there is significant hard-rock mining and processing of such resources as olivine, various other "green rock," and limestone. Protection of these mineral resources from competing land uses ensures the availability of basic building materials, and helps to reduce costs, as producers would otherwise be forced to transport low value, high volume commodities over long distances.

The potential for mining without adverse impacts is greatest in relatively undeveloped areas. Valuable and non-replaceable resources in these areas are preserved, to the extent possible, by indicating that mining will be the preferred land use for these areas, and by establishing guidelines for adjacent land uses that will help reduce potential conflicts with mining. Extractive industries can conflict with residential uses in several ways, including potential noise, dust and hazards from blasting, rock crushing and heavy truck traffic. Therefore, it is important to establish firm policies and regulations to protect public health and safety, while also preserving a valuable part of Skagit County's economy, now and into the future.

Concerns and issues related to mining activities in riverine areas are addressed in the Skagit County Shoreline Management Master Program. Concerns and issues related to metal mining are addressed at the state level. The Washington State Department of Natural Resources and the Washington State Department of Ecology have previously codified the Washington State metal mining law. This element proposes not to allow chemical leach mining in Skagit County until state laws are enacted to allow such activities.

Goal 4D-1 Designate and map long-term commercially significant mineral resource lands as an overlay to the Comprehensive Plan Map. In classifying, designating and de-designating mineral resource lands, counties and cities must conduct a comprehensive countywide analysis consistent with WAC 365-190-040(10), with the exception of owner-initiated requests for designation. The County should not review mineral resource lands designations solely on a parcel-by-parcel basis. The County may de-designate mineral resource lands without a comprehensive countywide analysis if mining operations have ceased and the site reclaimed.

policy 4D-1.1 Mineral Resource Designation Criteria: Designate Mineral Resource Overlay based on geologic, environmental and economic factors, existing land uses, land ownership, surrounding parcel sizes, and additional criteria specified in this element and in the Minimum Guidelines to Classify Mineral Lands in WAC 365-



4: Natural Resource Lands

### Preface

- 1 Contents
- 2 Land Use
- 3 Rural
- 4 Natural Resource Lands
- 5 Environment
- 6 Shoreline
- 7 Housing
- 8 Transportation
- 9 Utilities
- 10 Capital Facilities
- 11 Economic

  Development
- 12 Climate and Resiliency
- 13 Implementation

**Appendices** 

114

190-070. Designating mineral resources of long-term commercial significance is not limited by a projection of need. Like agricultural and forest lands, mineral resources are protected for the long-term. The following first tier of criteria relies primarily on geologic information to identify commercially significant mineral resource lands and shall be considered when designating Mineral Resource Overlay areas.

- (a) Marketability. Lands containing minerals that are minable, recoverable, and are historically, and therefore anticipated to be, commercially traded are considered marketable.
- (b) Minimum Threshold Volume. Construction materials (sand and gravel) and quarry rock are considered for mining when the estimated volume is such that establishing, maintaining and reclaiming the mine would be practical. For the minerals below, minimum threshold volumes are relatively constant compared to market values and are used in the mining industry as predictors of commercial significance. The application of these criteria is approximate using the estimated area and depth of the identified resource.
  - (i) Construction materials: A minimum threshold volume of 1,000,000 cubic yards shall be used to identify commercially significant deposits of sand, gravel, and pit run rock, capable of being used in construction, that normally requiring minimal processing (commonly washing and grading).
  - (ii) Quarry rock: A Minimum Threshold Volume of 1,000,000 cubic yards shall be used to identify commercially significant deposits of quarry rock products, such as shot rock meeting all strength and durability specifications of the Washington State Department of Transportation's 2004 Standard Specifications for Road, Bridge and Municipal Construction (or later editions).
- (c) Minimum Threshold Value. All other mineral resources shall use a minimum threshold value to identify commercially significant mineral resource deposits. The values in 2000 equivalent dollars shall be met or exceeded. Threshold value is the projected value (gross selling price) of the first marketable product from an individual mineral deposit, upon completion of



4: Natural Resource Lands

Goals and Policies
 Goals and Policies
 Goals
 G

### Preface

- 1 Contents
- 2 Land Use
- 3 Rural
- 4 Natural Resource Lands
- 5 Environment
- 6 Shoreline
- 7 Housing
- 8 Transportation
- 9 Utilities
- 10 Capital Facilities
- 11 Economic

  Development
- 12 Climate and Resiliency
- 13 Implementation

Appendices

115

the extraction and any required mineral separation and processing. The threshold values are intended to indicate in a general way the approximate minimum size of a mineral deposit that will be considered significant for designation. The values are not intended, nor in practice could they be, for use as precise threshold values.

- (i) Industrial and Chemical Mineral Materials: Minimum Value \$1,000,000. Non-metallic mineral materials, such as building and dimension stone, limestone, or specialty sands, which normally receive extensive processing.
- (ii) Metallic and Rare Minerals: Minimum Value \$500,000. Metallic elements and minerals, gemstones, and minerals that possess special properties valuable to science or industry, including dunite and other olivine-rich rock.
- (iii) Non-fluid Mineral Fuels: Minimum Value \$1,000,000. Non-hydrothermal mineral fuels occurring in sedimentary rocks such as coal bed methane, bituminous coal, lignite, peat, organic shale, tar sand, uranium and thorium.
- policy 4D-1.2 **Standards for Geologic Information:** Adequate information for the purpose of designating areas within the Mineral Resource Overlay shall consist of, but not be limited to, site-specific information prepared by a licensed geologist, U.S. geological survey maps, and/or information on file with the Washington Department of Natural Resources.
- policy 4D-1.3 Mineral Resource Designation Considerations: All lands meeting the criteria in Policy 4D-1.1 shall be further reviewed considering the following additional criteria. Certain limited pre-existing designated MRO lands that may not meet the criteria below may retain their MRO status to address unique economic circumstances or access-to-market.
  - (a) General land use patterns in the area;
    - (i) Designate MRO only on lands designated as Industrial Forest, Secondary Forest, or Rural Resource.



4: Natural Resource Lands

### Preface

- 1 Contents
- 2 Land Use
- 3 Rural
- 4 Natural Resource Lands
- 5 Environment
- 6 Shoreline
- 7 Housing
- 8 Transportation
- 9 Utilities
- 10 Capital Facilities
- 11 Economic

  Development
- 12 Climate and Resiliency
- 13 Implementation

Appendices

- (ii) Designate MRO lands outside National Park Service lands, National Forest Service lands, Wild and Scenic corridors, Agricultural Resource lands, and Open Space of Regional/Statewide Importance.
- (iii) Residential gross densities for land designated as MRO shall be no greater than 1 residential dwelling unit per 10 acres.
- (iv) The preferred land uses adjacent to designated mining sites are open space, forestry, or industrial uses.
- (b) Surrounding parcel sizes and surrounding land uses. Designate MRO lands in areas with surrounding land uses that have a maximum designated density of 1 residence per 10 acres. Appropriate surrounding land use zoning for MRO lands include: Industrial Forest, Secondary Forest, Rural Resource, Rural Reserve, Natural Resource Industrial and other industrial uses;
- (c) Availability of public roads and other public services. Although mining within one to two miles of public roads is preferred, designation of mineral resources beyond this range may be necessary to preserve resources for future use;
- (d) Division or zoning for urban or small lots. Designate MRO areas ¼ mile away from Rural Villages, Rural Intermediate, and Urban Growth Areas, except in limited cases where pre-existing mineral extraction areas may be retained to address unique economic circumstances or proximity-to-market.

  Conservation and Reserve Developments are acceptable on and within ¼ mile of MROs, provided that the allowed density (with or without a density bonus) does not exceed 1 dwelling unit per 10 acres.
- (e) Accessibility and/or distance from point of use. Although mining is preferred within two hours driving distance from incorporated cities or other points of use, designation of mineral resources beyond this range may be necessary to preserve resources for future use;
- (f) Physical and topographic characteristics of the site or area do not preclude mining;
- (g) Depth of the resource or its overburden does not preclude mining;



4: Natural Resource Lands

### Preface

- 1 Contents
- 2 Land Use
- 3 Rural
- 4 Natural Resource Lands
- 5 Environment
- 6 Shoreline
- 7 Housing
- 8 Transportation
- 9 Utilities
- 10 Capital Facilities
- 11 Economic

  Development
- 12 Climate and Resiliency
- 13 Implementation

**Appendices** 

- (h) Physical properties (such as strength or durability) and quality of resource (such as the percentage of fines in the resource) is sufficient to be marketable;
- (i) Life of the resource is sufficient to be marketable;
- (j) Resource availability in the region. All mineral resources of long-term commercial significance are designated. This helps to ensure that resources are available, and local industry can be responsive to future demand; and
- (k) Policies and regulations are in place to mitigate the potential effects of sediments and pollutants on public drinking water.
- Mineral Resource Overlay Density Policies: Residential gross densities on or within ¼ mile of a Mineral Resource Overlay shall be no greater than 1 residential dwelling unit per 10 acres. New subdivisions with densities greater than 1 unit per 10 acres may be permitted only if the additional development rights can be transferred to and clustered on that portion of the same property lying outside of ¼ mile from the MRO, consistent with the Conservation and Reserve Development (CaRD) land division regulations.

## **Guiding Principles: Mineral Resource Overlay**

Maintain and enhance conservation of long-term commercially significant mineral resource lands so that use of, and access to these lands is not precluded by conflicting land uses through the designation of a Mineral Resource Overlay. These principles shall guide Skagit County's actions to:

- Maintain and enhance conservation of long-term commercially significant mineral resource lands.
- Maximize compatibility between mineral extraction operations and other land uses.
- Reduce conflicts between mining operations and adjacent land uses so that access to mineral lands is not precluded by conflicting land uses; and
- Promote the economic and regulatory stability of the mining industry.



4: Natural Resource Lands

### Preface

- 1 Contents
- 2 Land Use
- 3 Rural
- 4 Natural Resource Lands
- 5 Environment
- 6 Shoreline
- 7 Housing
- 8 Transportation
- 9 Utilities
- 10 Capital Facilities
- 11 Economic

  Development
- 12 Climate and Resiliency
- 13 Implementation

Appendices

118

### **Conserve Mineral Resource Lands**

- Goal 4D-2 Protect and conserve mineral resource lands of long-term commercial significance.
- policy 4D-2.1 **Designate Mineral Resource Overlay:** Areas meeting the criteria for mineral lands of long-term commercial significance shall be identified as Mineral Resource Overlay on the Comprehensive Plan Land Use and Zoning Map.
- Allowable Mineral Extraction Activities: Activities associated with mineral extraction operations are those activities that further develop the base product of the mineral being extracted. Examples of these activities include washing, crushing, asphalt plants, and concrete batch plants. Associated activities shall be allowed as a hearing examiner special use within the Mineral Resource Overlay or in areas designated Natural Resource Industrial NRI. Those associated activities must meet the requirements of the Special Use Permit specific to those areas and must be listed as permitted uses in those Districts. Temporary activities associated with construction projects may be permitted as part of the related construction permit review and may be conditioned as necessary to address applicable mining regulations.
- Natural Resource Lands Information Clearinghouse: Establish a Natural Resource Information Clearinghouse to collect and disseminate information to benefit long-term productive management of natural resource lands, including mineral resource areas. Functions of the Natural Resource Lands Clearinghouse are described under Goal F of this Element, but should include: information on mining practices, reclamation, promotion of mining products, and public awareness, and education regarding mining activities.

## **Reduce Land Use Conflicts**

- Goal 4D-3 Discourage incompatibility and reduce conflicts between mineral extraction operations and other land uses.
- policy 4D-3.1 **Exclusive Mineral Resource Overlay:** The Mineral Resource Overlay adds additional uses and related requirements to the Industrial Forest, Secondary Forest, Rural Resource, and Natural Resource Industrial districts of the



4: Natural Resource Lands

### Preface

- 1 Contents
- 2 Land Use
- 3 Rural
- 4 Natural Resource Lands
- 5 Environment
- 6 Shoreline
- 7 Housing
- 8 Transportation
- 9 Utilities
- 10 Capital Facilities
- 11 Economic

  Development
- 12 Climate and Resiliency
- 13 Implementation

**Appendices** 

Comprehensive Plan/Zoning Map. New mining is limited to the MRO, subject to applicable permits. However, pre-existing, permitted mining operations outside the Mineral Resource Overlay may operate subject to the terms of the existing approval(s). Such operations may expand beyond the scope of the original permit but within the existing parcel provided that they receive a mining special-use permit.

- policy 4D-3.2 **Right to Manage Mineral Resource Lands:** The provisions of Right-to-Manage Natural Resource Lands shall apply to all lands designated Mineral Resource Overlay (MRO) to protect mineral resource landowner rights to manage their lands for mining uses.
- policy 4D-3.3 **Deed Restrictions:** All real estate transactions involving residential development on or within one-quarter (1/4) mile of mineral resource lands shall contain recorded documentation of the residential owners' acknowledgment of the mineral extraction activities and receipt of the Right-to-Manage Natural Resource Lands information.
- policy 4D-3.4 **Development Regulations:** Development regulations for the Mineral Resource Overlay shall identify permitted uses in MRO lands.
- policy 4D-3.5 **Siting Adjacent Residential Development:** New residential development adjacent to a designated Mineral Resource Overlay should be sited to help minimize potential conflicts between residences and mining operations.
- policy 4D-3.6 Mining Site Buffer Standards: Mining buffer standards shall maintain the purpose and functions of mineral resource lands. These standards shall require equivalent buffers on mining sites and on adjacent properties with the exception of mines adjacent to mines. Excavation shall not occur within the buffer of any mine except during reclamation and on mines adjacent to mines. Storage of topsoil and excavation associated with reclamation area may be allowed in buffers.
- policy 4D-3.7 **Mining Activities Buffer Standards:** Buffers and setbacks should be provided for all activities associated with mineral extraction operations in addition to those required for mineral resource areas.



4: Natural Resource Lands

### Preface

- 1 Contents
- 2 Land Use
- 3 Rural
- 4 Natural Resource Lands
- 5 Environment
- 6 Shoreline
- 7 Housing
- 8 Transportation
- 9 Utilities
- 10 Capital Facilities
- 11 Economic

  Development
- 12 Climate and Resiliency
- 13 Implementation

Appendices

120

## **Effective Regulatory Environment**

- Goal 4D-4 Coordinate and implement administrative procedures that encourage consistency among permitting jurisdictions and simplify permitting procedures for the applicants and Skagit County.
- policy 4D-4.1 Coordinate State and Local Regulations: Development regulations for mineral resource lands in the county shall be consistent with applicable Washington State mining regulations and Department of Natural Resources rules. Overlap in the regulatory authority between Skagit County and the DNR may occur to ensure public health and safety in matters not under the DNR's jurisdiction.
- policy 4D-4.2 Improve Local Permit Process: Consider a process to allow certain mining operations by administrative special-use permit, if certain defined criteria are met. Such a process should include a requirement to upgrade the level of review to a hearing examiner special-use permit, if information relating to potential adverse environmental impacts or other factors warrant additional public review. Also establish criteria for appeal and public notification requirements.

## **Safe Operations**

- Goal 4D-5 Ensure safety and minimize off site disturbances associated with operating equipment, noise, dust, glare, vibrations and truck traffic.
- policy 4D-5.1 **Noise Impacts:** Sound levels, as measured on properties adjacent to the mining site, shall conform to the provisions of WAC Section 173-60-040, Maximum Permissible Environmental Noise Levels.
- policy 4D-5.2 **Traffic Impacts:** Potential effects of truck traffic from mining operations shall be reviewed as part of the permitting process.
- Resource Overlay Areas shall be designed to sustain the necessary traffic for mineral extraction operations. Existing roads and bridges shall be improved as needed as each new extraction operation is developed. Cost sharing for the improvement of roads and bridges shall be negotiated between the permitting authorities and the applicant.



4: Natural Resource Lands

### Preface

- 1 Contents
- 2 Land Use
- 3 Rural
- 4 Natural Resource Lands
- 5 Environment
- 6 Shoreline
- 7 Housing
- 8 Transportation
- 9 Utilities
- 10 Capital Facilities
- 11 Economic

  Development
- 12 Climate and Resiliency
- 13 Implementation

Appendices

121

- policy 4D-5.4 **Operation Hours:** Standards for hours of operations, appropriate for the underlying land-use designation, shall be established for mineral extraction operations. In determining appropriate hours of operation, consider traffic impacts and requirements, nearby uses, and noise impacts. Project-specific circumstances that demand non-standard or 'off-peak' hours may also be considered.
- policy 4D-5.5 **Blasting Timing:** Vibrations from blasting operations and underground blasts causing noticeable vibrations shall be limited to daylight hours when adjacent to residential areas. Blasts should be scheduled for regular and predictable times except in the case of emergencies. Blasting shall be conducted in accordance with the state permit.
- policy 4D-5.6 **Noise and Blasting Mitigation:** Site-specific studies shall be conducted to determine appropriate mitigation or noise and blasting for new operations and expansion areas of existing operations. Standards shall be maintained to implement existing and accepted methods by which vibrations and noise shall be measured and appropriate mitigation established to alleviate incompatibilities.
- policy 4D-5.7 **Pre-Existing Mining Operations:** Pre-existing, legally operating commercial mining operations outside the Mineral Resource Overlay may continue to operate subject to the terms of the existing approval(s). Such operations may expand beyond the scope of the original approval and within the existing parcel boundary provided that they receive a mining special-use permit.
- policy 4D-5.8 **Chemical Leach Mining:** Chemical leach mining shall not be allowed until State laws are enacted which address their impacts.

## **Water Quality**

- Goal 4D-6 Ensure that water quality protection standards associated with mining operations comply with best management practices.
- policy 4D-6.1 **Reclamation Plan:** Support the Washington Department of Natural Resources (DNR) requirement that reclamation plans specify how overburden and spoil material is to be handled and placed in a manner which will control erosion, dust,



4: Natural Resource Lands

### Preface

- 1 Contents
- 2 Land Use
- 3 Rural
- 4 Natural Resource Lands
- 5 Environment
- 6 Shoreline
- 7 Housing
- 8 Transportation
- 9 Utilities
- 10 Capital Facilities
- 11 Economic

  Development
- 12 Climate and Resiliency
- 13 Implementation

Appendices

sedimentation or leaching of material and hazardous substances into surface or ground waters.

- policy 4D-6.2 **Storage Ponds:** Storage pond systems for holding mineral processing waters should be designed to preclude untreated discharge as required by federal and state laws.
- policy 4D-6.3 **Erosion Prevention:** The flow of natural or process runoff from mineral extraction sites shall be dispersed or regulated such that soil erosion on receiving lands is prevented. Natural runoff includes: Any water that runs on disturbed ground, including stormwater and 'process water' that flows through operation.
- policy 4D-6.4 Aquifer Barriers: Surface mining shall be vertically limited to only one aquifer unless specifically approved by the Washington State Department of Ecology. Hydrological barriers separating aquifers shall not otherwise be destroyed.
- policy 4D-6.5 Aquifer Reclamation: Reclamation of disturbed aquifers shall be in accordance with federal, state and local law. Disturbed aquifers should be reclaimed as ponds or lakes. On-site material is preferred where an aquifer has been breached.
- policy 4D-6.6 Aquifer Protection: Activities related to mineral extraction and processing operations in the vicinity of open aquifers must provide safeguards including containment, to prevent contamination to the open aquifer.
- policy 4D-6.7 **Grading Adjacent to Water Bodies:** Post-mining slopes in an aquifer shall be reclaimed at a grade that allows for easy access in and out of ponds and lakes.
- policy 4D-6.8 **Groundwater Study:** Before a new sand and gravel mine is permitted, the area ground water shall be characterized by a licensed geologist, hydrogeologist or engineer.
- policy 4D-6.9 **Aquifer Monitoring:** Where a proposed mine will breach an aquifer, monitoring shall be established to measure the impact of the mining activity on water quality and supply to wells relying on the aquifer to be breached.



# Comprehensive Plan 2025-2045

4: Natural Resource Lands

### Preface

- 1 Contents
- 2 Land Use
- 3 Rural
- 4 Natural Resource Lands
- 5 Environment
- 6 Shoreline
- 7 Housing
- 8 Transportation
- 9 Utilities
- 10 Capital Facilities
- 11 Economic

  Development
- 12 Climate and Resiliency
- 13 Implementation

**Appendices** 

### **Public Lands**

Goal 4D-7 Recognize and identify scientific resource sites as educational and recreational opportunities.

policy 4D-7.1 **Preserve Scientific Resource Sites:** On public lands, scientific resource sites shall be protected and preserved for educational and scientific use when possible. Examples of such sites may include unique or rare occurrences of rocks, minerals, or fossils that are of outstanding scientific significance.

policy 4D-7.2 **Recreational Interests:** When feasible, access to local recreational activities, such as fishing, boating, hiking, and camping shall be preserved.

## Right to Manage Natural Resource Lands

## Goal 4E Right to Manage Natural Resource Lands.

Natural resource management operations are frequently the subjects of nuisance complaints and on occasion have been forced to cease or curtail operations. Such nuisance complaints discourage investments in natural resource land improvements to the detriment of adjacent natural resource land uses and the economic viability of the county's natural resource land industry as a whole.

Right-to-Manage Natural Resource Lands policies are intended to promote mutual understanding and good neighbor relationships between natural resource lands and non-natural resource land property owners. This starts by advising purchasers and users of property adjacent to or near natural resource land management operations of the inherent potential difficulties associated with living on or near natural resource lands. These may include, but are not limited to, hours of operation, the use and spraying of chemicals, pruning, harvesting, and mining activities, which occasionally generate traffic, dust, smoke, noise, and odor. Through mandatory disclosures purchasers and users will be better prepared to understand and accept the consequences of living near natural resource lands and operations.



4: Natural Resource Lands

### Preface

- 1 Contents
- 2 Land Use
- 3 Rural
- 4 Natural Resource Lands
- 5 Environment
- 6 Shoreline
- 7 Housing
- 8 Transportation
- 9 Utilities
- 10 Capital Facilities
- 11 Economic

  Development
- 12 Climate and Resiliency
- 13 Implementation

Appendices

124

## **Guiding Principles: Right to Manage Natural Resource Lands Policies**

Ensure that the uses of lands adjacent to natural resource lands do not interfere with the continued use, in the accustomed manner, for farming, forestry, mining, and related uses.

Provide to Skagit County residents notification of the County's recognition and support of the right to manage natural resource lands.

Reduce the loss to Skagit County of its natural resource lands by limiting and defining the circumstances under which natural resource lands management operations may be considered a nuisance.

## Right to Manage Natural Resource Lands Notification

- Goal 4E-1 Provide notice, through a disclosure statement, of the potential incompatibilities, inconveniences and discomforts, which may arise from natural resource land management activities.
- policy 4E-1.1 **Right to Manage Natural Resource Lands Regulations** shall be implemented that limit and define the circumstances under which natural resource lands management operations may be considered a nuisance. Such regulations shall not limit the right to manage natural resource lands operations when such operations are conducted or maintained for commercial purposes, and in a manner consistent with current best management practices.
- policy 4E-1.2 **Right to Manage Natural Resource Lands Disclosure Statements:** Right-to-manage natural resource lands regulations shall set forth a disclosure statement, and under what circumstances and to whom such a disclosure statement shall be disseminated. The disclosure statement shall inform land owners of the potential incompatibilities, inconveniences, and discomforts which may arise from natural resource land management activities.
- policy 4E-1.3 **Recording with Property Deed:** A standard disclosure form shall be recorded with deeds for all real estate transactions involving development on or within one-quarter (1/4) mile of Natural Resource Lands. The disclosure form shall include recorded documentation of the residential owners' acknowledgment of the



4: Natural Resource Lands

### Preface

- 1 Contents
- 2 Land Use
- 3 Rural
- 4 Natural Resource Lands
- 5 Environment
- 6 Shoreline
- 7 Housing
- 8 Transportation
- 9 Utilities
- 10 Capital Facilities
- 11 Economic

  Development
- 12 Climate and Resiliency
- 13 Implementation

**Appendices** 

125

potential natural resource management activities and receipt of the Right-to-Manage Natural Resource Lands information.

## Natural Resource Lands Information Clearinghouse

Goal 4F Natural Resource Lands Information Clearinghouse.

Skagit County operates a number of programs for the preservation of natural resource lands and related economic activities. The following goals and policies articulate ways in which these programs can be organized into a clearinghouse function to provide information relating to research, services, and education that are needed to achieve natural resource lands management goals and objectives.

- Goal 4F-1 Develop a Natural Resource Lands Information Clearinghouse to collect and disseminate information to benefit conservation and management of natural resource lands.
- policy 4F-1.1 Clearinghouse Team: The Natural Resource Lands Information Clearinghouse work program may involve the Farmland Legacy Program, Agricultural Advisory Board, Forestry Advisory Board, representatives from Mineral Resource Overlay and Rural Resource land owners, and other interested contributors.
- policy 4F-1.2 The Clearinghouse work program should include: conducting coordinated research, monitoring, training, marketing, education and funding activities related to:
  - (a) Agricultural land conservation and sustainable agricultural practices, and promoting and marketing Skagit County farm products.
  - (b) Forest land conservation, sustainable forest practices, developing and promoting diverse forestry products.
  - (c) Rural Resource land element, defining natural resource activities on Rural Resource lands, and assessing economic viability of natural resource production on Rural Resource lands.
  - (d) Mineral resource development, safe mining practices, reclamation planning and execution, diversification and promotion of mineral resource products.



4: Natural Resource Lands

### Preface

- 1 Contents
- 2 Land Use
- 3 Rural
- 4 Natural Resource Lands
- 5 Environment
- 6 Shoreline
- 7 Housing
- 8 Transportation
- 9 Utilities
- 10 Capital Facilities
- 11 Economic

  Development
- 12 Climate and Resiliency
- 13 Implementation

**Appendices** 

- (e) Implementing the Right-to Manage Natural Resource Lands goals and policies and ordinances.
- (f) Promoting public awareness of natural resource land values and challenges.
- (g) Promoting educational programs in public schools that emphasize the contributions of natural resource lands to the county, and the need to protect these valuable lands.
- policy 4F-1.3 Maintain a database management system to provide current information on natural resource land uses and activities, soils, conversions, and other quantifiable factors for the purpose of monitoring and conserving natural resource lands.
- policy 4F-1.4 Identify and map, where known, those parcels of land that, although designated as a Natural Resource Land, are not available for productive resource use because of some easement, covenant, or other restriction that converts the primary use of such land to the preservation of habitat, open space, or some other non-resource-land use. This information should contribute to a more accurate assessment of the natural resource land base available for agriculture, forestry or mining uses.



# Comprehensive Plan

2025-2045

5: Environmen

#### Preface

- 1 Contents
- 2 Land Use
- 3 Rural
- 4 Natural Resource Lands
- 5 Environment
- 6 Shoreline
- 7 Housing
- 8 Transportation
- 9 Utilities
- 10 Capital Facilities
- 11 Economic

  Development
- 12 Climate and Resiliency
- 13 Implementation

**Appendices** 

127

# 5 Environment

Introduction	145
Shoreline Master Program (SMP)	147
Natural Hazards Mitigation Plan	147
Regional Water Resource Plans	148
Air Quality	149
Climate Change	149
GMA Mandate	149
Goals and Policies	151
Types of Critical Areas	151
Critical Areas	152
Classification and Designation of Critical Areas	153
Education	156
Incentives	156
Intergovernmental Coordination / Cooperation	157

## Introduction

The Environment Element provides the policy basis for the protection and regulation of critical areas as required by the GMA. Growth management, natural resource land conservation, and critical areas protection are interwoven in the framework intended to eliminate or minimize sprawl and the loss of environmental resources as well as to protect persons and property from unsafe conditions and sustain the quality of life. It is more costly to remedy the loss of critical areas than to conserve and protect them from loss or degradation. The inherent economic, social, and cultural values of critical areas should be considered in the development of strategies designed to conserve and protect lands.

In recognition of these common concerns, classification, and designation of critical areas is intended to preclude land uses and developments that are incompatible with critical areas. There



5: Environmen

♦ Introduction ♦

### Preface

- 1 Contents
- 2 Land Use
- 3 Rural
- 4 Natural Resource Lands
- 5 Environment
- 6 Shoreline
- 7 Housing
- 8 Transportation
- 9 Utilities
- 10 Capital Facilities
- 11 Economic

  Development
- 12 Climate and Resiliency
- 13 Implementation

**Appendices** 

128

are qualitative differences between and among critical areas. Not all areas and ecosystems are critical for the same reasons. Some are critical because of the hazard they present to public health and safety, some because of the values they represent to the public welfare. In some cases, the risk posed to the public by use or development of a critical area can be mitigated or reduced by engineering or design; in other cases that risk cannot be effectively reduced except by avoidance of the critical area. Hence, classification and designation of critical areas is intended to recognize the differences between these areas, and to provide appropriate regulatory and non-regulatory actions.

Preparing development regulations that preclude uses and development incompatible with critical areas does not mean a prohibition of all uses or development. Rather, it means governing changes in land uses, new activities, or development that could adversely affect critical areas. For each type of critical area, the classification system and associated development regulations should prohibit inappropriate uses and provide a basis for the review and approval of other uses and activities in keeping with these goals and policies.

Critical areas designations overlay other land use designations. Best management practices should be utilized where critical areas are designated. Future operations or expansion of existing operations should be done in consideration of protecting critical areas or reducing risks to public health, safety, and welfare.

There is a clear, positive association between strong environmental policies and a strong economy. It is the County's intent to enforce environmental policies that will conserve the natural environment and support appropriate growth and economic development.

The basis for the goals and policies is a complicated and overlapping web of federal and state laws. The GMA mandate is the umbrella through which this regulatory web is applied to the County. The GMA requires that local plans and regulations use *best available science* in establishing how they manage growth and development while protecting people, facilities, and natural environmental features from harm. An analysis of the applicable science meeting the GMA mandate is currently being prepared in order to support the Comprehensive Plan policies and the associated development regulations for wetlands, aquifer recharge areas, fish and wildlife habitat conservation areas, geologically hazardous areas, and frequently flooded areas.

Skagit County's agriculture, forestry, fisheries, tourism, and outdoor recreation assets are unparalleled in providing a holistic set of opportunities for sustaining the quality of life. Environmental protection and a strong economy have many direct linkages. It is the County's intent to maintain environmental policies that will conserve natural resources and responsibly



5: Environment

♦ Shoreline Master Program (SMP)

### Preface

- 1 Contents
- 2 Land Use
- 3 Rural
- 4 Natural Resource Lands
- 5 Environment
- 6 Shoreline
- 7 Housing
- 8 Transportation
- 9 Utilities
- 10 Capital Facilities
- 11 Economic

  Development
- 12 Climate and Resiliency
- 13 Implementation

**Appendices** 

129

support population growth and economic development while at the same time protecting the environment and keeping people from harm's way.

Since these objectives are so interwoven, the Comprehensive Plan includes references to environmental protection in many of the elements. For example, drainage of surface water in agricultural areas is critical to farming operations, but also affects habitat conditions and flood controls. And, the location and sizing of UGAs is complicated by the historic locations of cities and towns which were first sited in flood prone areas. Consequently, the goals and policies for critical areas in the Environment Element relate closely to many other adopted plans, policies and regulations. The following is intended to highlight some of these important relationships.

## Shoreline Master Program (SMP)

As part of the 2026 Comprehensive Plan Update, Skagit County is updating its Shoreline Management Program, in compliance with recent changes to the rules and guidelines for the state Shoreline Management Act. The new Shoreline Management Program includes goals and policies for shoreline protection, and updated shoreline development regulations in the County's Unified Development Code (SCC Title 14). GMA policies and regulations will be comparatively reviewed to shoreline policies and regulations.

## Natural Hazards Mitigation Plan

In 2014, Skagit County, the cities and towns, the Upper Skagit Indian Tribe, the Swinomish Indian Tribal Community, and the Samish Indian Nation adopted an updated countywide plan for addressing natural hazards such as avalanches, droughts, earthquakes, fires, floods, tsunamis, severe storms, and volcanic events. The Plan was approved by the Federal Emergency Management Agency on March 4, 2014. The basis for this planning is federal legislation in the Disaster Mitigation Act of 2000 that establishes the means for states and local governments to anticipate and reduce the impacts of disasters caused by natural hazards. This plan includes vulnerability assessments of the jurisdictions' exposure to the hazards and their capacities and proposed strategies for mitigation. The Skagit Plan provides the jurisdictions with opportunities for future federal funding to implement the strategies and reduce the exposure to hazards. It must be evaluated each year and updated every 5 years.

The adopted Natural Hazards Mitigation Plan (2014) includes goals and policies from the Comprehensive Plan (2007) and building code references. It proposes strategies for earthquake,



5: Environment

♣ Regional Water Resource Plans

### Preface

- 1 Contents
- 2 Land Use
- 3 Rural
- 4 Natural Resource Lands
- 5 Environment
- 6 Shoreline
- 7 Housing
- 8 Transportation
- 9 Utilities
- 10 Capital Facilities
- 11 Economic

  Development
- 12 Climate and Resiliency
- 13 Implementation

**Appendices** 

130

fire and flooding hazard mitigation including facility improvements that could be incorporated into the Capital Facilities Element, and others that relate to policies. For example the Hazard Mitigation Plan suggests implementing the Firewise public education program, a policy reflected in the Natural Resource Element and elsewhere in the Comprehensive Plan. The Comprehensive Plan has identified additional fire prevention planning as a priority for the rural portions of the County as well. Skagit County's Emergency Management Department has addressed tsunami responses; tsunamis are considered to be a low risk based on the Natural Hazards Mitigation Plan.

Another strategy suggests enacting additional regulations to restrict future residential and non-agricultural construction in the 100-year floodplain. The County's Flood Damage Prevention Ordinance (2011) has taken important steps in this direction, and the County may make other amendments as appropriate based on Federal Emergency Management Agency and other agency input. The County's Critical Areas Ordinance implements regulations based on "best available science" for wetlands, aquifer recharge areas, geologically hazardous areas, fish and wildlife habitat conservation areas, and frequently flooded areas.

## Regional Water Resource Plans

Other programs that produce plans, policies and strategies related to the environment include Watershed Planning based on Water Resource Inventory Areas (WRIAs). This planning effort is sponsored by the state Department of Ecology and involves inter-jurisdictional watershed planning to address water quantity, with the option to address habitat and water quality. In addition, in-stream flows are regulated by the Department of Ecology and affect the amount of groundwater available for future domestic, municipal, commercial/industrial, agricultural uses. In 2001, Ecology adopted the Skagit River Basin Instream Resources Protection Program Rule (WAC 173-503). Water and sewage rules are regulated by the Skagit County and State Departments of Health and Ecology. Aquifer recharge areas are addressed through the goals and policies in the Comprehensive Plan and subsequent development regulations found in the Unified Development Code. Flood control and flood plain management is a responsibility of the U.S. Army Corps of Engineers, the Federal Emergency Management Agency, and the Department of Ecology as well as local jurisdictions. Habitat protection requirements within the floodplain have become more stringent since the publication of the Biological Opinion by the National Marine Fisheries Service (NMFS) relating to FEMA's National Flood Insurance Program.



5: Environment

♦ Air Quality
♦

### Preface

- 1 Contents
- 2 Land Use
- 3 Rural
- 4 Natural Resource Lands
- 5 Environment
- 6 Shoreline
- 7 Housing
- 8 Transportation
- 9 Utilities
- 10 Capital Facilities
- 11 Economic

  Development
- 12 Climate and Resiliency
- 13 Implementation

**Appendices** 

131

## Air Quality

Although not identified as a critical area under the Growth Management Act, air quality is a crucial component of a healthy environment. The livability of Skagit County is dependent upon good air quality, which is affected by the interrelationship of land use and the activities of people, industries, and natural resource enterprises.

Skagit County seeks to maintain a high level of air quality by working cooperatively with the Northwest Clean Air Agency to minimize individual and industrial impacts on air quality. The County will work with Northwest Clean Air Agency to minimize public exposure to airborne pollutants and nuisance odors by assuring regulatory accountability. Skagit County will accomplish this by supporting transportation policies that reduce air pollution; encouraging alternatives to outdoor burning; promoting environmentally sound heating methods; and ensuring that industrial growth utilizes environmentally sound processes.

## Goals and Policies

## Types of Critical Areas

The GMA requires local governments to designate and protect critical areas including wetlands, aquifer recharge areas, frequently flooded areas, geologically hazardous areas, and fish and wildlife habitat conservation areas. Further, GMA requires counties and cities to develop policies and regulations that are based on "best available science"

## Wetlands

Wetlands are fragile ecosystems that serve a number of important beneficial functions. Wetlands assist in the reduction of erosion, siltation, flooding, ground and surface water pollution, and provide wildlife, plant, and fisheries habitats. Wetlands destruction or impairment may result in increased public and private costs or property losses.

## Aquifer Recharge Areas

Potable water is an essential life-sustaining element. Skagit County's potable water comes from groundwater and surface water. Once the source of potable water is contaminated, it is difficult, costly, and sometimes impossible to clean up. Preventing contamination is necessary to avoid exorbitant costs, hardships, and potential physical harm to people.



5. Environment

### Preface

- 1 Contents
- 2 Land Use
- 3 Rural
- 4 Natural Resource Lands
- 5 Environment
- 6 Shoreline
- 7 Housing
- 8 Transportation
- 9 Utilities
- 10 Capital Facilities
- 11 Economic

  Development
- 12 Climate and Resiliency
- 13 Implementation

**Appendices** 

132

## Frequently Flooded Areas

Flood hazard areas and other areas subject to flooding perform hydrologic functions and may present a risk to persons or property.

## Geologically Hazardous Areas

Geologically hazardous areas include areas susceptible to the effects of erosion, sliding, earthquake, or other geologic events. They pose a threat to the health and safety of citizens when incompatible residential, commercial, industrial, or infrastructure development is sited in areas of a hazard.

### Fish and Wildlife Habitat Conservation Areas

Fish and wildlife habitat conservation means maintaining species in suitable habitats within their natural geographic distribution through cooperative and coordinated land use planning beyond political boundaries.

## **Critical Areas**

## Goal 5A

Preserve and protect wetlands to maintain no net loss of wetland functions and values..

Encourage the voluntary restoration and enhancement of lost or degraded wetlands.

Protect critical aquifer recharge areas, and well-head areas, ground and surface water quality and quantity for supplying all needs within Skagit County, including potable water for human use and groundwater support for base stream flows.

Protect hydrologic functions, plan for changing climate conditions, and reduce the potential for physical injury and property damage associated with flooding.

Minimize risk to life, property, infrastructure, and resources caused by naturally hazardous geologic processes.



5: Environment

### Preface

- 1 Contents
- 2 Land Use
- 3 Rural
- 4 Natural Resource Lands
- 5 Environment
- 6 Shoreline
- 7 Housing
- 8 Transportation
- 9 Utilities
- 10 Capital Facilities
- 11 Economic

  Development
- 12 Climate and Resiliency
- 13 Implementation

Appendices

133

Protect, restore where practical, and enhance fish and wildlife populations and their associated habitats, including corridor connections and tree canopy.

## **Classification and Designation of Critical Areas**

Classification and designation of critical areas establishes the general distribution, location, extent, and quality of critical areas. In the circumstances where critical areas (e.g., aquifer recharge areas, wetlands, significant wildlife habitat, etc.) cannot be readily identified, these areas should be designated by performance standards or definitions, so they can be specifically identified during the processing of a permit or development authorization. Classifying, inventorying, and designating lands or areas does not imply a change in a landowner's right to use his or her land under current law.

- Goal 5A-1 In cooperation with local, state, federal, and tribal agencies and jurisdictions, and regional partners, Skagit County should collaborate on continued health and protections of critical areas.
- policy 5A-1.1 Critical areas, as defined by RCW 36.70A.030, shall be identified based on the best available science. Publicly available maps and inventories must be referenced and verified through site-specific assessment by a qualified professional.

(a)

## **Education**

- Goal 5A-2 Utilize existing programs, grants, and other funding opportunities to provide educational outreach and the involvement of a citizenry in developing programs, voluntary stewardship, and regulations for the conservation and protection of critical areas.
- policy 5A-2.1 Educational opportunities should be encouraged that increase public and governmental understanding of the economic, social, cultural, and environmental values of critical areas.



(a) Public access to publicly owned critical areas for scientific, educational and limited recreational use should be encouraged.



5: Environment

### Preface

- 1 Contents
- 2 Land Use
- 3 Rural
- 4 Natural Resource Lands
- 5 Environment
- 6 Shoreline
- 7 Housing
- 8 Transportation
- 9 Utilities
- 10 Capital Facilities
- 11 Economic

  Development
- 12 Climate and Resiliency
- 13 Implementation

Appendices

134

- (b) Educational programs should: (i) improve the understanding of storm water management, groundwater recharge, and groundwater and surface water quality and quantity issues, (ii) encourage citizens to be water resource stewards, and
  - (ii) increase public understanding of stream hydrology and the potential for major flooding in the Skagit River Basin, and the landscape-scale interactions between impervious surfaces, tree canopy, and wetlands relative to flood management
- policy 5A-2.2 Readily available information should be assembled and distributed to educate and inform the public about: risks of known frequently flooded areas and geologic hazards; development practices that increase the risks to lives, property, infrastructure, resources and measures to minimize these risks.

## **Incentives**

- Goal 5A-3 Utilize economic incentives, such as density credit transfers, transfer of development rights, tax incentives, cluster housing, conservation easements, and public benefit rating systems, as appropriate, to encourage citizens to conserve, protect and restore critical areas.
- policy 5A-3.1 Wildlife corridors and connections between areas of native vegetation and riparian corridors that connect wetland systems, and open space should be conserved and protected whenever feasible through incentive programs.
- policy 5A-3.2 Public and private programs should be encouraged and utilized to support the ability of wetlands to function naturally and provide landscape diversity.
- policy 5A-3.3 Public and private acquisition of critical areas should be encouraged for permanent conservation.
  - Critical areas of local and regional uniqueness and significance should be prioritized for acquisition.
- policy 5A-3.4 Economic incentive programs should be implemented to encourage private participation in protecting and enhancing aquifer recharge and surface and ground water quality and quantity following best available science.



5: Environment

### Preface

- 1 Contents
- 2 Land Use
- 3 Rural
- 4 Natural Resource Lands
- 5 Environment
- 6 Shoreline
- 7 Housing
- 8 Transportation
- 9 Utilities
- 10 Capital Facilities
- 11 Economic

  Development
- 12 Climate and Resiliency
- 13 Implementation

**Appendices** 

135

- policy 5A-3.5 Incentives should be developed to protect critical areas in agriculture and forestry land.
- policy 5A-3.6 The protection of Habitat Conservation Areas should be encouraged through acquisition, incentives, and other techniques.
- policy 5A-3.7 Native plant communities and fish and wildlife habitat enhancement shall be promoted through voluntary incentive programs.

## Intergovernmental Coordination / Cooperation

- Goal 5A-4 Improve communication and seek cooperation and coordination among county, city, state, tribal, federal agencies, and the public to avoid duplication and achieve efficiency and effectiveness in development of standards, policies, regulations, programs, projects, planning and funding efforts that conserve and protect critical areas.
- policy 5A-4.1 The use of inter-agency agreements among county, city, state, federal and tribal agencies shall be encouraged for conservation and protection of critical areas when developing regulations, incentives, and monitoring/enforcement strategies.
  - (a) Local, state, federal and tribal governments shall be consulted in the development of land use plans and development review to identify and protect habitat networks on an inter-jurisdictional basis.
  - (b) Local, state, federal agencies, tribes and private interests shall be encouraged to plan and implement methods to protect and enhance water quality at commercial, recreational, and subsistence shellfish beds, including controlling potential new pollution sources, reducing pollution from existing sources, and establishing shellfish protection districts.
  - (c) Coordinate with state and tribal programs to protect plant species and communities listed in the Natural Heritage Program, the Priority Habitats and Species (PHS) Program and plant species of cultural (tribal) significance.
- policy 5A-4.2 Critical area conservation and protection strategies should be coordinated with watershed planning efforts and watershed implementation plans.



5: Environment

Goals and Policies
 Goals and Policies
 Goals
 G

### Preface

- 1 Contents
- 2 Land Use
- 3 Rural
- 4 Natural Resource Lands
- 5 Environment
- 6 Shoreline
- 7 Housing
- 8 Transportation
- 9 Utilities
- 10 Capital Facilities
- 11 Economic

  Development
- 12 Climate and Resiliency
- 13 Implementation

Appendices

136

- policy 5A-4.3 To promote a consistent and efficient regulatory framework, all existing county land use regulations should be reviewed and, where appropriate, modified to eliminate redundancies or conflicts with other county, state or federal requirements for critical areas.
- policy 5A-4.4 Annual evaluations and prioritized recommendations for non-point source pollution control (such as from Watershed Action Plans and Water Quality Management Plans) should be implemented where found to be feasible and most cost-effective.
- policy 5A-4.5 Work cooperatively with the cities, towns, state and federal agencies and tribes as needed in flood hazard mitigation planning, including climate change projections, and projects to minimize potential for flood damage throughout Skagit County.
- policy 5A-4.6 Encourage the restoration of appropriate degraded critical areas through coordinated cooperative public and private efforts.

## **Protection and Conservation Measures**

- Goal 5A-5 Skagit County shall, protect and conserve critical areas in cooperation with federal, state, local, and tribal jurisdictions.
- policy 5A-5.1 Critical areas shall be designated and protected to maintain no net loss of wetland functions and value. Priority shall be given to the avoidance of impacts to Critical Areas, followed by the minimization of impacts and compensatory mitigation, in that order.
  - (a) Wetlands
    - (i) The greatest level of protection should be provided to wetlands of exceptional resource value, based on the Washington State Wetland Rating System for Western Washington (2014 Update).
    - (ii) Measures should be taken to protect the natural ability of wetlands to improve the quality of surface water runoff, hold and gradually release stormwater, provide habitat for fish and wildlife, provide



5: Environment

### Preface

- 1 Contents
- 2 Land Use
- 3 Rural
- 4 Natural Resource Lands
- 5 Environment
- 6 Shoreline
- 7 Housing
- 8 Transportation
- 9 Utilities
- 10 Capital Facilities
- 11 Economic

  Development
- 12 Climate and Resiliency
- 13 Implementation

Appendices

137

- recreational opportunities, and provide historical and cultural values.
- (iii) Mitigation projects should, whenever feasible, achieve no net loss of wetland area.
- (iv) A wetland buffer zone of adequate width should be maintained between a wetland and any adjacent development to protect the functions and integrity of the wetland. Required buffers and buffer functions must be protected and managed to sustain the buffer functions.
- (v) Wetland buffer zones should be retained in their natural condition to the greatest extent possible. Re-vegetation may be required to restore the functional value of the buffer zone.
- (vi) Regulated wetlands and their associated buffer zones should be protected from adverse wetland impacts to their overall functions unless it can be shown that the impact is unavoidable and that the adverse impacts are offset by deliberate restoration, creation or enhancement of wetlands and buffer zones.

## (b) Aquifer Recharge Areas

- (i) Water resources should be protected using natural systems and non-structural methods wherever possible.
- (ii) Ground Water Management Areas (according to WAC 173-100), Wellhead Protection Areas and Significant Use Zones should be established to further protect the quality and quantity of ground and surface water.
- (iii) Skagit County will identify and implement strategies in its Saltwater Intrusion Policy to prepare for and mitigate the effects of saltwater intrusion into its aquifers and drainage systems for the most vulnerable islands and coastal areas.
- (iv) Skagit County will continue to work to address instream flow, mandated sewage code changes and water code changes. Aquifer



5: Environment

#### Preface

- 1 Contents
- 2 Land Use
- 3 Rural
- 4 Natural Resource Lands
- 5 Environment
- 6 Shoreline
- 7 Housing
- 8 Transportation
- 9 Utilities
- 10 Capital Facilities
- 11 Economic

  Development
- 12 Climate and Resiliency
- 13 Implementation

Appendices

138

- recharge areas will be evaluated and protected under the revisions to the Critical Areas Ordinance.
- (v) Consistent with State law (RCW 19.27.097), Skagit County will not issue a permit for a building requiring potable water unless the applicant can demonstrate they have a legal and adequate source of water and the source meets drinking water standards.
- (vi) Develop a centralized data collection, storage, retrieval, and analysis system for ground water data on Guemes Island.

### (c) Frequently Flooded Areas

- (i) Undisturbed natural rivers, streams, lakes, wetlands, and floodplains shall be protected to avoid increases in flood elevations, to reduce flood damage, and to allow proper conveyance of flood flows.
- (ii) When reviewing proposed developments or designing infrastructure, consider the potential effects of tsunami, high tides with strong winds, sea level rise, and extreme weather events, including those potentially resulting from global climate change, and apply conditions of approval to ensure adaptation to future conditions and mitigation of potential impacts.

## (d) Fish and Wildlife Habitat Conservation Areas

- (i) Stream and wetland buffers must be set so as to protect habitats associated with riparian dependent species.
- (ii) Habitat fragmentation must be minimized to enhance wildlife diversity by protecting important wildlife areas, open space, and interconnecting corridors that form a continuous habitat network.
- (iii) Protective measures will be required in all areas that have the potential to introduce sediments into fish bearing streams, unless the applicant can adequately demonstrate that other mitigating measures will avoid impacts to instream resources.



5: Environment

### Preface

- 1 Contents
- 2 Land Use
- 3 Rural
- 4 Natural Resource Lands
- 5 Environment
- 6 Shoreline
- 7 Housing
- 8 Transportation
- 9 Utilities
- 10 Capital Facilities
- 11 Economic

  Development
- 12 Climate and Resiliency
- 13 Implementation

**Appendices** 

- (iv) Habitats or species that have been identified as priority species or priority habitats by the state, federal or tribal governments should not be reduced and should be preserved through regulation, acquisition, incentives and other techniques. The County should determine which habitats are of local importance.
- (v) The level of protection for HCAs shall be commensurate with the resource population status and management objectives as determined by appropriate resource managers.
- (vi) Native vegetation shall be preferred and retained over exotic species in Fish and Wildlife Conservation Areas.
- (vii) Native plant communities should be integrated with land uses wherever possible.
- (viii) Give special consideration to conservation or protection measures necessary to preserve or enhance anadromous fisheries.
- policy 5A-5.2 Land uses that are incompatible with critical areas should be discouraged.
  - (a) Frequently Flooded Areas
    - (i) Low intensity land use activities such as agricultural, forestry, and recreational land uses should be encouraged in floodplain areas and other land uses in these areas should be discouraged.
    - (ii) Land uses, densities, and development activities in the floodplain and coastal high hazard areas should be limited to protect public health, safety, and welfare, to minimize expenditure of public money and costly flood control projects, and to maintain hydrologic systems, and to protect habitat for threatened and endangered species consistent with the National Marine Fisheries Service Biological Opinion (September 2008).
  - (b) Geologically Hazardous Areas



5: Environment

### Preface

- 1 Contents
- 2 Land Use
- 3 Rural
- 4 Natural Resource Lands
- 5 Environment
- 6 Shoreline
- 7 Housing
- 8 Transportation
- 9 Utilities
- 10 Capital Facilities
- 11 Economic

  Development
- 12 Climate and Resiliency
- 13 Implementation

Appendices

- (i) Low land use densities and intensities or open space should be preferred in geologically hazardous areas where this practice can provide site specific mitigation.
- (ii) Land use regulations and practices for geologically hazardous areas must be established so that development does not cause or exacerbate natural processes that endanger lives, property, infrastructure, and resources on or off site.
- (c) Fish and Wildlife Habitat Conservation Areas
  - (i) Fish and Wildlife Habitat Conservation Areasshould be protected against habitat degradation to the fullest extent possible while allowing reasonable use of property.
  - (ii) Urban density development in the County and adjacent to Habitat Conservation Areas shall be sited such that HCA functions and values are protected.
- policy 5A-5.3 Development allowed in critical areas should be conducted without risk to lives, and with minimum risk to property, infrastructure, and resources.
  - (a) Wetlands
    - (i) Development adjacent to wetlands should be sited such that wetland and buffer functions are protected and an adequate buffer around the wetland is left undisturbed.
    - (ii) Alterations to wetlands that are allowed in order to maintain or enhance specific wetland functions and values, must consider all quantitative and qualitative functions of the wetlands and required buffers.
  - (b) Aquifer Recharge Areas
    - (i) Consistent with state and federal laws and regulations, the County should maintain performance standards and regulate uses for activities which can adversely impact water quality or quantity in aquifers, watersheds, and surface waters.



5: Environment

### Preface

- 1 Contents
- 2 Land Use
- 3 Rural
- 4 Natural Resource Lands
- 5 Environment
- 6 Shoreline
- 7 Housing
- 8 Transportation
- 9 Utilities
- 10 Capital Facilities
- 11 Economic

  Development
- 12 Climate and Resiliency
- 13 Implementation

Appendices

141

(ii) Maintain aquifer recharge and protection standards and require that new developments meet these standards and that existing facilities be retrofitted, where feasible, to meet the standards.

### (c) Frequently Flooded Areas

- (i) Adopt development regulations that prohibit intensive uses such as urban subdivisions, multi-family dwellings, commercial buildings, and industrial parks in the floodplain.
- (ii) The construction of critical facilities (i.e. schools, hospitals, police, fire, emergency response installations, nursing homes, and installations which produce, use or store hazardous materials or hazardous waste) should be prohibited within the 100 year floodplain.
- (iii) Development must protect water quality and minimize run-off by limiting impervious surfaces, grading and filling, as well as maximizing vegetative cover and other best management practices.
- (iv) Flood-proofing of substantial improvements and new structures in frequently flooded areas must be required.
- (v) Where the effects of hazards can be mitigated, appropriate design standards should be required for site development and livestock sanctuary areas within the 100-year floodplain.
- (vi) Best management practices should be required for maintaining the river channel configurations during dredging and gravel removal.
- (vii) Compensatory storage and a "no net loss" land use approach to maintaining flood water storage capacity and conveyance is required in frequently flooded areas.

## (d) Geologically Hazardous Areas

(i) Critical facilities (i.e., schools, hospitals, police, fire, emergency response installations, nursing homes, and installations which



5: Environment

#### Preface

- 1 Contents
- 2 Land Use
- 3 Rural
- 4 Natural Resource Lands
- 5 Environment
- 6 Shoreline
- 7 Housing
- 8 Transportation
- 9 Utilities
- 10 Capital Facilities
- 11 Economic

  Development
- 12 Climate and Resiliency
- 13 Implementation

Appendices

- produce, use or store hazardous materials or hazardous waste) should be prohibited in geologically hazardous areas.
- (ii) Development proposals in designated geologically hazardous areas, where applicable, shall include a geotechnical report and a mitigation plan for development activities, with the amount of information required based on the severity of the geologic hazard and the susceptibility of the development on or off site.
- (iii) Independent third party review of geotechnical reports for development in designated geologically hazardous areas may be required by the planning director when the report is found to be deficient with the review to be paid for by the applicant as a way of expediting development permits.
- (iv) Any development should be carried out in a way that will not cause or exacerbate hazardous geological conditions.
- (v) Public or private utility service or extensions (sewer, water, natural gas, and electric) should be discouraged in geologically hazardous areas and carefully sited to avoid potential damage to the utility or properties.
- (vi) When residential development is proposed in areas subject to geologic hazards it should be clustered and the development designed to minimize risk to human life, property, and the natural environment.
- (e) Fish and Wildlife Habitat Conservation Areas
  - (i) New development within or adjacent to HCAs should incorporate design elements that protect wildlife habitat values.
  - (ii) All development that may significantly adversely impact HCAs shall require a mitigation plan, prior to any permit approval. A threshold shall be established on a case by case basis by a qualified professional.



5: Environment

### Preface

- 1 Contents
- 2 Land Use
- 3 Rural
- 4 Natural Resource Lands
- 5 Environment
- 6 Shoreline
- 7 Housing
- 8 Transportation
- 9 Utilities
- 10 Capital Facilities
- 11 Economic

  Development
- 12 Climate and Resiliency
- 13 Implementation

Appendices

- (iii) Storm water runoff, flow rates, flow volumes and pollution caused by site development shall be managed so that detrimental impacts to water resources and property are maintained at pre-development levels.
- (iv) Clearing and grading ordinances shall be developed to avoid impacts of erosion on critical areas.
- (v) Impacts to fish and wildlife resources associated with instream flows shall be considered in the Comprehensive Plan and development regulations.
- (vi) Areas important for local and ecoregional biodiversity, as determined through regional ecological assessments, should be considered priorities for conservation and protection.
- policy 5A-5.4 Impacts to critical areas should be monitored to ensure the long-term success of mitigation measures.
  - (a) Performance standards shall be adopted through appropriate codes and administrative procedures for development in critical areas; including, but not limited to:
    - (i) Critical area report information and analysis;
    - (ii) Site inspections and development review of construction within critical areas;
    - (iii) The use of critical area designations to prohibit, restrict, or otherwise control land uses within short subdivisions, subdivisions, and residential cluster developments;
    - (iv) The use of protective covenants or conservation easements to protect critical areas in non-land division developments.
  - (b) Land used for critical area mitigation should be preserved in perpetuity.
  - (c) A minimum monitoring period should be established to ensure successful establishment of approved mitigation plans.



5: Environment

### Preface

- 1 Contents
- 2 Land Use
- 3 Rural
- 4 Natural Resource Lands
- 5 Environment
- 6 Shoreline
- 7 Housing
- 8 Transportation
- 9 Utilities
- 10 Capital Facilities
- 11 Economic

  Development
- 12 Climate and Resiliency
- 13 Implementation

Appendices

- Applicants should demonstrate sufficient scientific expertise, supervisory capability and financial resources to complete and monitor mitigation projects and address cumulative impacts to the surrounding area.
- (ii) Applicants should restore critical areas that are temporarily impacted by development upon project completion.
- (iii) During development review, applicants should identify potential erosion and sedimentation impacts and submit appropriate mitigation plans that shall be monitored during construction and assessed periodically thereafter.
- (d) Critical area mitigation proposals should provide equivalent or greater critical area functions, recognizing that it may be inappropriate to impact certain critical areas. All critical area functions shall be considered.
- policy 5A-5.5 Critical areas and their buffers should be avoided, maintained, restored, acquired, replaced or enhanced.
  - (a) Mitigation for proposed alterations to critical areas or associated buffers should be sufficient to maintain the function and values of the critical area or to prevent risk from a critical area hazard. Proposed mitigation should follow the mitigation sequence of:
    - (i) Avoid the impact altogether.
    - (ii) Minimize the impact utilizing appropriate technology and design.
    - (iii) Rectify the impact by restoring, repairing or rehabilitating the affected environment to the conditions existing at the time of initiation of the project or activity.
    - (iv) Reduce or eliminate the impact over time by preservation and maintenance operations during the life of the project.
    - (v) Compensate for the impact by replacing, enhancing or providing substitute resources or environments.



5: Environment

#### Preface

- 1 Contents
- 2 Land Use
- 3 Rural
- 4 Natural Resource Lands
- 5 Environment
- 6 Shoreline
- 7 Housing
- 8 Transportation
- 9 Utilities
- 10 Capital Facilities
- 11 Economic

  Development
- 12 Climate and Resiliency
- 13 Implementation

**Appendices** 

145

- (b) On-site replacement of critical area impact is preferred. Where on-site replacement is not feasible or practical due to characteristics of the existing critical area location, replacement should occur within the same watershed and proximity.
- (c) Critical area restoration, creation, and enhancement projects should be completed prior to alteration, where possible. In all other cases, replacement should be completed prior to use or occupancy of the development.
- (d) The County shall place a high priority on the proper placement or other correction of all identified county road culverts causing blockage of fish passage.
- (e) Acquiring additional natural water storage areas, drainage systems and conveyance capacity should be accomplished through public means.
- (f) Protection of aquifer recharge areas and potable water resources is preferred, and restoration should be supported where warranted by cost-benefit analysis or limited water supply.
- policy 5A-5.6 Continue to implement enforcement procedures to ensure compliance with applicable Skagit County ordinances.
  - (a) Enforcement action should be taken whenever a person has violated the provisions of any applicable Skagit County ordinance used for critical area protection.
  - (b) The choice of enforcement action and the severity of any penalty should be based on the nature of the violation, the damage or risk to the public or the public resources.
  - (c) (c) Work with property owners to resolve critical area code violations through voluntary compliance measures as feasible.
- policy 5A-5.7 With the exception of activities that are exempt under the Critical Areas Ordinance (CAO), any proposed alteration that adversely affects a critical area or its standard buffers' functions shall comply with the substantive and procedural requirements of the CAO regardless of whether such alteration requires a County development permit or approval.



5: Environment

Goals and Policies
 Goals and Policies
 Goals
 G

#### Preface

- 1 Contents
- 2 Land Use
- 3 Rural
- 4 Natural Resource Lands
- 5 Environment
- 6 Shoreline
- 7 Housing
- 8 Transportation
- 9 Utilities
- 10 Capital Facilities
- 11 Economic

  Development
- 12 Climate and Resiliency
- 13 Implementation

**Appendices** 

- policy 5A-5.8 All activities that are exempt under the Critical Areas Ordinance (CAO), shall be carried out in ways that cause the least impact on critical areas and their buffers.
  - (a) If any damage is caused to a critical area or buffer, in connection with an exempt activity, the critical area and its buffer should be restored the predisturbed condition or a condition that provides greater buffer functions.
  - Goal 5B Address climate hazards and GHG reductions through protection, enhancement, and restoration of the natural environment.
- policy 5B-1.1 Enhance urban tree canopy to support community resilience, mitigate urban heat, manage stormwater, conserve energy, improve mental and physical health, and strengthen economic prosperity.
- policy 5B-1.2 Protect and restore natural resources that sequester and store carbon such as forests, farmland, wetlands, estuaries, and urban tree canopy.
- policy 5B-1.3 Identify and address the impacts of climate change on the region's hydrological systems.
- policy 5B-1.4 Work cooperatively to meet regulatory standards for floodplain development as these standards are updated for consistency with relevant federal requirements including those related to the Endangered Species Act, and to accommodate long-term climate change projections.



## Comprehensive Plan

2025-2045

6: Shoreline Master Program

### Preface

- 1 Contents
- 2 Land Use
- 3 Rural
- 4 Natural Resource Lands
- 5 Environment
- 6 Shoreline
- 7 Housing
- 8 Transportation
- 9 Utilities
- 10 Capital Facilities
- 11 Economic

  Development
- 12 Climate and Resiliency
- 13 Implementation

Appendices

147

## 6 Shoreline Master Program

The existing Chapter 6 Shoreline Master Program policies, most recently adopted by Ordinance O20070009, remain in place and are being updated through a parallel process. See <a href="https://www.skagitcounty.net/smp">www.skagitcounty.net/smp</a> for more information.



## Comprehensive Plan

2025-2045

7: Housing

♦ Introduction ♦

### Preface

- 1 Contents
- 2 Land Use
- 3 Rural
- 4 Natural Resource Lands
- 5 Environment
- 6 Shoreline
- 7 Housing
- 8 Transportation
- 9 Utilities
- 10 Capital Facilities
- 11 Economic

  Development
- 12 Climate and Resiliency
- 13 Implementation

Appendices

148

## 7 Housing

Introduction	170
Population and Community	172
Population and Diversity	172
Population and Household Profile	173
Community and Special Needs	179
Housing Supply & Demand	183
Priority Housing Needs	194
Affordable Housing Strategy	195
Role of the County	198
GMA Mandate	
Goals and Policies	200
Housing Quantity	200
Housing Affordability	200
Housing Quality	202
Housing Distribution and Accessibility	202
Housing for Special Needs	203
Farmworker Housing	203
Manufactured Housing	204

### Introduction

The Housing Element contains information describing the demographic and economic conditions pertaining to housing needs for the next 20 years. In particular, the Housing Element creates the planning foundation for housing by providing insight into existing trends in the community, including building permits, location of growth, and demographics. In addition, it highlights existing and anticipated housing needs that are present in Skagit County, such as rural densities, senior housing, farmworker housing, affordable housing, and others.



7: Housing

♦ Population and Community

#### Preface

- 1 Contents
- 2 Land Use
- 3 Rural
- 4 Natural Resource Lands
- 5 Environment
- 6 Shoreline
- 7 Housing
- 8 Transportation
- 9 Utilities
- 10 Capital Facilities
- 11 Economic

  Development
- 12 Climate and Resiliency
- 13 Implementation

**Appendices** 

## Population and Community

Housing demand is a function of population growth and the demographic characteristics of the population. Additionally, a growing and diverse population may have different housing needs and preferences, such as housing units for smaller or larger families, housing near important cultural or social centers, access to services, access to employment, and other needs.

### Population and Diversity

Skagit County's population is projected to reach 160,830 by 2045, with an average annual growth rate of 0.9% over the next two decades. About 80% of this growth is expected in incorporated cities and their UGAs. Additionally, the county is becoming more diverse: from 2017 to 2022, the percentage identifying as White alone, not Hispanic or Latino, decreased from 75% to 72%. As the county becomes more diverse, housing needs and associated supportive amenities and services may differ for different cultural groups and communities. The senior population is also expected to grow significantly, from 29,373 residents aged 65 and older in 2020 (23% of the population) to 45,022 by 2045 (28%). Housing is needed to fit each stage of life in terms of size, design, and affordability. Additional details are in the technical appendix.

Most of the population in Skagit County speak English only, but there has been an increase in those speaking Spanish since the year 2000 and a general decrease in the English only percentage. See Table 2.

Table 2. Language Spoken at Home (percent)

Language	2000	2010	2013	2023
English Only	88.3	84.8	85.5	83.8
Spanish	8.6	11.5	11.2	13.1
Other Indo- European	1.8	2.1	1.9	1.6
Asian and Pacific Islander	1.1	1.4	1.1	1.3
Other	0.2	0.10	0.40	0.30

Source: US Decennial Census 2000 and 2010 DP-2; 2011-2013 American Community Survey 3-Year Estimates DP02 and 2023 American Community Survey 5-year estimates DP02 . The 3-Year Sample Estimate was used for this table to eliminate overlap with the 2010 data.



7: Housing

♦ Population and Community

#### Preface

- 1 Contents
- 2 Land Use
- 3 Rural
- 4 Natural Resource Lands
- 5 Environment
- 6 Shoreline
- 7 Housing
- 8 Transportation
- 9 Utilities
- 10 Capital Facilities
- 11 Economic

  Development
- 12 Climate and Resiliency
- 13 Implementation

**Appendices** 

150

### Population and Household Profile

In 2022, the average household size in Skagit County was 2.51. An aging population is expected to contribute to a gradual decline of average household size over time, assuming adequate housing supply to meet needs. Elderly residents often live alone or with just one other person and are less likely to have children at home. By 2045, the average household size is projected to be approximately 2.42.

The growing number of elderly households highlights the need for housing policies supporting diverse options, such as accessory dwelling units for caregivers or family members and smaller housing units near services for those downsizing.

White, non-Hispanic households (64%) are more likely to own their homes compared to People of Color (48%), indicating a homeownership gap and equity considerations. Additional details are in the technical appendix.

### Incomes

Almost 80 percent (92,593) of the total 2010 population was 16 years and older and considered in the workforce. As described in the Economic Element, since 1990, the county has experienced higher unemployment rates than the state with some years over 3 percent higher. The present unemployment rate in July 2013 is 8.4 percent, above the average for the state and other I-5 corridor counties.

### Community Housing Needs

Housing needs may differ for households over a lifetime; housing styles and types differ for single persons versus families. Housing needs may vary for individuals in different economic situations, such as those living in poverty, large families, aging individuals with mobility impairments, people with disabilities, the homeless with urgent housing needs, social services needs, and farmworkers. In 2023, around 3,373 individuals experienced homelessness or unstable housing in Skagit County. Farmworkers represent another particularly vulnerable group. In 2019, 461 seasonal beds were available for seasonal farmworkers, and 240 permanent housing units were designated for year-round farmworker households. Despite this, up to 1,376 farmworker households were left searching for both seasonal and year-round housing in the local market.



7: Housing

Population and Community

#### Preface

- 1 Contents
- 2 Land Use
- 3 Rural
- 4 Natural Resource Lands
- 5 Environment
- 6 Shoreline
- 7 Housing
- 8 Transportation
- 9 Utilities
- 10 Capital Facilities
- 11 Economic

  Development
- 12 Climate and Resiliency
- 13 Implementation

**Appendices** 

151

This suggests a gap between the available housing options and the needs of vulnerable households, highlighting the ongoing need for affordable housing solutions. Additional details can be found in the technical appendix.

### **Farmworkers**

Skagit County, Washington, has over 84,000 acres of farmland and is a major producer of flowers, milk, and potatoes. The county employs around 1,378 year-round farmworkers and 699 seasonal workers. Agricultural work makes up a small part of the local economy compared to manufacturing.

Farmworker housing in the area includes permanent units for year-round workers and temporary beds for migrant workers. However, many farmworker households, about 1,376, still struggle to find housing in the local market. Around 17% of this need comes from migrant workers, who have specific housing requirements.

For more detailed information please reference the Housing Needs Assessment; Housing Action Plan; and Skagit County Farmworker Housing Action Plan.

### Recent Initiatives to Create More Affordable Housing

Skagit County and its four cities have worked together to develop the North Star, a collaborative approach to build a pipeline of affordable housing and ensure pathways to housing are faster and predictable. North Star's leadership team includes the mayors of Skagit County's four cities and three Skagit County Commissioners. A multi-sector advisory group and several work groups of technical experts and community members provide guidance to this leadership team. Below are some of the key activities that North Star are working on to build a pipeline for affordable housing:

- Align timing and processes of city and county funding processes serving target populations, setting projects up for success with other competitive funding processes.
- Identify publicly owned parcels suitable for affordable housing; make recommendations to respective planning commissions and councils.
- Secure funding for technical real estate and due diligence consultants to expediting planning and property dispositions.
- Work with developers, advocates, and others to develop a pipeline of affordable housing projects and position them to compete for State resources.



7: Housinខ្

Supply & Demand Supply &

#### Preface

- 1 Contents
- 2 Land Use
- 3 Rural
- 4 Natural Resource Lands
- 5 Environment
- 6 Shoreline
- 7 Housing
- 8 Transportation
- 9 Utilities
- 10 Capital Facilities
- 11 Economic

  Development
- 12 Climate and Resiliency
- 13 Implementation

**Appendices** 

 Work with Skagit Council of Governments to update Countywide Planning Policies to reflect a shared North Star vision and urgency of housing production.

## Housing Supply & Demand

In Skagit County, rental housing costs have risen steadily since 2018, reducing the availability of affordable housing options and likely contributing to an increase in households experiencing housing insecurity since 2020. Home sale prices also continue to climb, creating challenges for first-time homebuyers attempting to purchase a home under \$500,000. As of 2020, approximately 6,000 households in Skagit County were spending more than half their income on housing costs. This leaves families and individuals with limited resources to cover other essential expenses such as food, transportation, and education. Many are at risk of losing their homes if housing costs continue to rise, deepening the county's housing insecurity. Additional details can be found in the technical appendix.

About half (2,625) of the remaining 6,141 vacant units were considered "seasonal, recreational or occasional use." About 925 units were vacant but rentable, and 763 units were vacant due to being on the home sales market.

The County's overall housing stock shows more than one third (38 percent) of the housing stock was built in the last thirty years, nearly one third was built between 30-50 years ago (29 percent), and another third is greater than 50 years old (33 percent). See Figure 3. Housing stock that is past 50 years old may exhibit more quality conditions over time depending on the ability of households to maintain them.



### 7: Housinខ្

♦ Housing Supply & Demand ♦

### Preface

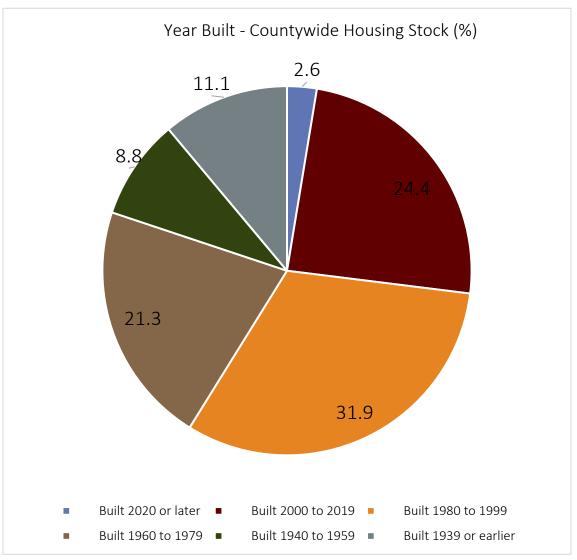
- 1 Contents
- 2 Land Use
- 3 Rural
- 4 Natural Resource Lands
- 5 Environment
- 6 Shoreline
- 7 Housing
- 8 Transportation
- 9 Utilities
- 10 Capital Facilities
- 11 Economic

  Development
- 12 Climate and Resiliency
- 13 Implementation

Appendices



Figure 3. Year Built – Countywide Housing Stock



Source: American Community Survey, 2023 1-Year Sample Estimates, Selected Housing Characteristics.

Respondents to the Skagit County Community Action 2013 Community Needs Assessment survey indicated that only 30 percent of their housing was in "good" condition, with a majority of housing needing either minor or major repairs. Figure 4 shows the results of the survey.



### 7: Housing

⇔ Housing Supply & Demand ⇔

#### Preface

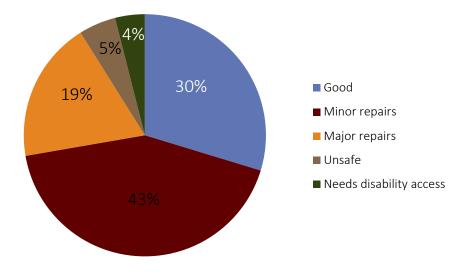
- 1 Contents
- 2 Land Use
- 3 Rural
- 4 Natural Resource Lands
- 5 Environment
- 6 Shoreline
- 7 Housing
- 8 Transportation
- 9 Utilities
- 10 Capital Facilities
- 11 Economic

  Development
- 12 Climate and Resiliency
- 13 Implementation

Appendices

154

Figure 4. Skagit County Housing Conditions, 2013



Source: Skagit County Community Action, 2013 Community Needs Assessment. Of the survey respondents, 568 answered the question about housing conditions.

### **Priority Housing Needs**

Existing conditions indicate a variety of specific priority housing needs in Skagit County:

• General and Affordable Housing Stock Production and Preservation – To meet the housing needs of a growing population and affordable housing needs of low income households, both single family and multifamily housing production will need to increase beyond recent permit levels in cities and their UGAs and to a lesser extent rural areas. Land capacity for housing in all density ranges is necessary to meet the demand. Preservation of aging housing units that need repair is important for long-term affordability; over one-third of the county's housing stock is over 50 years old today and over the 20-year life of the Comprehensive Plan, this will increase. As housing is created or preserved the following trends should be considered: the increase in small non-family households and the need for bigger housing units for larger families. These trends represent the continuing need for diverse housing choices. Collective action to increase housing production and preserve dwellings will be needed such as through implementation of Affordable Housing Advisory Committee's Housing Affordability Strategy (2013).



### 7: Housing

♥ Projected Housing Needs by Income Level♥

#### Preface

- 1 Contents
- 2 Land Use
- 3 Rural
- 4 Natural Resource Lands
- 5 Environment
- 6 Shoreline
- 7 Housing
- 8 Transportation
- 9 Utilities
- 10 Capital Facilities
- 11 Economic

  Development
- 12 Climate and Resiliency
- 13 Implementation

Appendices

155

- Farmworker Housing As one of the prominent employment sectors in Skagit County, agriculture creates the need for a focus on farmworker housing. The Skagit Valley Farmworker Housing Action Plan, completed by the Washington Farmworker Housing Trust in 2011 found an immediate need for over 800 units of farmworker housing.
- Aging Populations and Persons with Disabilities The population is aging. Those with disabilities make up more than 13 percent of the total population and more than one third of those over 65 years of age have a disability. Housing options allowing people to age in place or to move to housing suited for assisted living would be needed. The County's Community Services Department programs may become more important to general housing stability as the population ages and disabilities emerge.
- Homelessness Recent counts of homeless persons show over 1,000 are homeless and due to the lack of affordable rental housing others are at risk. As part of collective actions, addressing homelessness through appropriate locations of housing in cities and their UGAs and through supportive services offered by the County and social service agencies will continue to be necessary<sup>8</sup>.

### **Barriers to Production**

The technical appendix includes a detailed analysis of residential production trends in rural Skagit County with comparison to the rate of housing production needed to meet allocated housing targets by the year 2045. It also breaks down production trends by housing types to determine if there may be barriers to meeting housing needs at specific income levels. A summary of findings follows.

## Projected Housing Needs by Income Level

In 2023, the Skagit Council of Governments (SCOG) conducted analysis to forecast future countywide population and housing needs in the year 2045. This work is documented in the Skagit County Population, Housing and Employment Growth Allocations Methodology (2023) and adopted in SCOG Resolution 20023-01. It reports that the County, inclusive of all jurisdictions, will need to add 17,450 net new housing units between 2020 and 2045 to address all current and projected housing needs countywide. Exhibit 1 shows how these countywide housing needs

 $<sup>^8</sup>$  https://skagitcounty.net/HumanServices/Documents/Housing/FINAL%20-%20digital%20-%202019%20Homeless%20Housing%20Plan.pdf



### 7: Housing

♥ Projected Housing Needs by Income Level♥

### Preface

- 1 Contents
- 2 Land Use
- 3 Rural
- 4 Natural Resource Lands
- 5 Environment
- 6 Shoreline
- 7 Housing
- 8 Transportation
- 9 Utilities
- 10 Capital Facilities
- 11 Economic

  Development
- 12 Climate and Resiliency
- 13 Implementation

Appendices

were allocated to individual UGAs and rural county areas, with breakdowns by income level served.<sup>9</sup>

Exhibit 1. Final Allocations of Net New Housing Needed (2020-2045)

Final Allocations of Net New Housing Needed (2020-2045)								
Urban Growth Areas		0-30%	31-50% AMI	51-80%	81-100%	101- 120%	Above	Total
		AMI*		AMI	AMI	AMI	120% AMI	
Anacortes		943	604	422	226	201	546	2,942
Burlington		911	584	408	218	194	528	2,843
Mount Vernon		1,659	1,064	743	398	353	963	5,180
Sedro-Woolley		848	544	380	203	180	491	2,646
Concrete		35	22	15	8	7	20	107
Hamilton		0	0	0	0	0	0	0
La Conner		40	26	18	10	8	22	124
Lyman		0	0	0	0	0	0	0
Bayview Ridge		0	0	0	0	0	0	0
Swinomish		38	24	17	9	8	22	118
	UGA	4,474	2,868	2,003	1,072	951	2,592	13,960
	Subtotal							
Rural (outside of UGA's)		0	0	501	268	238	2,483	3,490
,	Grand Total	4,474	2,868	2,504	1,340	1,189	5,075	17,450

### Notes:

- 1.) Figures may vary from Skagit County Population, Housing and Employment Growth Allocations Methodology findings due to rounding.
- 2.) UGA is "Urban Growth Area"
- 3.) AMI is "Area Median Income"
- 4.) Emergency housing needs are documented in the Skagit County Population, Housing and Employment Growth Allocations Methodology.
- 5.) Allocations for the Swinomish Urban Growth Area provided for informational purposes only, Skagit County did not conduct a land capacity analysis for this UGA due to jurisdictional challenges on tribal lands.

<sup>&</sup>lt;sup>9</sup> Note, following the adoption of these allocations, the Swinomish Tribe determined it would be infeasible to accommodate the allocation for the Swinomish UGA due to trust land.



### 7: Housing

❖ Projected Housing Needs by Income Level❖

#### Preface

- 1 Contents
- 2 Land Use
- 3 Rural
- 4 Natural Resource Lands
- 5 Environment
- 6 Shoreline
- 7 Housing
- 8 Transportation
- 9 Utilities
- 10 Capital Facilities
- 11 Economic

  Development
- 12 Climate and Resiliency
- 13 Implementation

**Appendices** 

157

\*0-30% AMI includes permanent supportive housing and non-permanent supportive housing.

Exhibit 2 presents net housing needs by income level and housing type for just rural Skagit County. See the Housing Land Capacity Memo for an assessment of land capacity in rural Skagit County to accommodate the production of new housing in types appropriate to meet these housing needs.

Exhibit 2. Housing Needs by Income Level and Housing Type for Rural Skagit County (2020-2045)

Housing Type / Income Level Served	Net Units Needed 2020-2045
Emergency Housing*	57
0-30% Permanent Supportive Housing	32
0-30% Other	0
31-50%	0
51-80%	501
81-100%	268
101-120%	238
Above 120%	2483

Sources: Department of Commerce, 2023; Office of Financial Management, 2023; SCOG GMATAC Committee, 2023; Community Attributes, 2023.

Note: \* Emergency Housing Needs are expressed as beds rather than housing units like Non-PSH and PSH housing need. Additionally, Emergency Housing Needs are not adjusted based on the GMATAC member recommendation and reflects the results of the HAPT Method A alone.

### Land Capacity to Meet Projected Housing Needs

Not all housing types are appropriate to meet all housing needs. Due to differences in land and construction costs per unit, the affordability of new housing depends in part on housing type. For instance, a new single-family home on a large lot is the most expensive type of home to produce per unit. New homes often require an income of over 150% Area Median Income (AMI) to afford. Multifamily homes, such as apartment buildings, can be produced at a much lower cost per unit.



7: Housing

♥ Projected Housing Needs by Income Level♥

### Preface

- 1 Contents
- 2 Land Use
- 3 Rural
- 4 Natural Resource Lands
- 5 Environment
- 6 Shoreline
- 7 Housing
- 8 Transportation
- 9 Utilities
- 10 Capital Facilities
- 11 Economic

  Development
- 12 Climate and Resiliency
- 13 Implementation

Appendices

158

Table 4 - 1 lists five housing types for rural Thurston County and the Grand Mound UGA. It also shows the lowest income level that can be served, assuming the new housing is either market-rate or a subsidized affordable project. These housing types and affordability assumptions are consistent with Commerce guidance for updating housing elements.

Table 4 - 1. Housing Types and Potential Income Levels Served in Skagit County

Housing Type	Definition	New Market Rate Housing	Subsidized Affordable Housing	Assumed Affordability Level for Capacity Analysis
Low-Rise Multifamily	Walk up apartment buildings or condominiums (up to 3 floors).	>80%-120 AMI	0-80% AMI	Low-Income (0-80% AMI)
Moderate Density	Also known as "middle housing". Includes townhomes, duplexes, triplexes, quadplexes.	>80%-120 AMI & >120% AMI	Not typically feasible at scale	Moderate-Income (80-120% AMI)
Manufactured Homes	Homes that are constructed in a factory and then assembled at the building site in modular sections	>80%-120 AMI <sup>10</sup>	Not typically feasible at scale	Moderate-Income (80-120% AMI)
Low Density	Detached single family homes.	>120% AMI	Not typically feasible at scale	Higher Income (>120% AMI)
ADUs	Accessory dwelling units associated with a detached single-family home.	>50-80% AMI & 80-120% AMI	Not typically feasible at scale	Low-Income (50-80% AMI)

<sup>&</sup>lt;sup>10</sup> BERK collected data from Zillow on July 17, 2024, about the asking prices for all manufactured homes in Thurston County that were built after 2014. It included only homes sold with the land and excluded units in manufactured home communities or mobile home parks. We also excluded one home located on a waterfront, which added significant amenity value. Among the remaining homes, the average asking price was \$311,000, with a range from \$190,000 to \$388,000. These prices are potentially affordable to a moderate-income household based on current mortgage rates and access to a modest downpayment.



7: Housing

♦ Adequate Provisions

#### Preface

- 1 Contents
- 2 Land Use
- 3 Rural
- 4 Natural Resource Lands
- 5 Environment
- 6 Shoreline
- 7 Housing
- 8 Transportation
- 9 Utilities
- 10 Capital Facilities
- 11 Economic

  Development
- 12 Climate and Resiliency
- 13 Implementation

**Appendices** 

159

Sources: Washington Department of Commerce Guidance for Updating Your Housing Element, 2023; BERK, 2024.

### Capacity to accommodate housing targets

The technical appendix provides a detailed analysis of buildable land capacity by housing type under both current and proposed zoning compared to the allocated housing targets by affordability level. The key takeaways are summarized below.

Skagit County plans to accommodate new housing within its existing land use designations by focusing on limited areas of more intense rural development, specifically the rural village residential zone. The rural village residential zone, which are part of the County's land use and zoning regulations, has been revised to allow for new housing types that are affordable to moderate- and low-income residents. By concentrating new housing in these areas, Skagit County ensures that housing development is aligned with the necessary infrastructure and services required by the Growth Management Act (GMA), including transportation, water, sewer, and other essential facilities.

The rural village residential zone is intended to offer a balance between accommodating new housing and maintaining the rural character of the County. By focusing new affordable housing development in these areas, Skagit County can provide opportunities for moderate- and low-income residents without contributing to urban sprawl. This approach allows the County to address the affordable housing challenges it is currently facing, as outlined in the community engagement data from the 2025 comprehensive planning process.

Concentrating housing in these more intense rural development areas is a critical part of Skagit County's strategy to meet the growing demand for affordable housing while also preserving the natural beauty and rural landscape of the region. It provides a practical solution to housing shortages and creates more sustainable, well-serviced communities, all while preventing the spread of urbanization into undeveloped rural lands.

### **Adequate Provisions**

The Growth Management Act requires that communities ensure that their Comprehensive Plan policies and regulations are designed to achieve housing availability for all community members at all income levels. The county does this by reviewing programs and actions, and then identifying gaps in local funding, barriers in development regulations, and other limitations with a course of action to correct.



7: Housing

♦ Adequate Provisions

#### Preface

- 1 Contents
- 2 Land Use
- 3 Rural
- 4 Natural Resource Lands
- 5 Environment
- 6 Shoreline
- 7 Housing
- 8 Transportation
- 9 Utilities
- 10 Capital Facilities
- 11 Economic

  Development
- 12 Climate and Resiliency
- 13 Implementation

**Appendices** 

160

### Programs and Actions to Achieve Housing Availability

Based on a review of regulatory barriers and other limitations to new housing production, the county will pursue the following programs and actions to achieve housing availability.

Skagit County, in partnership with Island and Whatcom Counties, is actively working through the Skagit County HOME Consortium to address local housing needs and improve affordable housing availability across the region. These efforts are focused on using available resources to support housing development and provide more options for residents within the County.

A key initiative is the HOME Investment Partnerships Program (HOME), where Skagit County plays a leading role in coordinating funding for affordable housing projects. This program allows the County to work with nonprofit organizations and developers to bring new housing projects to life. For example, the 2024 HOME Housing Development funding supports the creation of affordable housing units right here in Skagit County, helping to meet the needs of local residents for safe, accessible, and affordable living spaces.

In addition to the HOME program, the HOME-ARP (American Rescue Plan) funding will significantly enhance local efforts to tackle homelessness and housing instability. Skagit County will receive a share of these funds, with a focus on creating rental housing for vulnerable residents, including those experiencing homelessness or at risk of losing their housing. This funding directly benefits the County by providing more resources for housing solutions that prioritize the needs of Skagit's most vulnerable populations.

Skagit County is also supporting specific housing projects like the Volunteers of America (VOA) North Housing Development, which is addressing the need for housing in key areas, including floodplain zones. This project, and others like it, are part of the County's larger strategy to ensure that new developments are safe, sustainable, and accessible to the growing population.

Ultimately, these housing initiatives are helping to increase the supply of affordable housing throughout Skagit County. They provide vital opportunities for families, workers, and other residents to find stable, affordable homes while supporting the long-term growth and sustainability of the community. By working together with neighboring counties and local partners, Skagit County is making significant strides in addressing housing needs and improving quality of life for its residents.

### Consideration for Housing in Relation to Employment

Skagit County's comprehensive plan emphasizes a strategic approach to housing and employment distribution, aligning growth within Urban Growth Areas (UGAs) to foster balanced development. The housing and employment concentrations are proportional, with the exception



7: Housing

♦ Adequate Provisions

#### Preface

- 1 Contents
- 2 Land Use
- 3 Rural
- 4 Natural Resource Lands
- 5 Environment
- 6 Shoreline
- 7 Housing
- 8 Transportation
- 9 Utilities
- 10 Capital Facilities
- 11 Economic

  Development
- 12 Climate and Resiliency
- 13 Implementation

**Appendices** 

161

of employment for natural resource industries, such as agriculture and forestry, which require additional planning for worker housing needs.

The County's employment allocations for 2045 show significant growth across the UGAs, with Burlington and Sedro-Woolley projected to experience the most substantial increases in both total employment and percentage of growth. Employment growth within these areas is designed to match housing development, ensuring that workers can access housing close to their places of employment. This strategy supports regional economic vitality while minimizing the need for long commutes.

However, natural resource industries, particularly in agricultural and forestry sectors, necessitate special considerations for housing. To address these needs, Skagit County is collaborating with cities to provide housing options in UGAs near concentrations of employment in these industries. This joint planning effort ensures that farmworkers, both year-round and seasonal, have access to suitable housing, which is a key component of the County's broader housing initiative.

A major ongoing initiative for the County is the development and provision of farmworker housing, which is critical to the local economy. This initiative will continue to progress through 2045 to accommodate the growing demand for housing in these specialized sectors.

In summary, Skagit County's comprehensive plan focuses on aligning housing growth with employment opportunities within UGAs, while also addressing the unique needs of workers in natural resource industries through targeted housing initiatives. This balanced approach is aimed at fostering sustainable growth that benefits both residents and employers alike.

Final 2045 Employment Allocat					
			2022-2045 Projected Employment		
			Growth		
	2022	2045 Initital	Amount	Percent of	Percent of
	Employment	Employment		Total	Growth by
Urban Growth Areas	Estimates	Allocations		Growth	Area
Anacortes	9,503	12,648	3,145	15.3%	33.1%
Burlington	11,640	17,410	5,770	28.1%	49.6%
Mount Vernon	18,781	23,559	4,778	23.3%	25.4%
Sedro-Woolley	4,640	7,040	2,400	11.7%	51.7%
Concrete	391	506	115	0.6%	29.4%
Hamilton	466	489	23	0.1%	4.9%
La Conner	1,020	1,905	885	4.3%	86.8%
Lyman	56	76	20	0.1%	35.7%
Bayview Ridge	2,962	4,901	1,939	9.4%	65.5%



### Comprehensive Plan

2025-2045

7: Housing

#### Preface

- 1 Contents
- 2 Land Use
- 3 Rural
- 4 Natural Resource Lands
- 5 Environment
- 6 Shoreline
- 7 Housing
- 8 Transportation
- 9 Utilities
- 10 Capital Facilities
- 11 Economic

  Development
- 12 Climate and Resiliency
- 13 Implementation

**Appendices** 

162

Swinomish		1,140	1,579	439	2.1%	38.5%
	UGA Subtotal	50,599	70,113	19,514	95.1%	N/A
Rural (outside of UGA's)		8,972	9,987	1,015	4.9%	11.3%
	Grand Total	59,571	80,100	20,529	100.0%	N?A

### Consideration for the Role of ADUs

Skagit County plans to allow Accessory Dwelling Units (ADUs) throughout all zones that permit single-family housing. This initiative is part of the County's strategy to address the need for affordable housing while providing property owners with new opportunities to generate income and accommodate family members or new residents.

By enabling ADUs, the County aims to offer more affordable housing options, particularly for those seeking smaller, more affordable living spaces. At the same time, property owners can benefit from the potential rental income that ADUs provide. This flexibility also supports long-term housing solutions for families and individuals, whether it's for extended family members, new residents, or other community members in need of housing.

Overall, the provision of ADUs is an important step in supporting the County's goal of increasing affordable housing availability while empowering property owners to take advantage of new opportunities for growth and community support.

### Affordable Housing Strategy

Skagit County's Affordable Housing Strategy is designed to address both the immediate and long-term housing needs of the community, focusing on increasing housing inventory and maintaining affordable housing availability through a combination of programs and partnerships.

A key component of this strategy is the Skagit County HOME Consortium, which is a collaboration between Skagit, Island, and Whatcom Counties. This program helps increase the supply of affordable housing by leveraging federal funds and working with nonprofit and housing development partners. The HOME Consortium ensures that funding supports the development of new affordable housing projects and that existing affordable housing units remain available for low-income residents.



7: Housing

♦ Adequate Provisions

#### Preface

- 1 Contents
- 2 Land Use
- 3 Rural
- 4 Natural Resource Lands
- 5 Environment
- 6 Shoreline
- 7 Housing
- 8 Transportation
- 9 Utilities
- 10 Capital Facilities
- 11 Economic

  Development
- 12 Climate and Resiliency
- 13 Implementation

**Appendices** 

163

In addition to the HOME Consortium, Skagit County has launched the North Star Project, a multi-year initiative aimed at transforming homelessness, housing, and behavioral health services in the County. This project addresses the growing crisis of homelessness and behavioral health issues, which are often interconnected, by creating a coordinated, countywide approach. Through the North Star initiative, Skagit County is developing a shared vision and framework to integrate services across multiple sectors, from housing to behavioral health, and leverage resources more effectively.

The North Star Project includes several phases. In its initial phase, it focused on gathering input from local leaders and mapping the current state of resources and gaps. In later phases, the project aims to implement a governance structure for behavioral health and homelessness services, allowing for better coordination and outcomes. A critical aspect of this project is its ability to attract and leverage significant funding. Over the next decade, Skagit County expects to access over \$150 million in behavioral health and homelessness funding, which will directly support housing and support services for residents in need.

One of the tangible outcomes of the North Star Project is the creation of Martha's Place, Skagit's first permanent supportive housing development, which is already providing long-term housing for individuals experiencing homelessness. In addition, the County has secured \$17 million from the Washington State Legislature to expand the Skagit STAR Center, enhancing treatment services for adults with substance use and mental health disorders.

These programs work together to address the root causes of housing instability and homelessness, offering a comprehensive approach to housing affordability. By increasing housing inventory through the HOME Consortium and improving access to supportive housing and services through the North Star Project, Skagit County is making significant progress in providing affordable housing solutions for low-income residents, with a focus on sustainable support until 2045.

Skagit County's affordable housing strategy is designed to make the most of the County's existing land capacity while providing new housing opportunities within its current land use boundaries as of 2025. The strategy focuses on three main approaches: expanding housing types in certain rural areas, promoting accessory dwelling units (ADUs), and concentrating high-density housing within Urban Growth Areas (UGAs) in coordination with cities.

At the beginning of the comprehensive plan update process, Skagit County worked closely with cities to direct high-density housing to UGAs, where urban services and infrastructure are already in place. This focus on high-density housing in urban areas is intended to accommodate a portion of the demand for affordable and low-income housing. By targeting development within these areas, the County can ensure that growth is efficient and that affordable housing is available where services like transportation, water, and sewer systems are already established.



7: Housing

⋄ Role of the County ⋄

#### Preface

- 1 Contents
- 2 Land Use
- 3 Rural
- 4 Natural Resource Lands
- 5 Environment
- 6 Shoreline
- 7 Housing
- 8 Transportation
- 9 Utilities
- 10 Capital Facilities
- 11 Economic

  Development
- 12 Climate and Resiliency
- 13 Implementation

**Appendices** 

164

In addition to concentrating development in UGAs, Skagit County is also providing opportunities for new housing types in limited areas designated for more intense rural development. These areas allow for slightly higher density housing options, which helps meet the demand for housing while maintaining the rural character of Skagit County.

The strategy also encourages the use of accessory dwelling units (ADUs), which offer a flexible solution for affordable housing. ADUs can be built on existing properties, providing additional housing options for family members, renters, or other residents in need, without requiring major land use changes or expansion into undeveloped areas.

Through these approaches, Skagit County's affordable housing strategy aims to increase housing availability within the County's existing land use designations, while preserving rural areas and ensuring that growth is directed toward areas with the necessary infrastructure. This strategy is designed to support the development of affordable housing, reduce housing costs, and create sustainable communities for current and future residents.

## Role of the County

Skagit County has the opportunity to play a role in shaping policies around housing issues in the region and to work alongside cities to achieve a vision of securing housing for all residents that is affordable, encourages preservation of existing housing stock, and provides a variety of options.

The County has allocated growth to all jurisdictions in accordance with GMA provisions to provide adequate land for housing to meet the anticipated population growth. The County and cities apply zoning at appropriate densities to promote a variety of housing types. The County and cities authorize land use and building permits for single family and attached housing, where appropriate. While the County's share of rural growth is appropriately limited and the majority of housing will be in Urban Growth Areas, the County can play a role in providing diverse rural housing choices through zoning and incentives for manufactured homes, accessory dwelling units or duplexes, farmworker housing such as temporary housing that would not remove long-term productive agricultural lands, and a range of rural single family densities including Conservation and Reserve Developments (CaRDs) and infill and adaptive reuse in Limited Areas of More Intesne Rural Development. State agencies counties and cities may also surplus lands no longer needed for public purposes as a potential source of land for housing.

Skagit County has also served as a convener of housing and human service providers and strategies such as through the formation of the Skagit County Affordable Housing Advisory



7: Housing

♦ Role of the County ♦

#### Preface

- 1 Contents
- 2 Land Use
- 3 Rural
- 4 Natural Resource Lands
- 5 Environment
- 6 Shoreline
- 7 Housing
- 8 Transportation
- 9 Utilities
- 10 Capital Facilities
- 11 Economic

  Development
- 12 Climate and Resiliency
- 13 Implementation

Appendices

Committee authorized by Skagit County Commissioners' Resolution R2010-0206. This Committee has prepared an affordable housing strategy with city- and county-specific roles and recommendations, and makes recommendations on leveraging collective action. Recent efforts at collective actions include establishing a HOME Consortium as an annual grant source, for municipalities in Skagit, Island, and Whatcom Counties. Future County actions may include allocating a share of certain revenue sources for incentives to construct affordable housing. More information on the County's affordable housing strategy is provided above.

The North Star Collaborative was established in July 2022 by Skagit County Commissioners and city mayors to tackle issues like housing and behavioral health crises through a collaborative approach. It is led by a Leadership Team of county commissioners and mayors, supported by advisory groups and technical task forces. The North Star Vision is All Skagit Thriving;

- No one in our communities as to live in their car or on the street.
- Everyone can get the services they need when they need them.
- Our key partners know what North Star is and want to be a part of it.

North Star has prioritized three strategic pillars to guide their work. These include:

- Securing the necessary, sustainable resources and community support to build a resilient infrastructure that empowers us to be successful.
- Creating an effective, coordinated community-based system of care.
- And ensuring communities throughout Skagit County have access to more supply and diversity of housing optionsNorth Star will continue to work with the County and cities to influence regulatory changes across jurisdictions to promote faster housing production and help increase the supply and diversity of housing in addition to their work with exploring additional funding resources, enhance existing mechanisms for input and decision-making process, strengthen collaboration among cities and the county, andexpand the North Star network, and expanding behavioral health and recovery services.

The Skagit County Health Department provides services for those with special needs (home repair program, elder meal services, mental health services, etc.). Therefore the County will support the social service needs of households throughout the county, which can contribute to housing stability.



7: Housing

Goals and Policies
 Goals and Policies
 Goals
 G

#### Preface

- 1 Contents
- 2 Land Use
- 3 Rural
- 4 Natural Resource Lands
- 5 Environment
- 6 Shoreline
- 7 Housing
- 8 Transportation
- 9 Utilities
- 10 Capital Facilities
- 11 Economic

  Development
- 12 Climate and Resiliency
- 13 Implementation

**Appendices** 

## 166

### Goals and Policies

### **Housing Quantity**

- Goal 7A Ensure that the supply of housing types are diverse and there is sufficient land capacity to keep pace with population projection for all income groups in the County.
- policy 7A-1.1 Identify sufficient land countywide for existing and projected residential needs for moderate, low, very low, and extremely low income households including, but not limited to, middle housing, ADUs, manufactured housing, multifamily housing, group homes, emergency housing, emergency shelters, and permanent supportive housing.
- policy 7A-1.2 Permit accessory dwelling units (ADUs) in rural residential zones to provide additional housing choices for all economic levels, multi-generational, and smaller households. Allow at least two ADUs in UGAs where single family homes are permitted.

### **Housing Affordability**

- Goal 7A-2 Maintain a progressive program of financial, regulatory, and development measures that will produce opportunities for a full range of housing affordability countywide for all income groups.
- policy 7A-2.1 Work with housing producers and stakeholders in urban and rural areas to apply creative solutions to infill and development using techniques and housing options such as attached dwelling units, co-housing, home-sharing, accessory dwelling units, tiny homes, clustering, planned unit developments, lot size averaging, and middle housing consistent with the community's vision for urban growth areas and rural character.
- policy 7A-2.2 Develop explanatory materials, offer pre-application conferences, and employ other measures to facilitate the review and approval of building permit and land use applications.



### 7: Housing

#### Preface

- 1 Contents
- 2 Land Use
- 3 Rural
- 4 Natural Resource Lands
- 5 Environment
- 6 Shoreline
- 7 Housing
- 8 Transportation
- 9 Utilities
- 10 Capital Facilities
- 11 Economic

  Development
- 12 Climate and Resiliency
- 13 Implementation

Appendices

167

- policy 7A-2.3 Support low income housing programs with tools such as tax increment financing, public bond issues, grants, and low interest loan programs.
- policy 7A-2.4 Collaborate with cities by exploring incentivizes and programs that support the construction of a variety of housing types that are affordable to target income bands.
- policy 7A-2.5 Promote homeownership through various programs such as education, technical support, self-help housing efforts, and working with financial institutions.
- policy 7A-2.6 Collaborate with cities and other organizations on programs that assist residents with the ability to afford housing.
- policy 7A-2.7 Ensure zoning and subdivision regulations provide for the efficient use of lands for residential development where appropriate to increase available land supply and opportunities for affordable housing to match the demographic and economic housing needs of the County's current and projected population.
- policy 7A-2.8 Work with cities, towns, and special purpose districts, to reduce impact fees and utility fees for low income housing projects, when such fees are required.
- policy 7A-2.9 Maintain an ongoing monitoring and evaluation program to improve the process of permit review and approval, save time, and decrease costs.
- policy 7A-2.10 Work with the Skagit Council of Governments to establish a program for regular updating of the Housing Needs Assessment, including provisions to monitor and assist in providing affordable housing opportunities. The Assessment should be updated on a regular basis, several years in advance of each periodic GMA-required Comprehensive Plan update.
- policy 7A-2.11 Develop growth strategies and housing and human service programs to plan for affordable housing within the regional context. In collaboration with the cities and housing providers, address the countywide need for ownership and rental housing affordable to households with moderate, low and very-low incomes. Work towards a common goal of allocating adequate countywide housing stock affordable at or below 80 percent of the area median income (AMI), with an intentional focus on expanding the supply of housing affordable at or below 50



7: Housing

Goals and Policies
 Goals and Policies
 Goals
 G

### Preface

- 1 Contents
- 2 Land Use
- 3 Rural
- 4 Natural Resource Lands
- 5 Environment
- 6 Shoreline
- 7 Housing
- 8 Transportation
- 9 Utilities
- 10 Capital Facilities
- 11 Economic

  Development
- 12 Climate and Resiliency
- 13 Implementation

Appendices

168

percent of the AMI. Develop objectives for housing affordable to different income ranges and special needs populations.

### **Housing Quality**

- Goal 7B Strive to preserve, conserve, and enhance the existing housing stock, including historic structures and sites.
- policy 7B-1.1 Support programs and regulations that encourage the rehabilitation of housing deemed inadequate due to conditions posing a risk to human health and safety.
- policy 7B-1.2 Facilitate the rehabilitation and reuse of existing structures for housing by allowing reduced permitting fees and legal nonconforming structures to be improved within existing building footprint.
- policy 7B-1.3 Allow reuse of formerly non-residential structures for housing in mixed use developments in Limited Areas of More Intense Rural Development and Urban Growth Areas.
- policy 7B-1.4 Establish clear and objective development standards for Urban Growth Areas, Limited Areas of More Intense Rural Development, and large CaRD developments, to promote efficient, and pedestrian friendly communities.
- policy 7B-1.5 Ensure that standards or requirements for design review for ADUs are not more restrictive than those for principal units. Additionally, ensure that development regulations for middle housing are not more restrictive than those required for detached single-family residences.
- policy 7B-1.6 Manage regulatory, administrative, funding and information programs that contribute to the development and maintenance of high quality housing throughout the County.

### Housing Distribution and Accessibility

Goal 7C Strive to ensure that a variety of housing types, densities, and values can be produced in the rural area, Urban Growth Areas, and LAMIRDs appropriate to the character of the individual communities. Additionally,



7: Housing

Goals and Policies
 Goals and Policies
 Goals
 G

#### Preface

- 1 Contents
- 2 Land Use
- 3 Rural
- 4 Natural Resource Lands
- 5 Environment
- 6 Shoreline
- 7 Housing
- 8 Transportation
- 9 Utilities
- 10 Capital Facilities
- 11 Economic

  Development
- 12 Climate and Resiliency
- 13 Implementation

**Appendices** 

ensure sufficient infrastructure capacity is available to accommodate growth and provide housing opportunities for all economic segments of the population.

- policy 7C-1.1 Allow mixed residential and commercial uses in Urban Growth Areas and LAMIRDs commercial districts to promote housing affordability and availability.
- policy 7C-1.2 Allow a variety of housing types including middle housing and affordable housing options in the UGAs and LAMIRDs where public services can be made available to address changing housing needs.

### **Housing for Special Needs**

Goal 7D Ensure the availability of housing for people with special needs.

policy 7D-1.1 Allow specialized housing facilities in terms of cost, size, design, and suitability for various household types, e.g., families, people of all ages and levels of mobility, couples, single persons, and persons with disabilities or special needs. These include but are not limited to senior housing, group homes for children and adults with special needs, in appropriate zoning districts.

### Farmworker Housing

- Goal 7E Strive for an adequate supply of housing to meet the needs of farmworkers and the agricultural industry.
- policy 7E-1.1 Work in partnership with other public agencies and the private sector to ensure an adequate supply of farmworker housing.
  - (a) Support strategic actions of the Skagit Valley Farmworker Housing Trust Advisory Council to develop new farmworker housing.
  - (b) Recognize farmworker housing would occur primarily in urban areas where services are available and secondarily in rural areas when sensitively designed to minimize loss of agricultural lands of long-term commercial significance.



7: Housinខ្

#### Preface

- 1 Contents
- 2 Land Use
- 3 Rural
- 4 Natural Resource Lands
- 5 Environment
- 6 Shoreline
- 7 Housing
- 8 Transportation
- 9 Utilities
- 10 Capital Facilities
- 11 Economic

  Development
- 12 Climate and Resiliency
- 13 Implementation

Appendices

- (c) Consider the seasonal nature of farming and potential options to accommodate seasonal housing that does not permanently convert agricultural lands of long-term commercial significance.
- policy 7E-1.2 Review permit applications for farm-worker housing developments in consideration of proximity to job locations and necessary public facilities and services consistent with the Washington State Temporary Worker Housing Health and Safety Regulations (RCW 70.114A).

### Manufactured Housing

- Goal 7F Allow manufactured housing, manufactured home parks, tiny homes, and accessory dwelling units, as affordable housing solutions.
- policy 7F-1.1 Ensure that regulations regarding manufactured housing are consistent with federal and state laws.
- policy 7F-1.2 Allow manufactured housing in the same locations and at the same density as other housing. Apply development and standards in each residential zoning district equally to manufactured homes as they would apply in other residences.

### **Housing Equity**

- Goal 7G Prevent discrimination, address displacement, and mitigate past harm in the development and maintenance of housing.
- policy 7G-1.1 Collaborate with community groups, organizations, non-profits, and businesses to help vulnerable groups obtain and maintain housing.
- policy 7G-1.2 Evaluate the potential for displacement on lands proposed for rezone or redevelopment for public use.
- policy 7G-1.3 Consider the drivers of displacing low-income households and marginalized populations as a result of planning, public investments, redevelopment, and market pressures. Use strategies to mitigate displacement of these communities.



### Comprehensive Plan

2025-2045

8: Transportatior

### Preface

- 1 Contents
- 2 Land Use
- 3 Rural
- 4 Natural Resource Lands
- 5 Environment
- 6 Shoreline
- 7 Housing
- 8 Transportation
- 9 Utilities
- 10 Capital Facilities
- 11 Economic

  Development
- 12 Climate and Resiliency
- 13 Implementation

Appendices

171

## 8 Transportation

Introduction	206
Land Use Assumptions	210
Traffic Impacts to State-Owned Transportation Facilities	211
Facilities and Services Needs	211
Inventory of Existing Facilities and Services	212
Level of Service	215
Demand Forecasts	218
System Expansion Needs	218
Finance	219
Financial Capacity for Transportation Capital Investments: 2025-2045	219
Summary	
Intergovernmental Coordination	221
Demand Management	
Non-Motorized Transportation	222
GMA Mandate	223
Regional Transportation Policies	225
Goals and Policies	
System Management	
Level of Service	
Public Transportation Coordination	
Passenger Rail Transportation	
Ferry Service	
Non-Motorized Transportation Network	
Freight and Economic Development	
Tourism and Recreation	232
Scenic Highways	
Traffic Safety	233
Road Maintenance and Monitoring	234



8: Transportation

♦ Introduction ♦

#### Preface

- 1 Contents
- 2 Land Use
- 3 Rural
- 4 Natural Resource Lands
- 5 Environment
- 6 Shoreline
- 7 Housing
- 8 Transportation
- 9 Utilities
- 10 Capital Facilities
- 11 Economic

  Development
- 12 Climate and Resiliency
- 13 Implementation

**Appendices** 

Demand and System Management	234
Land Use and Development	235
Concurrency	236
Implementation and Intergovernmental Coordination	23
Canital Improvements	238

### Introduction

Transportation is an important issue that affects daily life for people living in the Skagit Valley and influences the local, regional, and state economy, overall quality of life, and the environment. Other factors, such as land use, functional classification, and development patterns, influence the overall design, funding and efficiency of the transportation system. A safe, efficient, and cost-effective transportation system is a priority for Skagit County. The periodic Comprehensive Plan update provides an opportunity to analyze the existing system, identify needs, develop funding and strategies for implementation of improvements, and establish goals and policies that meet the needs and desires of the County.

The Growth Management Act (GMA) has very specific requirements for comprehensive plan transportation elements. To meet these requirements, Skagit County has adopted the **Transportation Element Technical Appendix** that including a transportation inventory, travel forecasts based on land use assumptions, Multimodal Level of Service (MMLOS) standards, active transportation, current and future transportation improvement needs, and a transportation financial plan in addition to other GMA requirements. In this element, the transportation goals and policies are presented. Together with the Transportation Element Technical Appendix, the goals and policies provide the basis for transportation infrastructure decisions pursuant to the GMA. Since transportation infrastructure and services are also provided by the state and the cities and towns, the Skagit County Transportation Element is intended to complement those other systems and networks.

The Transportation Element is based on the following documents:

• Skagit County Transportation Element Technical Appendix, including the County's Non-Motorized Transportation Plan.



8: Transportation

♦ Introduction ♦

#### Preface

- 1 Contents
- 2 Land Use
- 3 Rural
- 4 Natural Resource Lands
- 5 Environment
- 6 Shoreline
- 7 Housing
- 8 Transportation
- 9 Utilities
- 10 Capital Facilities
- 11 Economic

  Development
- 12 Climate and Resiliency
- 13 Implementation

**Appendices** 

173

 Skagit County Capital Facilities Plan (CFP). The CFP contains information and policies regarding financing, level of service, and implementation of capital improvement projects.

Three aspects of the Transportation Element—which like the rest of the Comprehensive Plan looks out over 20 years—have a direct bearing on transportation project programming and funding through the Six-Year Transportation Improvement Program (Six-Year TIP). These are:

- Transportation goals and policies;
- Existing and future transportation needs (based on Level of Service); and
- The 20-year transportation financial plan.

The transportation goals and policies are used to give general direction for transportation improvement investments. Along with the County's Priority Array, which prioritizes road segments primarily based on physical deficiencies, Level of Service based transportation needs, Annual Bridge Report, County Safety Plan, and other factors are used to select potential projects. The Transportation Element's 20-year transportation financial plan is used to produce a financially feasible six-year transportation program. Thus, the Transportation Element provides a framework for use in making transportation investment decisions.

The Comprehensive Plan's Transportation Element reflects the County's long-term transportation vision and plan and travel demand model forecasts are based on the same 20-year population and employment projections used in other portions of the Comprehensive Plan. The Transportation Element must include a list of proposed projects – for both motorized and active transportation – that illustrates how the County intends to meet anticipated future transportation needs. The 20-year project list is typically more conceptual in nature than projects in the County's Six-Year TIP, but must include enough detail to allow the County to generate cost estimates, and a reasonable 20-year transportation financial plan.

Projects proposed for inclusion in the Comprehensive Plan can come from a variety of sources, including input from members of the public, the Board of County Commissioners, the Public Works Department or other County departments, and adopted County plans such as the Comprehensive Parks and Recreation Plan. Projects may be added to the Comprehensive Plan through annual or periodic updates. Proposed projects are released for public review and comment and a public hearing before the Planning Commission along with other proposed



8: Transportation

♦ Introduction ♦

#### Preface

- 1 Contents
- 2 Land Use
- 3 Rural
- 4 Natural Resource Lands
- 5 Environment
- 6 Shoreline
- 7 Housing
- 8 Transportation
- 9 Utilities
- 10 Capital Facilities
- 11 Economic

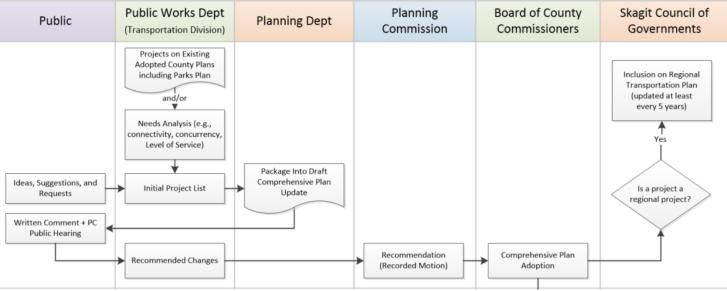
  Development
- 12 Climate and Resiliency
- 13 Implementation

**Appendices** 

174

Comprehensive Plan amendments. The Planning Commission forwards a recommendation to the Board of County Commissioners on the proposed amendments including proposed transportation projects. The Board of County Commissioners makes the final decision on inclusion. Once adopted into Skagit County's Comprehensive Plan, transportation projects that are regionally significant are forwarded to the Skagit Council of Governments for inclusion in the Regional Transportation Plan.

## Transportation (Motorized and Active) Project Planning Flow Chart: Comprehensive Plan (20-Year Planning Period, 10-Year Updates)



The Comprehensive Plan's Transportation Element forms the basis for the County's Six-Year Transportation Improvement Plan (TIP). Pursuant to RCW 36.81.121, the Six-Year TIP is updated annually. The Public Works Department produces a draft TIP that includes projects retained from the previous year, plus any additions or deletions, and a short description of each project. Projects are drawn from the Comprehensive Plan and other adopted County plans, including the adopted 14-year Ferry Capital Improvement Plan and Parks and Recreation Plan, or are generated from staff needs analysis. Public Works holds an informational meeting for the public to comment on the draft plan, makes any revisions, and sends the draft documents to the Planning Commission for review, public hearing, and recommendation.

Then the Board of County Commissioners holds its own a public hearing on the proposed TIP, and adopts the TIP prior to adoption of the County budget. The TIP is then sent to the Skagit Council of Governments (SCOG) where regionally significant and/or federally funded projects are



8: Transportation

♦ Introduction ♦

### Preface

- 1 Contents
- 2 Land Use
- 3 Rural
- 4 Natural Resource Lands
- 5 Environment
- 6 Shoreline
- 7 Housing
- 8 Transportation
- 9 Utilities
- 10 Capital Facilities
- 11 Economic

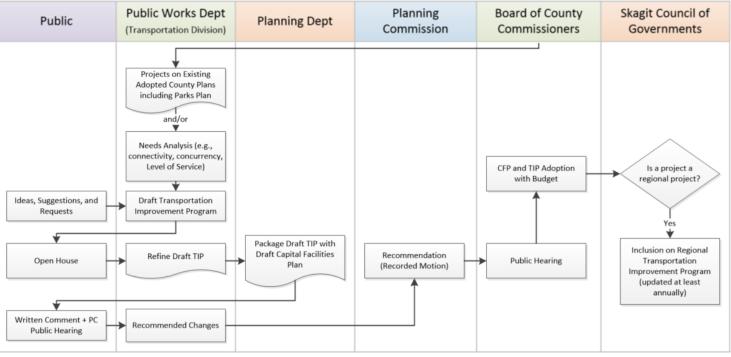
  Development
- 12 Climate and Resiliency
- 13 Implementation

**Appendices** 

175

compiled from the TIPs of other municipalities into the Regional TIP (RTIP). SCOG sends the RTIP to the Washington State Department of Transportation where it is combined into the State TIP.

Transportation (Motorized and Active) Project Planning Flow Chart: Transportation Improvement Program (6-Year Planning Period, Annual Updates)



This section summarizes the key aspects of current and projected transportation conditions and needs for which Skagit County is obliged to plan for. GMA requires that transportation plan elements include the following:

- Land use assumptions used in estimating travel;
- Estimated traffic impacts to state-owned transportation facilities;
- Facilities and service needs;
- Financing;
- Intergovernmental coordination; and
- Demand management; and
- A Pedestrian and bicycle component.



8: Transportation

♦ Land Use Assumptions ♦

#### Preface

- 1 Contents
- 2 Land Use
- 3 Rural
- 4 Natural Resource Lands
- 5 Environment
- 6 Shoreline
- 7 Housing
- 8 Transportation
- 9 Utilities
- 10 Capital Facilities
- 11 Economic

  Development
- 12 Climate and Resiliency
- 13 Implementation

**Appendices** 

176

Each of these major requirements is described below. The method used by the County to comply with the GMA requirements involves managing a complex and inter-related group of complementary studies, plans, inventories, and standards. In addition to the analyses and documentation prepared by the County, the State of Washington, the cities and towns and the Skagit Council of Governments also maintain similar plans that need to be acknowledged. While the rural road network is the primary transportation mode that the County is responsible for managing, the County through its Comprehensive Plan also acknowledges and addresses the needs for active transportation, public transportation, aviation, and marine transportation. Outreach efforts for the Comprehensive Plan Update in 2007, 2016, and 2024 have all indicated a concern for increased vehicle traffic congestion, as well as active transportation within the urban areas of the County. Over the next 20 years, the County will need to increase investment in multimodal transportation projects within or connected to the urban areas, in partnership with the cities and towns, state, and federal governments.

### Land Use Assumptions

The operation of the County multimodal transportation network must be adequate to meet the travel demands created by residents, businesses, and visitors. The comprehensive plan land use designations for all jurisdictions provide the basis for estimating future travel. While each jurisdiction and transportation provider are responsible for developing their own transportation plan, there is also a need for consistency among them, to the extent that the need for facilities in one jurisdiction frequently is affected by the demand created from growth in neighboring jurisdictions. In this regard, regional coordination is the key. In the regional transportation model maintained by the Skagit Council of Governments, the entire County is divided into transportation analysis zones (TAZs). These are geographic areas based on census tracts, city limits, physical features, and other boundaries. TAZs are smaller in urbanized areas than in rural areas due to the relative concentration of population. Land use, housing, and employment data for the TAZs are the building blocks for assessing the future transportation system demands that result from growth.

The analysis that creates the 20-year picture requires assumptions to be made about future multimodal travel behaviors as well as the realities for maintaining multimodal level of service standards within anticipated funding and the feasibility of implementing construction programs within the context of other public policies.



8: Transportation

#### Preface

- 1 Contents
- 2 Land Use
- 3 Rural
- 4 Natural Resource Lands
- 5 Environment
- 6 Shoreline
- 7 Housing
- 8 Transportation
- 9 Utilities
- 10 Capital Facilities
- 11 Economic

  Development
- 12 Climate and Resiliency
- 13 Implementation

Appendices

The Countywide Planning Policies allocate the adopted population and commercial/industrial employment targets among the various Skagit County jurisdictions. Comprehensive plan policies distribute that growth to urban and rural areas using residential densities and non-residential land use intensities of each jurisdiction's adopted zoning. This provides the starting point for estimating how future residents and employees will use the multimodal transportation system.

### Travel Impacts to State-Owned Transportation Facilities

The Skagit 2045 Regional Transportation Plan (RTP) identifies the effects of growth on the regional transportation system including state routes and county and city roads. As described in the RTP, the plan is a link between the local agency transportation plans and the Washington State Transportation Plan (WTP) administered by the Washington State Department of Transportation (WSDOT).

The allocation of land use based on Countywide Planning Policies assigns most of the planned growth within existing urban areas. Vehicular travel demand from Skagit County areas outside cities is expected to have minimal impacts on either County or state-owned transportation facilities, but additional active transportation improvements will be needed on both County and State transportation facilities. Local city comprehensive plans also highlight impacts to, and needs on, state routes based on their respective multimodal travel demands.

Both the State and Skagit County have traffic count programs that also incorporate city counts that monitor vehicle traffic on their respective roads. Once the traffic count data is compiled it is sent to the Skagit Council of Governments to be incorporated into the Skagit County regional travel demand model.

Both WSDOT and Skagit County are required by law to meet the requirements of the Manual on Uniform Traffic Control Devices (MUTCD) as adopted by the State of Washington. This requirement for both agencies usually results in agreement to solutions on intersecting roadways. Normally, WSDOT takes the lead for projects on State Routes but may require financial participation by other jurisdictions through interlocal agreements. Historically, this participation has often been based on proportional traffic volume contribution from the respective agencies. Funding partnerships for active transportation facilities may need to be negotiated on a case-bycase basis.



- 8: Transportation
- ♥ Facilities and Services
  Needs
  ♥

#### Preface

- 1 Contents
- 2 Land Use
- 3 Rural
- 4 Natural Resource Lands
- 5 Environment
- 6 Shoreline
- 7 Housing
- 8 Transportation
- 9 Utilities
- 10 Capital Facilities
- 11 Economic

  Development
- 12 Climate and Resiliency
- 13 Implementation

**Appendices** 

178

### Facilities and Services Needs

Along with the land use assumptions, the other building block of estimating the need for improvements to the transportation facilities and services is a cascading series of five steps.

### **Transportation System Inventory**

### Existing Facilities and Services

Skagit County's transportation system is comprised of a variety of transportation facility types which were inventoried in conjunction with the update of this Transportation Plan. The inventory summarizes the key components of the existing transportation system serving Skagit County and covers elements of the street system, traffic controls, traffic volumes, traffic operations, transportation safety, freight movement, transit service and facilities, pedestrian and bicycle facilities, and air travel. The inventory is presented using maps, figures, and descriptions to provide a foundation for identifying and prioritizing transportation improvement projects and programs to support the County's vision.

The County's transportation network consists of highways and streets, pedestrian and bicycle facilities, and transit service, as well as the Guemes Island Ferry. Freight and goods, which are vital to the region's economic development, are carried by trucks and rail lines. Following a description of the street system, subsequent sections describe freight, public transit, active modes, and air travel within Skagit County.

The County maintains an ongoing database of current conditions of the County roadway network and the Guemes Ferry system, including an inventory with extensive information on the condition, utilization, and shortfalls that exist. In addition to supporting planning, this information is used to program on-going maintenance of the system. Much of this information is available in the Technical Appendix to this Transportation Element.

### Roadway Network

The roadway network provides mobility and access for a range of travel modes and users. The functional classification system, traffic volumes, transportation safety, and traffic operations at key intersections are summarized within this section. This inventory and analysis of the roadway network's existing conditions provides background for identifying potential transportation



# Comprehensive Plan 2025-2045

- 8: Transportation
- ♣ Facilities and Services
  Needs
  ♦

### Preface

- 1 Contents
- 2 Land Use
- 3 Rural
- 4 Natural Resource Lands
- 5 Environment
- 6 Shoreline
- 7 Housing
- 8 Transportation
- 9 Utilities
- 10 Capital Facilities
- 11 Economic

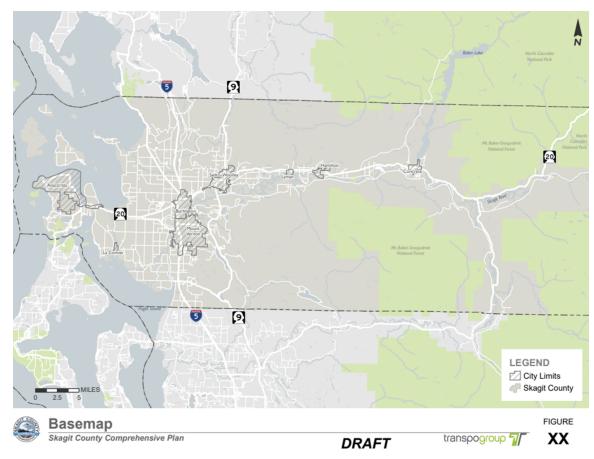
  Development
- 12 Climate and Resiliency
- 13 Implementation

**Appendices** 

179

improvements and programs. Figure 8-1 shows the existing transportation system serving the County.

The roadway network in unincorporated Skagit County includes approximately 800 miles of publicly owned and maintained County roads and approximately 275 miles of private roads. Additional road miles are located in incorporated cities that are not maintained by the County. Traffic on County roads outside of the highways and arterials is fairly moderate. Nearly half of the roads carry fewer than 250 vehicle-trips per 24-hour day on average (ADT). About 10% of the roads carry more than 2,000 ADT, and fewer than 2% carry more than 5,000 ADT.



33

Source: Skagit County, 2015.



- 8: Transportation
- ♦ Facilities and Services
  Needs

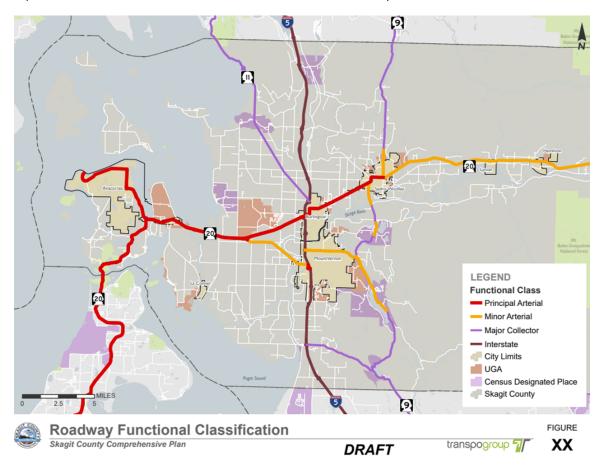
### Preface

- 1 Contents
- 2 Land Use
- 3 Rural
- 4 Natural Resource Lands
- 5 Environment
- 6 Shoreline
- 7 Housing
- 8 Transportation
- 9 Utilities
- 10 Capital Facilities
- 11 Economic

  Development
- 12 Climate and Resiliency
- 13 Implementation

Appendices

Skagit County follows the federal functional classification system to organize its roadways into a hierarchy, depending on the roadways traffic volume and intended function. The federal government's functional classification system further divides Counties into "urban" and "rural" designations and provides a classification framework to categorize all the streets, roads, and highways within each. Cities within "urban" areas over 5,000 in population are required by the federal government to functionally classify their streets based on the urban classifications. Streets in the smaller cities and towns are included in the "rural" functional classification that covers all areas outside of "urban" areas. All but one of the rural functional classifications have equivalent classifications in the urban functional classification system.





8: Transportatior

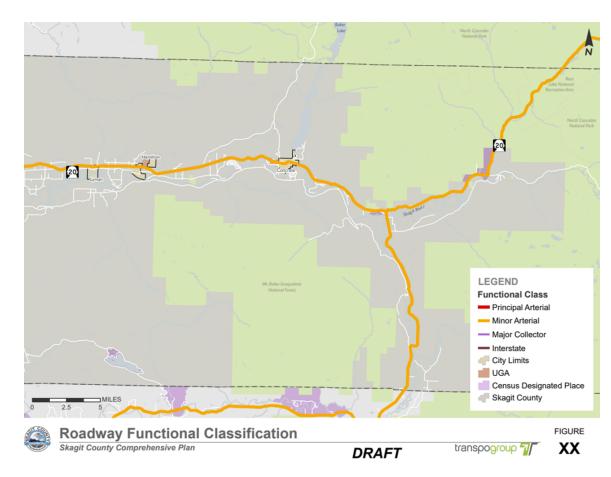
#### Preface

- 1 Contents
- 2 Land Use
- 3 Rural
- 4 Natural Resource Lands
- 5 Environment
- 6 Shoreline
- 7 Housing
- 8 Transportation
- 9 Utilities
- 10 Capital Facilities
- 11 Economic

  Development
- 12 Climate and Resiliency
- 13 Implementation

**Appendices** 

181



Skagit County uses the Federal Functional Classification System for roadways, as listed in Table 1. Roadway types serve different functions, ranging from prioritizing mobility versus prioritizing access to adjacent land uses. Higher classifications (e.g. freeways and arterials) provide a high degree of mobility, serve to facilitate regional travel and the transport of freight and goods, and generally have limited access to adjacent land uses, accommodating higher traffic volumes and travel speeds. Conversely, lower classifications (e.g. local access streets) provide a high degree of access to adjacent land uses and are not intended to serve through traffic, carrying lower traffic volumes at lower speeds. Collector streets, both major and minor, provide a more balanced emphasis on traffic mobility and access to destinations, and provide critical linkage between higher and lower classes of roadways. Table 1 provides an overview of the existing roadways in unincorporated areas of Skagit County classified as freeways and expressways, primary arterials, minor collectors, and collectors. The County's roadway network also includes local access roads, over half of the road miles in Skagit County are local access roads.



8: Transportation

Specification Facilities and Services

Needs Specification 
Needs

#### Preface

- 1 Contents
- 2 Land Use
- 3 Rural
- 4 Natural Resource Lands
- 5 Environment
- 6 Shoreline
- 7 Housing
- 8 Transportation
- 9 Utilities
- 10 Capital Facilities
- 11 Economic

  Development
- 12 Climate and Resiliency
- 13 Implementation

Appendices

Table 1. Federal Functional Classification (FCC) of County Roadways				
FCC Description	FCC Code	<b>County Miles</b>		
Rural Classifications				
Rural Other Principal Arterial	02	0		
Rural Minor Arterial	06	9.4		
Rural Major Collector	07	157.4		
Rural Minor Collector	08	153.1		
Rural Local Access	09	371.5		
Rural	Total	691.4		
<b>Urban Classifications</b>				
Urban Other Freeway/Expressway	12	0		
Urban Other Principal Arterial	14	0.5		
Urban Minor Arterial	16	17.5		
Urban Major Collector	17	13.9		
Urban Minor Collector	18	5.0		
Urban Local Access	19	71.7		
Urban	Total	108.6		
Combined	Total	800.0		

There are different factors that come into play in the designation of an appropriate classification for a specific roadway. The most important factor is the nature of the traffic that is served. For instance, a large portion of traffic that is served by SR-20 west of I-5 has an origin or destination outside of the County. Thus, the facility should receive a high classification. Other considerations when selecting the appropriate roadway designation include the physical characteristics of the existing facility, the volume of traffic served, and the distance to the next roadway of the same classification or overall distribution of roadway classifications throughout the network. There are also parameters as to the percentage of the total county system that should fall under each classification.



8: Transportation

♦ Facilities and Services
Needs

#### Preface

- 1 Contents
- 2 Land Use
- 3 Rural
- 4 Natural Resource Lands
- 5 Environment
- 6 Shoreline
- 7 Housing
- 8 Transportation
- 9 Utilities
- 10 Capital Facilities
- 11 Economic

  Development
- 12 Climate and Resiliency
- 13 Implementation

Appendices

Table 2. State Highway Federal Functional Classification (FCC)					
Highway	FCC Description	FCC Code	WSDOT Miles		
I-5	Interstate		24.97		
SR9	Minor & Major Collector	01/11	29.15		
SR 11	Major Collector	07/17	14.11		
SR 20	Other Freeway; Other Principal; Minor Arterial	12/02/12/06	74.59		
SR 20	Minor Arterial	06/16	11.94		
SR 20 Spur	Other Freeway; Other Principal Arterial	12/14	7.78		
SR 530	Major Collector	07/17	14.96		
SR 534	Major Collector	07/17	5.08		
SR 536	Minor Collector	06/16	5.38		
SR 538	Minor Collector	06/16	3.67		
	Total		191.63		

### Freight and Goods Network

#### Trucks

Skagit County has designated freight corridors within the Freight and Goods Transportation System (FGTS), as depicted in Figure 8-4, and including:

- T-1: more than 10 million tons per year
- T-2: 4 million to 10 million tons per year
- T-3: 300,000 to 4 million tons per year
- T-4: 100,000 to 300,000 tons per year
- T-5: at least 20,000 tons in 60 days and less than 100,000 tons per year.



# Comprehensive Plan 2025-2045

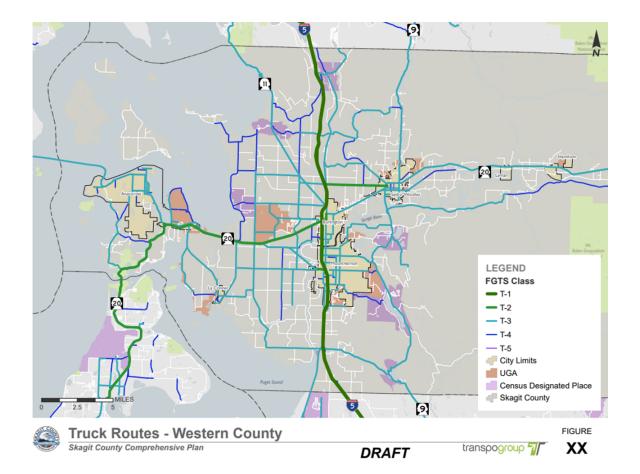
- 8: Transportation
- ♥ Facilities and ServicesNeeds

#### Preface

- 1 Contents
- 2 Land Use
- 3 Rural
- 4 Natural Resource Lands
- 5 Environment
- 6 Shoreline
- 7 Housing
- 8 Transportation
- 9 Utilities
- 10 Capital Facilities
- 11 Economic

  Development
- 12 Climate and Resiliency
- 13 Implementation

Appendices





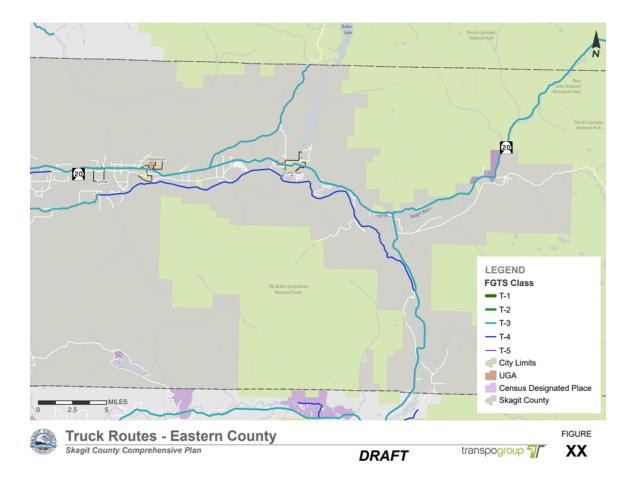
- 8: Transportatior

#### Preface

- 1 Contents
- 2 Land Use
- 3 Rural
- 4 Natural Resource Lands
- 5 Environment
- 6 Shoreline
- 7 Housing
- 8 Transportation
- 9 Utilities
- 10 Capital Facilities
- 11 Economic

  Development
- 12 Climate and Resiliency
- 13 Implementation

Appendices



For rural Skagit County, the facilities with the highest FGTS designations include the entire length of I-5 (Tier 1), and SR-20 from I-5 to Anacortes (Tier 2 to Anacortes, Tier 3 for the SR20 Spur). SR-20 from Burlington to Anacortes carries an estimated 10,000,000 annual tonnage and is considered Tier 2. Cook Road from I-5 to Sedro-Woolley is designated as Tier 2. The majority of Skagit County's FGTS designations are within the range of 3,000,000 to 4,000,000 tons per year. The remaining state highways in the County along with a number of County roads are not included in the FGTS system. In the cities, the streets receiving FGTS designation tend to be those with the highest functional classifications.



- 8: Transportation

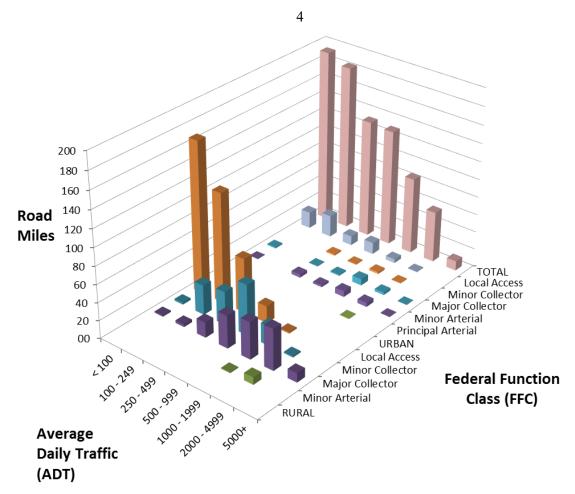
#### Preface

- 1 Contents
- 2 Land Use
- 3 Rural
- 4 Natural Resource Lands
- 5 Environment
- 6 Shoreline
- 7 Housing
- 8 Transportation
- 9 Utilities
- 10 Capital Facilities
- 11 Economic

  Development
- 12 Climate and Resiliency
- 13 Implementation

Appendices

186



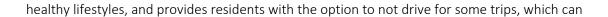
Source: Skagit County, 2015.

### Other Motorized Transportation Facilities

Skagit County owns and operates a ferry system including a vessel and terminals in Anacortes and Guemes Island. Skagit Transit is a public agency funded by the County and several of the cities that provides transit service in some portions of the County. Rail and marine transportation facilities within Skagit County are owned and operated by the ports or private companies

### Active Transportation Network

Active transportation (aka non-motorized transportation) refers to human-powered travel, such as walking, biking, and rolling for wheelchairs, scooters, skateboards, and other mobility devices. A network of facilities for active transportation travel enhances community access, promotes





### Comprehensive Plan

2025-2045

#### 8: Transportation

♣ Facilities and Services
Needs

#### Preface

- 1 Contents
- 2 Land Use
- 3 Rural
- 4 Natural Resource Lands
- 5 Environment
- 6 Shoreline
- 7 Housing
- 8 Transportation
- 9 Utilities
- 10 Capital Facilities
- 11 Economic
  Development
- 12 Climate and Resiliency
- 13 Implementation

Appendices

187



- 8: Transportation
- ♥ Facilities and Services
  Needs
  ♥

#### Preface

- 1 Contents
- 2 Land Use
- 3 Rural
- 4 Natural Resource Lands
- 5 Environment
- 6 Shoreline
- 7 Housing
- 8 Transportation
- 9 Utilities
- 10 Capital Facilities
- 11 Economic

  Development
- 12 Climate and Resiliency
- 13 Implementation

**Appendices** 

188

help to reduce vehicle miles travelled and greenhouse gas emissions. The GMA requires that the Transportation Element include an active transportation component that includes collaborative efforts to identify and designate planned facility improvements for ADA, pedestrian, and bicycle travel that address and encourage enhanced community access, promotion of healthy lifestyles, and reduction of vehicle miles traveled and greenhouse gas emissions.

#### **ADA Transition Plan**

Skagit County has completed a comprehensive evaluation of its ADA facilities and policies related to the public rights-of-way to determine what types of access barriers exist for individuals with disabilities. The ADA Transition Plan will be used to help guide future planning and implementation of necessary accessibility improvements to remove physical barriers in the public right of way.

### Walking and Bicycling

The two modes of travel which have traditionally been considered for active transportation networks and facility improvements are walking and bicycling. In rural, recreational, and low-density areas, equestrian travel is sometimes included as well. GMA requires that jurisdictions adopt ADA Transition Plans to ensure that ADA access and compliance is integrated into active transportation plans. Skagit County completed a 2024 ADA Transition Plan, which will be implemented with all new transportation projects.

Active transportation modes represent important travel options, but the planning for and development of facilities to accommodate them has generally not been a priority in the past. Future transportation decisions in Skagit County must include consideration for the accommodation of active transportation needs and GMA requires multimodal LOS standards to gauge the connectivity and completeness of active transportation networks.

#### The Skagit County Non-Motorized Transportation Plan

In 2004, the Skagit County Non-Motorized Transportation Plan (NMTP) was adopted into the Transportation Systems Plan by the Board of County Commissioners (Ordinance O20040009). The Skagit NMTP addresses and makes recommendations for walking, biking, rolling, and to a lesser extent, travel on horseback. The long-term goal is to complete a safe, connected, convenient, cost-efficient, and countywide non-motorized transportation network.



8: Transportation

♥ Facilities and Services
Needs
♥

#### Preface

- 1 Contents
- 2 Land Use
- 3 Rural
- 4 Natural Resource Lands
- 5 Environment
- 6 Shoreline
- 7 Housing
- 8 Transportation
- 9 Utilities
- 10 Capital Facilities
- 11 Economic

  Development
- 12 Climate and Resiliency
- 13 Implementation

**Appendices** 

189

The County has also invested in two unused railroad corridors that provide opportunities for the development of some major active transportation facilities in the County. One includes parts of an abandoned Burlington Northern Railroad (BNRR) line running north-south along SR 9 between Snohomish County and Sedro-Woolley, which links up to the Centennial Trail in Snohomish County. Currently a ½-mile section of the Centennial trail is open for public use in Skagit County. The trail head is off State Route 9 in south Lake McMurray. The trail ends at the Snohomish County line and is posted. The other railroad corridor includes a 23-mile stretch of an unused BNRR line between Sedro-Woolley and Concrete which is under a rail banking agreement under rails to trails conservancy as per federal legislation. (Through rail banking, the right of way is retained, intact, by one jurisdiction. The railroad then retains the right to reacquire the line for rail use in the future.) The Cascade Trail is located on this railroad corridor.

The 2024 Skagit County Bike Map, was created and approved by local agencies other than Skagit County and was published by SCOG. This Bike map identifies existing on and off-street bike routes in the County including regional bike routes. The map classifies routes based on shoulder width and traffic volumes. Major bike routes include the Coast to Salish Route, the Coast to Cascades Route, the Coast Millennium Route, and the Cascade Trail. The existing system of bike routes provides major connections east to west and north to south with links to adjacent counties. It is important to clarify that a bicycle "route" may not include designated bicycle "facilities." Similarly, the 2021 Skagit County Walking Trail Guide, was created and approved by local agencies other than Skagit County and published by SCOG, maps and identifies existing walking and trail opportunities in Skagit County and provides basic information for users to locate and use them. The map also highlights trail systems in Anacortes, Burlington, Mount Vernon and at the Port of Skagit.

As shown in Figures XX and XX, there are currently only a few facilities in unincorporated Skagit County that are built or specifically designated for active transportation usage. Except for the Cascade Trail parallel to SR 20 and the Padilla Bay Trail, active transportation facilities for use in unincorporated Skagit County are limited to four- to six-foot-wide shoulders along State highways and County roads. Many of these roads have high traffic volumes, high vehicle speeds, and no physical separation between fast moving vehicles and slower moving bicycles to make them feel safe or comfortable for use by people walking, biking, or rolling.



# Comprehensive Plan 2025-2045

8: Transportatior

♣ Facilities and Services
Needs

#### Preface

- 1 Contents
- 2 Land Use
- 3 Rural
- 4 Natural Resource Lands
- 5 Environment
- 6 Shoreline
- 7 Housing
- 8 Transportation
- 9 Utilities
- 10 Capital Facilities
- 11 Economic

  Development
- 12 Climate and Resiliency
- 13 Implementation

Appendices

190





### Comprehensive Plan

2025-2045

- 8: Transportatior
- ♥ Facilities and ServicesNeeds

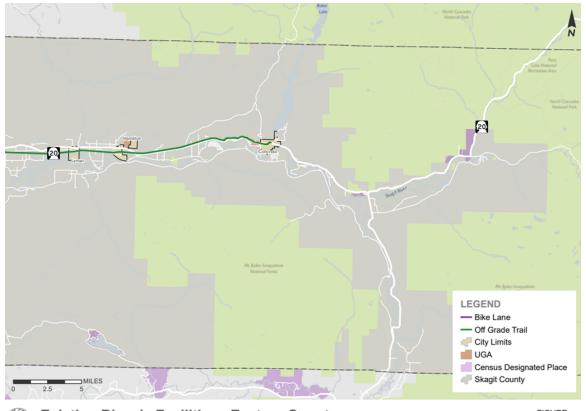
#### Preface

- 1 Contents
- 2 Land Use
- 3 Rural
- 4 Natural Resource Lands
- 5 Environment
- 6 Shoreline
- 7 Housing
- 8 Transportation
- 9 Utilities
- 10 Capital Facilities
- 11 Economic

  Development
- 12 Climate and Resiliency
- 13 Implementation

Appendices

191



Existing Bicycle Facilities - Eastern County

Skagit County Comprehensive Plan

DRAFT

FIGURE

XX





8: Transportation

♥ Facilities and Services
Needs ♥

#### Preface

- 1 Contents
- 2 Land Use
- 3 Rural
- 4 Natural Resource Lands
- 5 Environment
- 6 Shoreline
- 7 Housing
- 8 Transportation
- 9 Utilities
- 10 Capital Facilities
- 11 Economic

  Development
- 12 Climate and Resiliency
- 13 Implementation

**Appendices** 

192

### U.S. Bike Route 10 through San Juan County via WSDOT Ferry and Skagit County, Washington via State Route 20

\*Note: USBR 10 generally follows SR 20, but many portions of this bike route do not provide dedicated bicycle facilities.

### Multimodal Level of Service Standards

The GMA requires that the Transportation Element of the Comprehensive Plan contain regionally coordinated Multimodal Level of Service (MMLOS) Standards for all arterial streets, transit routes, and active transportation networks to serve as a gauge to judge performance of the system. MMLOS is both a quantitative and a qualitative measure used to assess various aspects of transportation system performance and completeness.

### Vehicle LOS

### **County Roads**

Vehicular LOS is commonly used in transportation planning and engineering to evaluate how well a road or transportation facility is operating in terms of traffic flow, design capacity, and congestion. Vehicular LOS is typically measured during peak traffic demand (evening rush hour) periods and assessed on a scale from "A" to "F", with "A" representing free-flow traffic conditions and "F" indicating heavy traffic congestion.

Table 4. Volume to Capacity (v/c) Ratio for Vehicular LOS Designations			
Vehicular LOS Designation	V/C Range		
А	0-0.59		
В	0.60-0.69		
С	0.70-0.79		
D	0.80-0.89		
E	0.90-0.99		
F	>1.00		

The vehicular LOS standard for Skagit County roads is C, however, LOS D is acceptable for all road segments that:



8: Transportatior

♥ Facilities and Services
Needs ♥

#### Preface

- 1 Contents
- 2 Land Use
- 3 Rural
- 4 Natural Resource Lands
- 5 Environment
- 6 Shoreline
- 7 Housing
- 8 Transportation
- 9 Utilities
- 10 Capital Facilities
- 11 Economic

  Development
- 12 Climate and Resiliency
- 13 Implementation

Appendices

- Have Annualized Average Daily Traffic (AADT) greater than 7,000 vehicles; and
- Are NOT federally functionally classified as a Local Access Road; and
- Are designated as a County Freight and Goods Transportation Systems Route (FGTS).

As depicted in Figure XX below, roadway capacity is not expected to be a major issue for the County roadway system as growth occurs. **Error! Reference source not found.**However, this LOS does not take into account the effects of intersection operations at peak demand periods or railroad crossing impacts when freight and passenger trains block at-grade street crossings. It is anticipated that existing traffic congestion at intersections near I-5 will worsen with additional traffic volumes and with increased railroad crossing delays (See *SCOG Rail Crossing Study*, 2016).

5. These Cook Road segments are within WSDOT right-of-way.

See the Transportation Element Technical Appendix for an analysis of the Skagit Transit, Guemes Island, and WSDOT ferry capacity and system needs, as well as other air and marine travel facilities and services.



- 8: Transportation
- ♦ Facilities and Services
  Needs

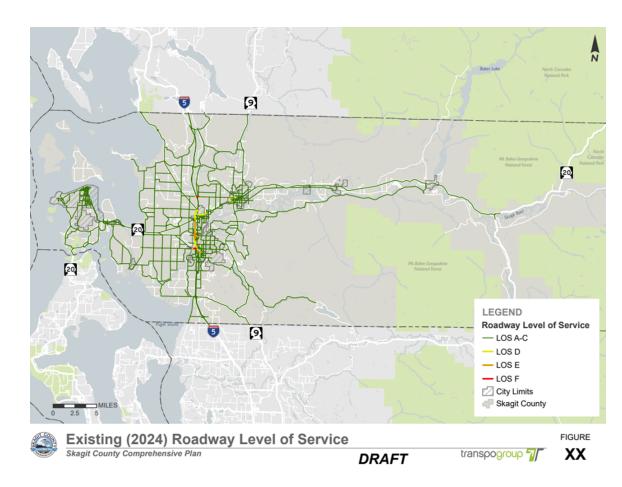
#### Preface

- 1 Contents
- 2 Land Use
- 3 Rural
- 4 Natural Resource Lands
- 5 Environment
- 6 Shoreline
- 7 Housing
- 8 Transportation
- 9 Utilities
- 10 Capital Facilities
- 11 Economic

  Development
- 12 Climate and Resiliency
- 13 Implementation

Appendices

194



### Existing Roadway and Intersection LOS

As stated in the findings of the Skagit County 2023 Annual Concurrency Report and as shown in Figure XX above, all County Roads are currently meeting adopted vehicle LOS C or D. The two County-operated traffic signals are also concurrent, with funded improvements being constructed at the Cook Road signal in 2025-2026. As expected, current traffic volumes generally increase on County roads approaching cities, UGAs, state highways, and the interstate. Figure XX shows that in 2023, vehicle traffic congestion and LOS issues are limited to the streets, state highways, and I-5 within the cities of Burlington, Mount Vernon, and Sedro-Woolley.

When the Priority Array evaluation identifies road segments, intersections, and other facilities that are performing below their assigned LOS, it must prepare improvement plans and funding strategies for addressing these needs. The Six-Year Transportation Improvement Program (TIP) is a financially feasible project listing that must be updated every year to look out to the next six years. It includes



8: Transportation

♦ Facilities and Services
Needs

#### Preface

- 1 Contents
- 2 Land Use
- 3 Rural
- 4 Natural Resource Lands
- 5 Environment
- 6 Shoreline
- 7 Housing
- 8 Transportation
- 9 Utilities
- 10 Capital Facilities
- 11 Economic

  Development
- 12 Climate and Resiliency
- 13 Implementation

**Appendices** 

195

cost estimates and funding for each project. The TIPs for all county jurisdictions are compiled into the regional TIP and coordinated with WSDOT.

For roadway facilities that may be threatened by projected growth beyond the six-year TIP horizon, the County and other jurisdictions can update their plans to identify solutions that may include system improvements, different funding strategies, or changes to land use densities and intensities that are the basis for the demand forecasts. GMA also allows agencies to amend LOS standards to allow more traffic congestion during peak travel periods, which may be the most financially feasible alternative for Skagit County at the edges of cities and in UGAs.

### Active Transportation Network and LOS Standard

The 2024 Transportation Element supplements the 2004 NMTP, the 2021 Walking Trail Guide, and the 2024 Bike Map to meet current policy direction from the GMA, Skagit County Comprehensive Plan, SCOG, and WSDOT by establishing an active transportation network, performance measures, and MMLOS standards.

For active (aka non-motorized) transportation, performance and prioritization measures focus on safety and comfort while LOS standards focus on network connectivity and completeness rather than design capacity or user counts. People walking, biking, and rolling in wheelchairs and mobility devices and are the most vulnerable users of the transportation system because they:

- Do not have a vehicle structure to protect them
- Are smaller and lighter than larger and heavier vehicles
- Travel at slower speeds (10-15 mph) than vehicles
- Are exposed to vehicle passing and turning conflicts
- Are at higher risk of injury in collisions with vehicles

A person's choice to walk, bike, roll, or ride transit is primarily influenced by the availability of well-connected sidewalks, bikeways, ADA ramps, crosswalks, streetlights, and user perception of safety and risk of conflict. Skagit County Public Works receives assistance in active transportation planning from the SCOG Non-Motorized Advisory Committee (NMAC), which advocates for sidewalks, bikeways, and trail facilities, consistent with the 2004 NMTP and has helped SCOG to update the 2024 Skagit County Bike Map and the 2021 Skagit County Walking Trail Guide. It is important to clarify that a bicycle "route" may not include designated bicycle "facilities."



8: Transportatior

#### Preface

- 1 Contents
- 2 Land Use
- 3 Rural
- 4 Natural Resource Lands
- 5 Environment
- 6 Shoreline
- 7 Housing
- 8 Transportation
- 9 Utilities
- 10 Capital Facilities
- 11 Economic

  Development
- 12 Climate and Resiliency
- 13 Implementation

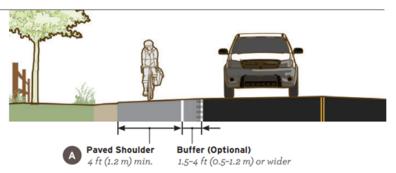
**Appendices** 

This Transportation Element establishes a long-term countywide **Active Transportation Network** of existing and planned designated walking and bicycle facilities. The portion of this network that can realistically be constructed over the 20-year planning period will depend on the amount of funding available for improvements to County roads, as well as WSDOT funding for improvements to State Routes.

Establishing an Active Transportation Network can be very challenging for an unincorporated rural geography. The land use context and reality of living in a rural environment demands a different societal expectation for what type of walking and bicycle facilities can be provided. The first step is to take an inventory of regional walking, biking, and multiuse facilities that currently exist. The next step is to examine the physical space and constraints of the existing countywide roadway system to determine if there are opportunities to enhance what already exists, such as roadway shoulders. Some roads currently have paved shoulders, which may not be ideal for comfort and safety, but can serve as places to walk and bike outside of the vehicle travel lane. In a rural environment, a 4-foot paved shoulder is considered the minimum standard for a designated bicycle facility (Source: FHWA Small Town and Rural Design Guide, 2017).

### Paved Shoulder

Shoulders can improve bicyclist comfort and safety when traveling in higher speed and/or volume situations but only when adequate width is provided. If used, locate rumble strips on the edge line or within a buffer area that will not reduce usable space for bicyclists.



There are currently several County roads that have shoulders equal or greater than 4-feet in width, as depicted on the 2024 Skagit County Bike Map and shown in Figure XX, below.



# Comprehensive Plan 2025-2045

8: Transportation

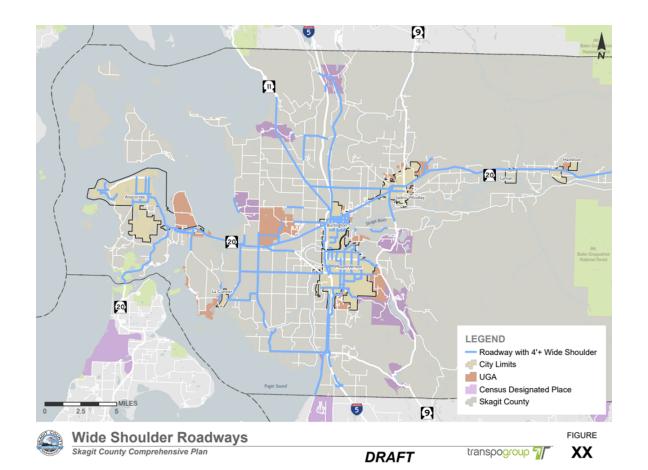
♥ Facilities and Services
Needs

#### Preface

- 1 Contents
- 2 Land Use
- 3 Rural
- 4 Natural Resource Lands
- 5 Environment
- 6 Shoreline
- 7 Housing
- 8 Transportation
- 9 Utilities
- 10 Capital Facilities
- 11 Economic

  Development
- 12 Climate and Resiliency
- 13 Implementation

Appendices





### Comprehensive Plan 2025-2045

Specification Facilities and Services Needs∜

#### Preface

- 1 Contents
- 2 Land Use
- 3 Rural
- 4 Natural Resource Lands
- 5 Environment
- 6 Shoreline
- 7 Housing
- 8 Transportation
- 9 Utilities
- 10 Capital Facilities
- 11 Economic Development
- 12 Climate and Resiliency
- 13 Implementation

**Appendices** 

LEGEND Roadway with 4'+ Wide Shoulder City Limits UGA Census Designated Place Skagit County **FIGURE** Wide Shoulder Roadways Skagit County Comprehensive Plan transpogroup 7/ XX

As mentioned above, traffic volume, speed, and physical separation are the roadway variables that determine whether a person walking, biking, or rolling feels safe and comfortable. These variables, applied to the Active Transportation Network, establish a measure of Level of Traffic Stress (LTS). As the volume, speed, and proximity to traffic decreases, so does the level of stress that a person bicycling feels while riding along a roadway. A physically separated facility for walking, biking, and rolling has the lowest stress of all.

DRAFT

LTS is not part of the MMLOS standard for walking and biking facilities but is intended for use as a measure of user experience to help with the prioritization of active transportation investments on the countywide multimodal surface transportation system during the annual six-year TIP process.

The Active Transportation Network map in Figure XX establishes a countywide network of XX miles of walkways and bikeways, some with dedicated facilities, and some without. Each network



- 8: Transportation

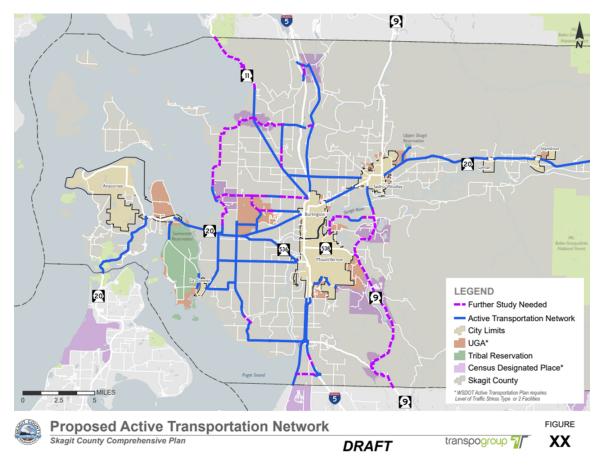
#### Preface

- 1 Contents
- 2 Land Use
- 3 Rural
- 4 Natural Resource Lands
- 5 Environment
- 6 Shoreline
- 7 Housing
- 8 Transportation
- 9 Utilities
- 10 Capital Facilities
- 11 Economic

  Development
- 12 Climate and Resiliency
- 13 Implementation

Appendices

segment can be measured as complete, partially complete, or incomplete according to County or WSDOT roadway standards for walking and biking facilities. The Active Transportation Network map will be updated each year in the Annual Concurrency Report to provide a baseline measure for Skagit County to consider funding opportunities to upgrade or complete missing network segments in the six-year TIP.





- 8: Transportation

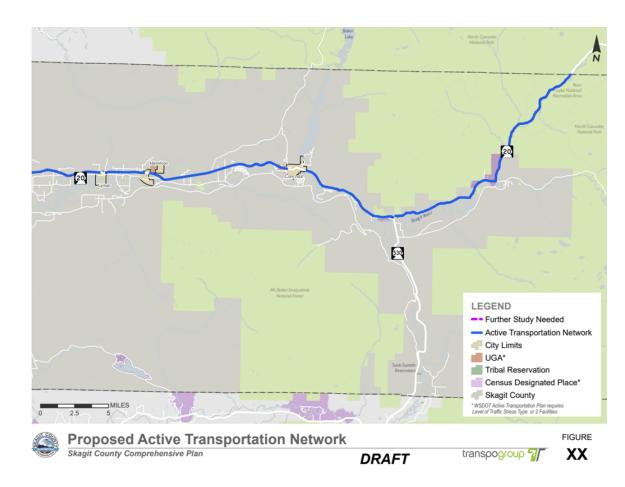
#### Preface

- 1 Contents
- 2 Land Use
- 3 Rural
- 4 Natural Resource Lands
- 5 Environment
- 6 Shoreline
- 7 Housing
- 8 Transportation
- 9 Utilities
- 10 Capital Facilities
- 11 Economic

  Development
- 12 Climate and Resiliency
- 13 Implementation

Appendices

200



Funding and constructing pedestrian, bicycle, and multiuse trail facilities in low-density rural areas can be expensive, challenging, and may require partnerships with cities and WSDOT. Given the large geographic area of Skagit County, the mileage extent of the network, and the significant cost of construction, it may not be reasonable to expect this network to be completed by 2045, which is the twenty-year timeframe of this plan.

Establishing the countywide active transportation network, the LOS standard for network completeness, and the LTS performance measures along State highways is a critical step to ensure future completion of the network. When WSDOT conducts any work that costs \$500,000 or more on these highways, the active transportation facilities identified by local agencies must be incorporated into the WSDOT work, consistent with RCW 47.04.035 Street access – Principles of Complete Streets – Requirements. In addition, the WSDOT Active Transportation Plan – 2020 and Beyond calls for LTS 1 or 2 active transportation facilities on State highways, where feasible, to ensure that locally identified needs for connectivity and completeness are accommodated.



8: Transportation

♦ Facilities and Services
Needs

#### Preface

- 1 Contents
- 2 Land Use
- 3 Rural
- 4 Natural Resource Lands
- 5 Environment
- 6 Shoreline
- 7 Housing
- 8 Transportation
- 9 Utilities
- 10 Capital Facilities
- 11 Economic

  Development
- 12 Climate and Resiliency
- 13 Implementation

Appendices

• Active Transportation LOS Standard = Network completeness, prioritized with LTS performance measures for safety, and comfort for vulnerable road users.

The LOS standards below emphasize system completion of sidewalks, pathways, or multiuse trails on arterial and collector roadways. The LOS designations are shown in green, orange, and red.

A **green** LOS indicates that an ATN link meets adopted MMLOS standards and has facilities on both sides of the street or a two-way multiuse pathway on one side of the street.

An **orange** LOS indicates that an ATN link partially meets MMLOS standards with facilities on only one side of the roadway, when both sides would be preferred.

A **red** LOS indicates that no designated facilities are provided for active transportation users and is considered unacceptable.

LOS	Standard
	Meets adopted MMLOS standards and has facilities on both sides of the street or a two-way multiuse pathway on one side of the street.
Partially meets MMLOS standards with facilities on only one side roadway, when both sides would be preferred.	
	No designated facilities are provided for active transportation users and is considered unacceptable.



# Comprehensive Plan 2025-2045

- 8: Transportation
- ♥ Facilities and ServicesNeeds

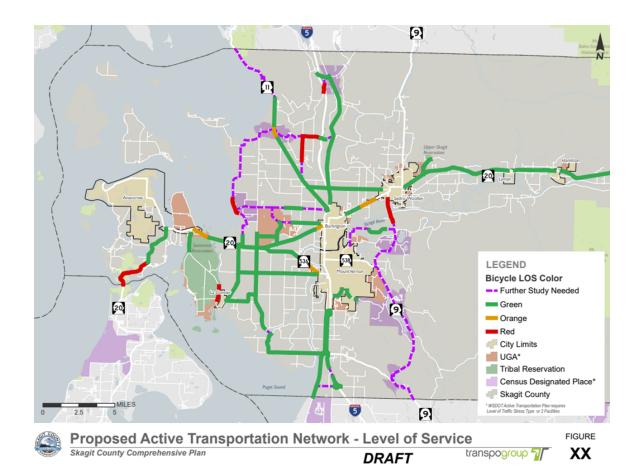
#### Preface

- 1 Contents
- 2 Land Use
- 3 Rural
- 4 Natural Resource Lands
- 5 Environment
- 6 Shoreline
- 7 Housing
- 8 Transportation
- 9 Utilities
- 10 Capital Facilities
- 11 Economic

  Development
- 12 Climate and Resiliency
- 13 Implementation

Appendices

202





8: Transportation

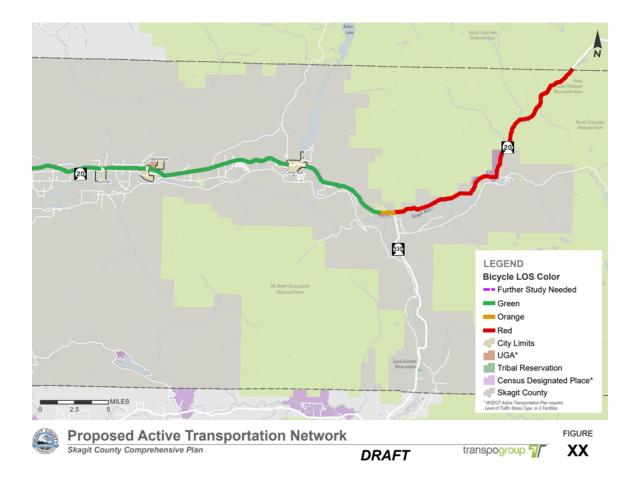
♦ Facilities and Services
Needs

#### Preface

- 1 Contents
- 2 Land Use
- 3 Rural
- 4 Natural Resource Lands
- 5 Environment
- 6 Shoreline
- 7 Housing
- 8 Transportation
- 9 Utilities
- 10 Capital Facilities
- 11 Economic

  Development
- 12 Climate and Resiliency
- 13 Implementation

Appendices



ATN links colored Orange and Red indicate the need for full or partial active transportation facility improvements. The maps and tables below identify active transportation improvements that Skagit County and WSDOT will need to fund and construct to complete the countywide ATN.



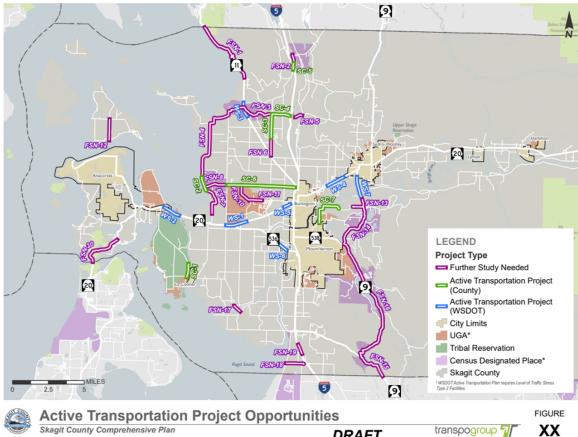
### Comprehensive Plan 2025-2045

♥ Facilities and Services Needs∜

#### Preface

- 1 Contents
- 2 Land Use
- 3 Rural
- 4 Natural Resource Lands
- 5 Environment
- 6 Shoreline
- 7 Housing
- 8 Transportation
- 9 Utilities
- 10 Capital Facilities
- 11 Economic Development
- 12 Climate and Resiliency
- 13 Implementation

Appendices



Skagit County Comprehensive Plan

DRAFT



### Comprehensive Plan

2025-2045

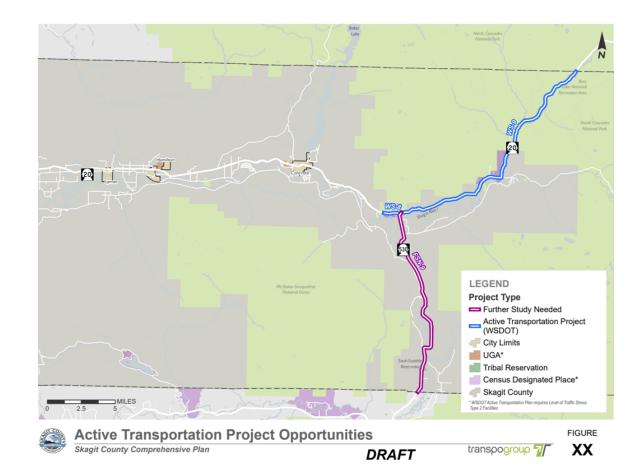
- 8: Transportatior

#### Preface

- 1 Contents
- 2 Land Use
- 3 Rural
- 4 Natural Resource Lands
- 5 Environment
- 6 Shoreline
- 7 Housing
- 8 Transportation
- 9 Utilities
- 10 Capital Facilities
- 11 Economic

  Development
- 12 Climate and Resiliency
- 13 Implementation

Appendices



### **Skagit County Active Transportation Network Links**

There are several County roads that currently have shoulders that are unpaved or are unusable and not ADA-compliant. The County can pave these shoulders with a less expensive chip seal pavement or a more expensive asphalt pavement.



8: Transportation

#### Preface

- 1 Contents
- 2 Land Use
- 3 Rural
- 4 Natural Resource Lands
- 5 Environment
- 6 Shoreline
- 7 Housing
- 8 Transportation
- 9 Utilities
- 10 Capital Facilities
- 11 Economic

  Development
- 12 Climate and Resiliency
- 13 Implementation

**Appendices** 

ATN							
Project				Bicycle	Planned	Bike Cost	
Map ID	County Road Name	ExtentTo	ExtentFrom	LOS Color	Bicycle Facility	Estimate <sup>1</sup>	Linear Feet
SC-1	Reservation Road	SneeOosh Rd	1 Mile North	Red	Chip Seal	\$325,543	5,087
SC-2	Bay View - Edison Road	2nd St	1 Mile North	Red	Chip Seal	\$194,286	5,551
SC-3	Ershig Road	Llama Ln	Bow Hill Rd	Red	Chip Seal	\$308,297	8,808
SC-4	Bow Hill Road	Interstate 5	Eshing Rd	Red	Chip Seal	\$231,865	6,625
SC-5	Colony Road	Overpass Rd	Btwn I-5 & Fox Hollow Rd	Red	Chip Seal	\$89,064	2,545
SC-6	Josh Wilson Rd	Burlington	Farm to Market Road	Orange	Chip Seal	\$874,306	24,980
SC-7	Francis Rd	Francis Ln	Mt Vernon	Orange	Chip Seal	\$487,760	13,936
						\$2,511,120	67,532

### **WSDOT Active Transportation Network Links**

When WSDOT conducts any work that costs \$500,000 or more on State highways abutting cities, UGAs, or census designated places, the active transportation facilities identified by local agencies must be incorporated into the WSDOT work, consistent with RCW 47.04.035 Street access – Principles of Complete Streets – Requirements. In addition, the WSDOT Active Transportation Plan – 2020 and Beyond calls for Level of Traffic Stress (LTS) Type 1 or Type 2 active transportation facilities on State highways, where feasible, to ensure that locally identified needs for connectivity and completeness are accommodated. LTS Type 1 and 2 facilities require separation from moving vehicle traffic either with a substantial physical barrier or by literally separating the facility from the roadway, such as a paved multiuse pathway. Adequate WSDOT public right-of-way must be available for either treatment and any environmental impacts, such as crossings of streams, wetlands, or buffers must be mitigated.

There are several State Routes that are critical links in the Skagit County Active Transportation Network that have paved or unpaved shoulders, which could be improved for active transportation safety and connectivity, as listed below. While these network links are not County facilities, the County could choose to partner with WSDOT to fund and construct active transportation improvements.



8: Transportatior

#### Preface

- 1 Contents
- 2 Land Use
- 3 Rural
- 4 Natural Resource Lands
- 5 Environment
- 6 Shoreline
- 7 Housing
- 8 Transportation
- 9 Utilities
- 10 Capital Facilities
- 11 Economic

  Development
- 12 Climate and Resiliency
- 13 Implementation

Appendices

207

ATN							
Project				Bicycle	Planned	Bike Cost	
Map ID	State Route Name	ExtentTo	ExtentFrom	LOS Color	Bicycle Facility	Estimate <sup>1</sup>	Linear Fee
WS-1	State Route 20	Farm to Market Road	Higgins Airport Way	Orange	Buffer Lanes	\$2,017,874	7,673
WS-2	State Route 20	Anacortes UGA	Anacortes UGA	Orange	Buffer Lanes	\$1,650,336	6,275
WS-3	SR 11 Chuckanut Drive	N Extent Bow Edison	S Extent Bow Edison	Orange	Buffer Lanes	\$1,436,820	5,463
WS-4	State Route 20	District Line Rd	Sedro Woolley	Orange	Multiuse Path	\$6,504,926	6,679
WS-5	State Route 20	Burlington UGA	Burlington UGA	Orange	Buffer Lanes	\$683,934	2,601
WS-6	State Route 536	Mt Vernon UGA	Mt Vernon UGA	Orange	Buffer Lanes	\$1,614,522	6,139
WS-7	State Route 9	Sedro Woolley City Limits	Clear Lake	Red	Buffer Lanes	\$2,238,382	8,511
WS-8	State Route 20	W Edge of Rockport	SR 530	Orange	Buffer Lanes	\$1,554,919	5,912
WS-9	State Route 20	Rockport	Whatcom/Skagit Boundary	Red	Chip Seal	\$3,475,765	99,308
WS-10	State Route 20	Whatcom County	Okanogan County	Red	Chip Seal	\$2,130,635	60,875
						\$23,308,114	209,435

### **Further Study Needed for Active Transportation Feasibility**

While the County roads and State Routes listed above have active transportation improvements identified, there are also several links in the Skagit County network where it is uncertain whether or what type of improvements could be made and what the construction costs may be. These links are labeled Further Study Needed (FSN) and require the City or WSDOT to conduct feasibility studies.

County Roads and State Routes Where Further Study is Needed to Determine Active Transportation Feasibility and Cost							
ATN Project	Country Double Country	5.4	<b>5.</b> 4 <b>5</b>	Bicycle	Planned	Bike Cost Estimate <sup>1</sup>	Linear Feet
Map ID	County Road/State Route	ExtentTo	ExtentFrom		Bicycle Facility		
FSN-1	Chuckanut Drive	Whatcom County	Blanchard	FSN	FSN	\$100,000	26,980
FSN-2	Colony Rd	Overpass Rd	Lake Samish Rd	FSN	FSN	\$50,000	3,146
FSN-3	Bow Hill Rd	SR 11	Ershing Road	FSN	FSN	\$50,000	12,569
FSN-4	Bow Edison Road	Chuckanut Drive	1 Mile N of Josh Wilson Rd	FSN	FSN	\$50,000	37,619
FSN-5	Bow Hill Rd	Bow Ridge Dr	Old Hwy 99 North	FSN	FSN	\$50,000	2,893
FSN-6	Ershing Rd	SR 11	Llamma Ln	FSN	FSN	\$50,000	6,522
FSN-7	Bay View Edison Road	1 Mile N of SR 20	Bay View	FSN	FSN	\$50,000	11,409
FSN-8	Josh Wilson Road	Bay View Edison Road	Jensen Ln	FSN	FSN	\$50,000	8,310
FSN-9	State Route 530	Snohomish Couunty line	Rockport/State Route 20	FSN	FSN	\$100,000	78,443
FSN-10	Higgins Airport Way	Peterson Rd	Josh Wilson Rd	FSN	FSN	\$50,000	6,793
FSN-11	Peterson Road	Ez Road	Higgins Airport Way	FSN	FSN	\$50,000	4,950
FSN-12	Guemes Ferry Trail	Ferry Terminal	Schoolhouse Road	FSN	FSN	\$50,000	7,784
FSN-13	Francis Rd	State Route 9	Debays Island Rd	FSN	FSN	\$50,000	4,243
FSN-14	State Route 9	Clear Lake	SR 538	FSN	FSN	\$100,000	22,098
FSN-15	State Route 9	W Big Lake Blvd	Snohomish County	FSN	FSN	\$100,000	31,393
FSN-16	State Route 9	SR 538	W Big Lake Blvd	FSN	FSN	\$100,000	31,881
FSN-17	Best Rd	Fir Island Rd	Summers Dr	FSN	FSN	\$50,000	3,188
FSN-18	Milltown Rd	Pioneer Way	Bonnieview Rd	FSN	FSN	\$50,000	6,760
FSN-19	Cedardale Rd	1/2-mile N of Conway Hill Ln	1/4-mile S of Conway Hill Ln	FSN	FSN	\$50,000	3,749
FSN-20	State Route 20	Shrimp Shack	Deception Pass	FSN	Chip Seal	\$541,884	15,482
						\$1,741,884	326,211
1) 2024 Planning-level cost estimates based on unit costs from City of Bellingham Pedestrian and Bicycle Master Plans.							



8: Transportatior

#### Preface

- 1 Contents
- 2 Land Use
- 3 Rural
- 4 Natural Resource Lands
- 5 Environment
- 6 Shoreline
- 7 Housing
- 8 Transportation
- 9 Utilities
- 10 Capital Facilities
- 11 Economic

  Development
- 12 Climate and Resiliency
- 13 Implementation

**Appendices** 

Skagit County may choose to partner with WSDOT to fund both feasibility studies and construction for these active transportation improvements.

### **Bicycle Route Enhancements**

In addition to completing the missing gaps in the Skagit County Active Transportation Network, the County and WSDOT can enhance several arterial corridors (below) that already have paved shoulders of 4-feet or more by designating them as bike routes and installing bike route signs. Additional measures, such as applying wider (8") edge lines between vehicle and bike lanes may also be considered.



8: Transportation

♦ Facilities and Services
Needs

#### Preface

- 1 Contents
- 2 Land Use
- 3 Rural
- 4 Natural Resource Lands
- 5 Environment
- 6 Shoreline
- 7 Housing
- 8 Transportation
- 9 Utilities
- 10 Capital Facilities
- 11 Economic

  Development
- 12 Climate and Resiliency
- 13 Implementation

Appendices

209

Road Name	ExtentTo	ExtentFrom	Bicycle LOS Color	Planned Bicycle Facility	Bike Cost Estimate <sup>1</sup>	Linear Feet
Lake Samish Road	15	Old Hwy 99 North	Green	Signed Route	\$9,401	4,700
Bay View - Edison Road	SR 20	1 Mile North	Green	Signed Route	\$9,193	4,596
McLean Rd	Mount Vernon City Limits	Laconner Whitney Rd	Green	Signed Route	\$57,625	28,813
Little Mountain Road	E Blackburn Rd	Burlington City Limits	Green	Signed Route	\$5,080	2,540
Best Road	Chilberg Rd	Summers Dr	Green	Signed Route	\$26,297	13,148
State Route 536	SR 20	Mt Vernon UGA	Green	Signed Route	\$34,244	17,122
Ovenell Road	FM Rd	Higgins Airport Way	Green	Signed Route	\$14,803	7,401
Higgins Airport Way	SR 20	Peterson Rd	Green	Signed Route	\$17,027	8,514
SR 11 Chuckanut Drive	Ershing Rd	15	Green	Signed Route	\$32,728	16,364
Pioneer Highway	Skagit/Snohomish County	15	Green	Signed Route	\$35,950	17,975
Bow Hill Road	Bow Ridge Dr	15	Green	Signed Route	\$3,921	1,960
Best Road	SR 20	McLean Rd	Green	Signed Route	\$18,497	9,249
Best Road	McLean Rd	Chillberg Rd	Green	Signed Route	\$15,912	7,956
La Conner - Whitney Road	Morris St	SR 20	Green	Signed Route	\$42,931	21,466
Fir Island Road	Best Rd	Skagit River	Green	Signed Route	\$50,023	25,011
Fir Island Road	Skagit River	Pioneer Hwy	Green	Signed Route	\$4,495	2,248
Josh Wilson Road	Avon Allen Rd	Jensen Ln	Green	Signed Route	\$10,963	5,482
Milltown Road	Cedardale Rd	Silvernail Rd	Green	Signed Route	\$4,997	2,499
Old Highway 99 North Road	Bow Hill Rd	Cook Rd	Green	Signed Route	\$37,714	18,857
Old Highway 99 North Road	Prarie Rd	Alger Cain Lake Road	Green	Signed Route	\$48,594	24,297
Peterson Road	Burlington City Limits	Ez Rd	Green	Signed Route	\$19,192	9,596
Farm To Market Road	SR 20	Just North of Ovenell Rd	Green	Signed Route	\$10,243	5,122
Helmick Road	Community Plaza Way	SR 20	Green	Signed Route	\$13,313	6,657
Chilberg Road	La Conner	Best Rd	Green	Signed Route	\$25,890	12,945
Cedardale Rd	south of SR 534	E Hickox Rd	Green	Signed Route	\$43,372	21,686
Cedardale Rd	Starbird Rd	North 1 Mile	Green	Signed Route	\$9,856	4,928
Conway Frontage Road	Fir Island Rd	E Hickox Rd	Green	Signed Route	\$31,838	15,919
Old Hwy 99	Cook Rd	Gear Rd	Green	Signed Route	\$10,699	5,349
Francis Road	Francis Ln	500' E of Debays Island Rd	Green	Signed Route	\$13,321	6,660
Reservation Road	Snee Oosh Road	Stevenson Rd	Green	Signed Route	\$12,408	6,204
SR 11 Chuckanut Drive	Bow Edison	Ershing Rd	Green	Signed Route	\$33,919	16.960
South Laventure Road	Blodgett Rd	E Blackburn Rd	Green	Signed Route	\$7,102	3,551
State Route 20	Burlington UGA	Higgins Airport Way	Green	Signed Route	\$13,094	6,547
State Route 20	Burlington	District Line Rd	Green	Signed Route	\$9,556	4,778
State Route 20	Sedro Woolley	Lyman	Green	Signed Route	\$80,197	40,098
State Route 20	Best Rd	Anacortes UGA	Green	Signed Route	\$35,519	17,759
State Route 20	Lyman	Hamilton	Green	Signed Route	\$29,165	14,582
State Route 20	Hamilton	Concrete	Green	Signed Route	\$110,809	55,404
State Route 20	Concrete	W Edge Rockport	Green	Signed Route	\$81,198	34,687
Cook Road	SR 11	Burlington City Limits	Green	Signed Route	\$53,491	26,746
SR 20	Anacortes City limit	Shrimp Shack	Green	Signed Route	\$31,838	15,919
SR 11 Chuckanut Drive	Bow Edison	Blanchard	Green	Signed Route	\$19,134	9,567
		+		- u	\$1,175,547	581,861

### Transit LOS Standard

GMA also requires Skagit County to adopt a LOS standard for transit, which is not planned, funded, or controlled by County staff or decision-makers. The County does control the public right-of-way where transit buses operate and provide service to County residents, however. The



- 8: Transportation

#### Preface

- 1 Contents
- 2 Land Use
- 3 Rural
- 4 Natural Resource Lands
- 5 Environment
- 6 Shoreline
- 7 Housing
- 8 Transportation
- 9 Utilities
- 10 Capital Facilities
- 11 Economic

  Development
- 12 Climate and Resiliency
- 13 Implementation

Appendices

210

Skagit County transit LOS standard is a blend of the ADA Transition Plan, the active transportation network, and the Skagit Transit service network to measure the completeness of ADA accessibility and sidewalk connectivity to bus stops.

Skagit Transit route bus stops served by complete ADA-compliant sidewalks or walking paths, curb ramps, and safe street crossings to destinations or other ADA ramps and sidewalks are measured each year to determine if they are complete, partially complete, or incomplete. ADA accessibility and connectivity become increasingly important in County UGA areas where higher densities and more frequent transit service exist.

• Transit LOS Standard = Transit Network accessibility and sidewalk connectivity to Skagit Transit bus stops.

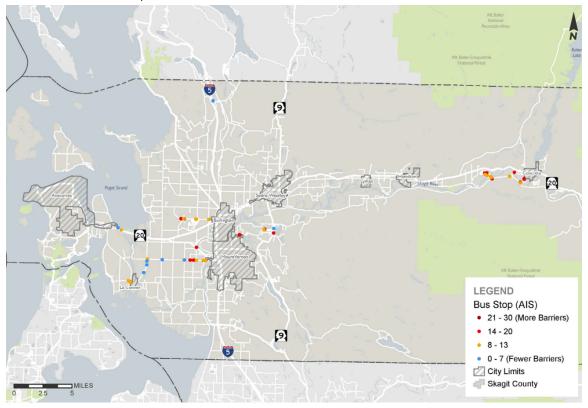


Figure XX. Skagit Transit Bus Stop ADA Upgrades Needed (2024 Skagit County ADA Transition Plan)

Insert Transit LOS Route Map with ADA overlap here



- 8: Transportation
- ♥ Facilities and Services
  Needs
  ♥

#### Preface

- 1 Contents
- 2 Land Use
- 3 Rural
- 4 Natural Resource Lands
- 5 Environment
- 6 Shoreline
- 7 Housing
- 8 Transportation
- 9 Utilities
- 10 Capital Facilities
- 11 Economic

  Development
- 12 Climate and Resiliency
- 13 Implementation

**Appendices** 

211

### Marine Ferry Performance Measures

Discussion of service levels for both the Skagit County-funded Guemes Island Ferry, as well as WSDOT-funded San Juan Island ferries is included in the Marine Transportation section below, but formal LOS standards are not adopted for the County ferry system.

### Multimodal Transportation Concurrency

The GMA requires local jurisdictions to "adopt and enforce ordinances which prohibit development approval if the development causes the MMLOS for a transportation facility to decline below the standard adopted in the transportation element of the comprehensive plan, unless multimodal transportation improvements or strategies to accommodate the impacts of development are made concurrent with the development."

### Annual Concurrency Report

Skagit County conducts an annual concurrency assessment to determine the status of MMLOS standard compliance. The concurrency assessment requires that, for vehicular LOS, "the Skagit County Public Works Department, under the direction of the County Engineer, shall evaluate the High Traffic County Road Segments and High Traffic County Road Intersections using a Highway Capacity Manual type method (as selected by the County Engineer) to determine whether these road segments and intersections comply with the vehicular level of service standards adopted in the Comprehensive Plan."

The vehicular LOS standard for Skagit County roads is **LOS C**, however, **LOS D** is acceptable for all County road segments that:

- Have Annualized Average Daily Traffic (AADT) greater than 7,000 vehicles; and
- Are NOT federally functionally classified as a Local Access Road; and
- Are designated as a County Freight and Goods Transportation Systems Route (FGTS).

The vehicular LOS standard for Skagit County signalized intersections is LOS D.

The Skagit County Public Works Traffic Engineering Unit has selected a vehicular LOS study traffic volume unit threshold of 7,000 AADT. This threshold is an indicator that a road segment may be approaching the LOS C/D threshold and should be studied further. The transportation concurrency focus on vehicular LOS standards is only for the County road system.



8: Transportation

#### Preface

- 1 Contents
- 2 Land Use
- 3 Rural
- 4 Natural Resource Lands
- 5 Environment
- 6 Shoreline
- 7 Housing
- 8 Transportation
- 9 Utilities
- 10 Capital Facilities
- 11 Economic

  Development
- 12 Climate and Resiliency
- 13 Implementation

**Appendices** 

212

The MMLOS standards for active transportation and transit are classified as **Category C standards** evaluated in the annual concurrency report to document progress on completion of the countywide active transportation network and are used for transportation planning, investment, and partnership purposes, but not for concurrency evaluation in development review. County staff and elected officials use the Annual Concurrency Report to help make informed investment decisions in the annual six-year transportation improvement program (TIP) process.

### PLANNING FOR THE FUTURE (2045)

### Travel Demand Model

Travel demand models are tools that provide valuable information to help transportation professionals study possible scenarios for the future. These scenarios include land use alternatives, street network alternatives, or both. Skagit County uses the SCOG regional travel demand model that includes future expected increases in population, housing, and employment to forecast future vehicle travel on the County roadway system. In 2024, based on input from SCOG and its member agencies, the regional travel demand model was updated to a 2023 base year and a 2045 forecast year to address updates to land use forecasts, transportation network improvements, and modeling best practices.

### Vehicle Travel Demand Forecasts

The land use assumptions, vehicle LOS policies, and transportation facility inventories and planned improvements are used by the Skagit Council of Governments to model future County-wide mobility conditions. The regional travel demand model is a computer program that is calibrated to existing baseline conditions using vehicle traffic counts, and other information provided by the inventories. Each Transportation Analysis Zone is assigned trip generation forecasts for future years based on the land use assumptions, travel behaviors, and assumptions regarding transportation system improvements for vehicles and funding levels that are anticipated. The Regional Transportation Planning Organization (RTPO) and Metropolitan Planning Organization (MPO) plans are based on this approach and have been prepared using a moderate growth scenario. The elected officials comprising the board of directors chose a preferred growth alternative that produced a "financially constrained" plan for adoption. This is consistent with the adopted countywide population forecast and with the level of local and state



8: Transportation

#### Preface

- 1 Contents
- 2 Land Use
- 3 Rural
- 4 Natural Resource Lands
- 5 Environment
- 6 Shoreline
- 7 Housing
- 8 Transportation
- 9 Utilities
- 10 Capital Facilities
- 11 Economic

  Development
- 12 Climate and Resiliency
- 13 Implementation

**Appendices** 

and federal transportation funding that is considered probable. For Skagit County, the regional plan includes the projects for implementation over the next 20 years listed below. It should be noted that this project list is dynamic – that is, it will change as conditions change, growth occurs, and the levels of funding change.

### Travel Forecasts

The land use forecasts for Skagit County and local cities were used in the SCOG travel demand model to develop travel forecasts for vehicle trips. As would be expected based on the land use allocations, the greatest growth in vehicle trips was in the urban centers and along Interstate 5 and other state highways that connect these urban centers to other urban centers in the region. Most County roadways did not see the same amount of growth as exhibited in urban centers. Looking at the higher volume County roadways, the annual growth rate of vehicle trips ranged from 0.3 to 1.2 percent per year. The future (2045) forecast for PM peak hour vehicle trips on County roadways is shown below.



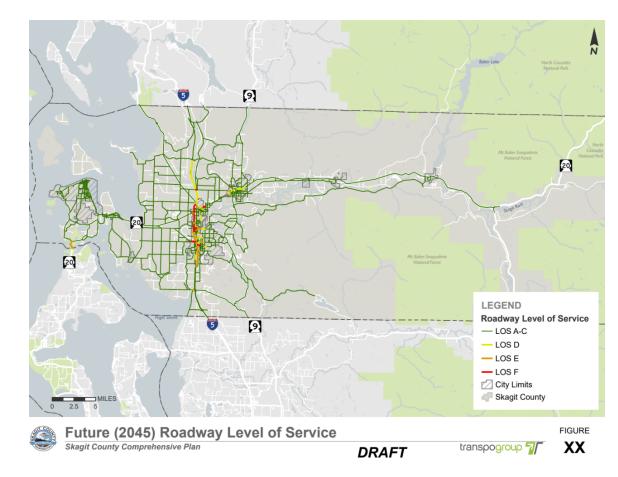
- 8: Transportation
- ♦ Facilities and Services
  Needs

#### Preface

- 1 Contents
- 2 Land Use
- 3 Rural
- 4 Natural Resource Lands
- 5 Environment
- 6 Shoreline
- 7 Housing
- 8 Transportation
- 9 Utilities
- 10 Capital Facilities
- 11 Economic

  Development
- 12 Climate and Resiliency
- 13 Implementation

Appendices



### Forecasts for Other Modes

The SCOG travel demand model is primarily used for forecasting vehicle transportation modes, which is the dominant travel mode in Skagit County. Forecasts and long-range planning for other transportation modes has been developed in separate planning processes and documents, and those findings are summarized in the Technical Appendix.



8: Transportation

♥ Finance ♥

#### Preface

- 1 Contents
- 2 Land Use
- 3 Rural
- 4 Natural Resource Lands
- 5 Environment
- 6 Shoreline
- 7 Housing
- 8 Transportation
- 9 Utilities
- 10 Capital Facilities
- 11 Economic

  Development
- 12 Climate and Resiliency
- 13 Implementation

**Appendices** 

215

### Multimodal Transportation System Needs

#### **Current Needs**

The County determines current needs in several categories: resurfacing, restoration, rehabilitation, and reconstruction. This is a graduated scale of need ranging from "routine" maintenance to major capital improvement work that is necessary to support significant changes in roadway capacity, active transportation facilities, or multimodal safety. Roadway segments that exceed 7,000 ADT measured on an annual basis may exceed the adopted LOS and therefore require improvements beyond normal maintenance and repair. This may include intersection improvements, road widening, traffic controls, active transportation improvements, and other actions. Some of these projects fall into the six-year TIP and others are expected to be needed beyond the six-year horizon. The County generally looks ahead 20 years, but programs improvements as needed in the six-year TIP.

#### **Future Needs**

The needs for future improvements show up in the County's analysis in the Technical Appendix. Projects of regional significance, including WSDOT state highway projects are coordinated for possible joint implementation and funding.

### **Finance**

The Growth Management Act (GMA) requires the Transportation Element of the Comprehensive Plan to include a multi-year financing plan based on the identified improvement needs in the transportation systems plan. The 20-year financing plan is to be the basis for developing the required six-year Transportation Improvement Program (TIP). If probable funding is less than the identified needs, then the transportation financing program will have to balance several goals, including financial solvency, maintenance, and operations of the existing system, and supporting an appropriate transportation level of service.

To understand this balance, Skagit County has evaluated its future revenues against its 20-year transportation project list. This comparison is contained in the Transportation Technical Appendix demonstrates the County's ability to implement its Transportation Element.

As with most local agencies, existing transportation revenues will not allow Skagit County to fund all of its proposed capital improvements on top of ongoing operations and maintenance. The



8: Transportation

♥ Finance ♥

#### Preface

- 1 Contents
- 2 Land Use
- 3 Rural
- 4 Natural Resource Lands
- 5 Environment
- 6 Shoreline
- 7 Housing
- 8 Transportation
- 9 Utilities
- 10 Capital Facilities
- 11 Economic

  Development
- 12 Climate and Resiliency
- 13 Implementation

Appendices

Transportation Element identifies ways to balance the transportation budget, including through prioritization of capital improvement projects and new policies that could generate additional revenue. Any funding strategy must balance the County's transportation goals against its system of sustainable revenue sources. This is even more pressing given the limited policy mechanisms counties have at their disposal for raising revenue.

## Financial Capacity for Transportation Capital Investments: 2025-2045

To understand Skagit County's ability to meet its future transportation improvement goals, the Technical Appendix evaluates Skagit County's future revenues against its existing 20-year transportation programs and project list (Exhibit \_\_\_ of the Transportation Technical Appendix).

#### Exhibit 5\_\_: Skagit County Future Transportation Revenues, 2025-2045



8: Transportation

♥ Finance ♥

### Preface

- 1 Contents
- 2 Land Use
- 3 Rural
- 4 Natural Resource Lands
- 5 Environment
- 6 Shoreline
- 7 Housing
- 8 Transportation
- 9 Utilities
- 10 Capital Facilities
- 11 Economic

  Development
- 12 Climate and Resiliency
- 13 Implementation

Appendices

Skagit County Projected Revenues, 2025-2044							
Year	Property Taxes <sup>1</sup>	Other Local Receipts <sup>2,3</sup>	Guemes Island Ferry Tolls <sup>4</sup>	State Fuel Taxes <sup>5</sup>	Other State Funds <sup>6</sup>	Federal Revenues <sup>7</sup>	Ttotal Revenues <sup>8</sup>
2025	\$18,937,476	\$3,176,197	\$1,751,052	\$3,125,341	\$4,782,048	\$6,007,640	\$37,781,779
2026	\$19,145,788	\$3,211,135	\$1,803,584	\$3,159,719	\$4,858,901	\$6,097,047	\$38,278,200
2027	\$19,356,392	\$3,246,458	\$1,857,691	\$3,194,476	\$4,937,102	\$6,187,787	\$38,781,933
2028	\$19,569,312	\$3,282,169	\$1,913,422	\$3,229,616	\$5,016,675	\$6,279,881	\$39,293,102
2029	\$19,784,575	\$3,318,273	\$1,970,824	\$3,265,141	\$5,097,648	\$6,373,347	\$39,811,838
2030	\$20,002,205	\$3,354,774	\$2,029,949	\$3,301,058	\$5,180,047	\$6,468,208	\$40,338,271
2031	\$20,222,229	\$3,391,676	\$2,090,848	\$3,337,370	\$5,263,897	\$6,564,484	\$40,872,534
2032	\$20,444,674	\$3,428,985	\$2,153,573	\$3,374,081	\$5,349,227	\$6,662,196	\$41,414,766
2033	\$20,669,565	\$3,466,703	\$2,218,180	\$3,411,196	\$5,436,064	\$6,761,364	\$41,965,106
2034	\$20,896,930	\$3,504,837	\$2,284,726	\$3,448,719	\$5,524,438	\$6,862,012	\$42,523,696
2035	\$21,126,797	\$3,543,390	\$2,353,267	\$3,486,655	\$5,614,376	\$6,964,162	\$43,090,682
2036	\$21,359,191	\$3,582,368	\$2,423,865	\$3,525,008	\$5,705,909	\$7,067,835	\$43,666,212
2037	\$21,594,142	\$3,621,774	\$2,496,581	\$3,563,783	\$5,799,066	\$7,173,054	\$44,250,438
2038	\$21,831,678	\$3,661,613	\$2,571,479	\$3,602,984	\$5,893,880	\$7,279,843	\$44,843,515
2039	\$22,071,827	\$3,701,891	\$2,648,623	\$3,642,617	\$5,990,380	\$7,388,225	\$45,445,601
2040	\$22,314,617	\$3,742,612	\$2,728,082	\$3,682,686	\$6,088,599	\$7,498,223	\$46,056,858
2041	\$22,560,077	\$3,783,780	\$2,809,924	\$3,723,196	\$6,188,570	\$7,609,863	\$46,677,451
2042	\$22,808,238	\$3,825,402	\$2,894,222	\$3,764,151	\$6,290,325	\$7,723,167	\$47,307,548
2043	\$23,059,129	\$3,867,481	\$2,981,049	\$3,805,556	\$6,393,900	\$7,838,163	\$47,947,321
2044	\$23,312,779	\$3,910,024	\$3,070,480	\$3,847,418	\$6,499,328	\$7,954,873	\$48,596,946
Totals	\$199,029,147	\$70,621,541	\$47,051,423	\$69,490,769	\$111,910,380	\$138,761,373	\$636,864,632
Notes:	31.3%	11.1%	7.4%	10.9%	17.6%	21.8%	100.0%
1)	2024 per capita s	share increased by 1	.1% each year, co	onsistent with pop	oulation growth rate	е	
		s assumed for this p					
		Excise, and Other Cl					
		ortation Element; as			4 141 1-41		
		2024 annual average n RAP, CAPP, CFCI					roote ordinance
0)	Joiale grants from	I KAP, GAPP, GFG	r, hd, wadui,		Assumes adoption	i oi Compiete St	reets ordinance.

Source: Skagit County, 2024; Transpo Group Consulting, 2024.

To understand Skagit County's ability to accomplish its desired capital projects, programmatic expenditures (from administration, maintenance, and operations) are subtracted from total revenues. This is presented in Exhibit 5: , below.

7) Federal grants from HSIP, SS4A, USDOT programs. Assumes more aggressive pursuit of federal grant sources (1.5%).

8) Projections based on historic (2015-2024) trends & on-going practices, policies, and procedures, all of which may change.

Exhibit 5: Skagit County Revenues Available for Capital Projects under Desired Future State Maintenance and Operations, 2025-2045



8: Transportation

♥ Finance ♥

### Preface

- 1 Contents
- 2 Land Use
- 3 Rural
- 4 Natural Resource Lands
- 5 Environment
- 6 Shoreline
- 7 Housing
- 8 Transportation
- 9 Utilities
- 10 Capital Facilities
- 11 Economic

  Development
- 12 Climate and Resiliency
- 13 Implementation

Appendices

218

Non-Capital Expenditures	2025-2044 Totals
Ferry-Related Maintenance	\$76,447,263
All Other Maintenance	\$245,088,689
Administration	\$108,843,611
Operations	\$122,199,477
Facilities	\$303,823
Traffic Policing	\$30,000,000
Other Expenses	\$52,000,000
Total Expenditures	\$558,435,600

Source: Skagit County, 2024; Transpo Group Consulting, 2024.

Exhibit \_\_: Skagit County Net Revenue Available for Capital Projects, 2025-2045

Total County Revenue, 2025-2045	\$636,864,632
Total County Non-Capital Expenditures, 2025-2045	\$558,435,600
Remaining Revenue for Capital Projects	\$78,429,032

Source: Skagit County, 2024; Transpo Group Consulting, 2024.

Exhibit 5: shows the limited revenues available for capital projects. Skagit County's current capital project list over the next 20 years, 2025 to 2045, is over \$\_\_\_\_ million. However, as Exhibit 6: shows, the County is currently projecting only about \$\_\_\_ million in available revenues for capital projects, leaving a gap of about \$\_\_\_ million dollars in unfunded capital projects between 2025 and 2045.

Exhibit 6: Skagit County Capital Project Summary, 2025-2045

Remaining Revenue for Capital Projects	\$78,429,032
Anticipated Capital Project Costs	\$343,294,427
County Capital Revenue Deficit	(-\$264,865,395)

Source: Skagit County, 2024; Transpo Group Consulting, 2024.

Because there are no locations where roadway LOS exceeds the adopted LOS standard, there are no roadway capacity projects necessary to meet concurrency. Therefore, the County can fully



8: Transportation

### Preface

- 1 Contents
- 2 Land Use
- 3 Rural
- 4 Natural Resource Lands
- 5 Environment
- 6 Shoreline
- 7 Housing
- 8 Transportation
- 9 Utilities
- 10 Capital Facilities
- 11 Economic

  Development
- 12 Climate and Resiliency
- 13 Implementation

**Appendices** 

219

consider additional prioritization or new revenues to help it accomplish its capital project goals, as described below.

## Summary

Under current policies, the County might only be able to fund a little over one-tenth of its desired transportation capital improvement projects for the 2025-2045 period. The County could address this shortfall in several ways:

- 1. **Prioritizing Capital Projects.** The County can prioritize its capital projects, such that projects are funded on an as-funds-are-available basis. This would result in a delay in implementation of some projects, especially lower priority improvements. The Annual Concurrency Report could be supplemented with recommendations for priority transportation investments to be incorporated into the annual Transportation Improvement Program adoption by County Commissioners.
- 2. Generating Additional Revenue. The County could increase funding for capital transportation projects through several policy changes that would generate additional transportation revenues. These include partnering with other agencies or additional grants. These include partnering with other agencies or additional grants. As an example, if Skagit County adopts a Complete Streets ordinance, which could be completed in 2025, then the County would be eligible for up to \$1 million per year in TIB Complete Streets grant funds. Other revenue generation could include a sales tax-based Transportation Benefit District, which requires County voter approval, but could provide significant revenue from visitors to Skagit County.
- 3. **Restructuring the Ferry System.** The County may consider restructuring the ferry system as an enterprise such that the ferry would no longer be subsidized by the County's overall transportation program.

These options are discussed in further detail in the Transportation Technical Appendix.

## Intergovernmental Coordination

Regional transportation planning was significantly affected by the adoption of the Growth Management Act in 1990. One of GMA's provisions authorized establishment of Regional Transportation Planning Organizations (RTPOs). In 1991, Skagit County jurisdictions joined with Island County jurisdictions to form the Skagit-Island Regional Transportation Planning



8: Transportation

♦ Demand Management ♦

### Preface

- 1 Contents
- 2 Land Use
- 3 Rural
- 4 Natural Resource Lands
- 5 Environment
- 6 Shoreline
- 7 Housing
- 8 Transportation
- 9 Utilities
- 10 Capital Facilities
- 11 Economic

  Development
- 12 Climate and Resiliency
- 13 Implementation

**Appendices** 

220

Organization (SIRTPO). The SIRTPO existed from 1991 - 2015, until it was dissolved because it no longer met the member requirements for an RTPO. Upon its dissolution, SCOG became the RTPO for Skagit County and Island County is its own RTPO.

SCOG also began serving as a Metropolitan Planning Organization (MPO) in 2003 following designation of a portion of Skagit County as a federal Urbanized Area based on the 2000 Census. The Skagit Council of Governments is the lead agency for coordinating the transportation planning efforts of jurisdictions within the county. The organization is responsible for maintaining a regional transportation plan that frames the policy basis for coordinating transportation planning and improvements within Skagit County, including County, city and town, ports, Indian tribes and public transportation service providers. SCOG maintains the regional transportation forecasting model and facilitates discussion and decision-making among its member agencies. The regional transportation plan is based on public and agency outreach and addresses the following priorities:

- Economic vitality
- Preservation
- Safety
- Mobility
- Environment
- Stewardship

In addition to the coordination provided by SCOG described above, the County and the cities and towns coordinate transportation planning and improvements that affect common interfaces of roads, non-motorized facilities and transit. In particular, the 2002 Framework Agreement between the County and the cities and towns establishes agreed upon procedures by which countywide planning policies will be developed and adopted, including those related to transportation.

## **Demand Management**

Beyond the requirements related to anticipating how physical transportation facilities are capable of accommodating the demands of growth, the County and other jurisdictions are responsible for identifying possible optional means such as management of services in creative ways that leverage the capacities of the facilities. This includes increased use of non-motorized travel, transit and car-



8: Transportation

♦ Active Transportation

### Preface

- 1 Contents
- 2 Land Use
- 3 Rural
- 4 Natural Resource Lands
- 5 Environment
- 6 Shoreline
- 7 Housing
- 8 Transportation
- 9 Utilities
- 10 Capital Facilities
- 11 Economic

  Development
- 12 Climate and Resiliency
- 13 Implementation

**Appendices** 

221

pooling, coordination of land use and transportation decisions, and encouraging major trip generators to plan their activities in such a way that peak hour travel demands are minimized.

## **Active Transportation**

GMA requires that the Comprehensive Plan's Transportation Element include a pedestrian and bicycle component "to include collaborative efforts to identify and designate planned improvements for pedestrian and bicycle facilities and corridors that address and encourage enhanced community access and promote healthy lifestyles." This requirement is addressed by the active transportation section above and policies 8A-6.1 through 8A-6.12 in this Transportation Element, as well as by the more detailed 2004 Non-Motorized Plan and policies found in Section 6 of the Transportation Technical Appendix. The active transportation policies in the Transportation Element provide high-level guidance and are drawn from and consistent with the more detailed policies in the Technical Appendix's Non-Motorized Plan. Because Skagit is a rural county, the active transportation policies and plan address equestrian as well as bicycle and pedestrian needs and goals.

Inventory. The Skagit County active transportation system is comprised of all streets and highways to which access by bicyclists and pedestrians is permitted, separated trails and pathways which have a transportation function as defined in the 2004 Non-Motorized Transportation Plan, and any system or design accommodations meant to serve active transportation users. Segments of Bayview-Edison Road, La Conner-Whitney Road, McLean Road, and West Big Lake Boulevard are capable of supporting bicyclists with dedicated shoulder areas, as are other roads identified on Figure XX above. There are other off-road trails throughout the County as well.

The Skagit County Bike Map produced by SCOG, identifies on and off-street bike routes in the County, including regional bike routes. The map classifies routes based on shoulder width and traffic volumes. Major bike routes include the Coast to Salish Route, the Coast to Cascades Route, the Coast Millennium Route, and the Cascade Trail. The bicycle system provides major connections east to west and north to south with links to adjacent counties (Skagit Council of Governments, 2024).

The Skagit County Walking Trails Map identifies walking and trail opportunities in Skagit County and provides basic information for users to locate and use them. The map also highlights trail systems in Anacortes, Burlington, Mount Vernon and at the Port of Skagit (Skagit Council of Governments, 2021).



8: Transportation

Regional
Transportation
Policies \

### Preface

- 1 Contents
- 2 Land Use
- 3 Rural
- 4 Natural Resource Lands
- 5 Environment
- 6 Shoreline
- 7 Housing
- 8 Transportation
- 9 Utilities
- 10 Capital Facilities
- 11 Economic

  Development
- 12 Climate and Resiliency
- 13 Implementation

**Appendices** 

222

Consistent with these policies, the Skagit County Health Department promotes healthy communities, including efforts to improve non-motorized networks to increase health and activity.

Regionally, SCOG has been coordinating with member agencies on the Regional Transportation Plan which identifies regionally significant active transportation projects.

## Regional Transportation Policies

The Skagit Council of Governments has adopted policies for regional transportation planning and infrastructure coordination in its capacity as both the Metropolitan Planning Organization (MPO) and the Regional Transportation Planning Organization (RTPO) for Skagit County. These policies, contained in SCOG's Skagit 2045 Regional Transportation Plan (RTP), direct more detailed goals and strategies. The RTP polices are:

**Policy 1:** Identify, encourage, and implement strategies and projects that will maximize the efficiency and effectiveness of the regional transportation system through a cooperative effort with the public, federal government, state and local governments, tribal government, private sector, and other interested parties.

**Policy 2:** Provide a Plan that identifies significant transportation facilities and services that support local comprehensive plans and ensures ongoing evaluation necessary to remain current with local, regional, inter-regional, state, federal, and public needs and requirements, while recognizing the interrelationships within the contiguous urban area and areas immediately adjacent to them.

**Policy 3:** Protect the integrity of the investment in the regional transportation system by encouraging and prioritizing timely maintenance of the system.

**Policy 4:** Facilitate cooperation, coordination and information exchange among SCOG member jurisdictions.

**Policy 5:** Maintain and implement a participation plan to ensure the early, meaningful, and continuous participation of the region's interested parties in the planning process.

**Policy 6:** Consistent with Skagit County Countywide Planning Policies, encourage efficient multimodal transportation systems that are based on regional priorities and coordinated with county and city comprehensive plans.



8: Transportation

### Preface

- 1 Contents
- 2 Land Use
- 3 Rural
- 4 Natural Resource Lands
- 5 Environment
- 6 Shoreline
- 7 Housing
- 8 Transportation
- 9 Utilities
- 10 Capital Facilities
- 11 Economic

  Development
- 12 Climate and Resiliency
- 13 Implementation

Appendices

223

For many of these policies, the RTP has goals and strategies that are intended to direct the agencies in coordinating their individual plans, improvement programs, and financing strategies.

Within this framework, the following transportation goals and policies have been adopted by Skagit County.

## Goals and Policies

Goal 8A Plan and maintain a safe, and efficient regional transportation system for the movement of people and goods in partnership, where appropriate, with the cities, tribes, transit agencies, and the Skagit Council of Governments.

## System Management

Goal 8B Maintain and improve the County roadway system consistent with the growth management strategies of the Land Use Element, and respect the unique environmental and economic character of the area, including the transportation needs of the agriculture and forest products industries.

policy 8B-1.1 Monitoring for Congestion Relief- Monitor the capacity and completeness of the multimodal transportation system to meet adopted LOS standards -in an effort to manage traffic congestion and provide safe and complete active transportation connections.

policy 8B-1.2 Right-of-Way Preservation – Anticipate and address future transportation needs through strategies for acquiring rights-of-way and limiting of encroachments or ancillary uses that could endanger future roadway improvements.

policy 8B-1.3 Multimodal transportation—Participate in the planning and implementation of multi-modal transportation systems to increase the safety, security and mobility of all users, especially in underserved communities, and provide affordable, accessible, and reliable alternatives to the passenger car, emphasizing the selection of projects that incorporate safety and security and reduce vehicle miles traveled.



8: Transportation

### Preface

- 1 Contents
- 2 Land Use
- 3 Rural
- 4 Natural Resource Lands
- 5 Environment
- 6 Shoreline
- 7 Housing
- 8 Transportation
- 9 Utilities
- 10 Capital Facilities
- 11 Economic

  Development
- 12 Climate and Resiliency
- 13 Implementation

Appendices

policy 8B-1.4 Functional Classification – Designate all county roads according to the functional classification system mandated by federal and state law based on the character of service those roads are intended to provide in urban and rural areas. Arterials should serve as the main routes to move traffic through the county. Collectors should serve as the supplemental routes for traffic within the county.

policy 8B-1.5 Skagit River - The County supports improving the flow of traffic over the Skagit River, including new bridge construction.

policy 8B-1.6 Arterial access - Primary arterial access points should be designed to ensure maximum safety while minimizing traffic flow disruptions.

policy 8B-1.7 Natural Resource Industries – Consider the transportation needs of the agriculture and forest products industries when making decisions about the management and maintenance of the roadway system.

policy 8B-1.8 To ensure integration of transportation and land use planning, make decisions regarding the location and improvement of transportation facilities and public transit in a manner consistent with the Comprehensive Plan's goals, policies, and land use map. Emphasize climate resiliency, equity, and reduction of greenhouse gas emissions in the planning and design of these projects, ensuring they support sustainable development and provide fair access to all communities.



policy 8B-1.9 Develop and adopt a Skagit County Complete Streets ordinance to ensure that context-sensitive multimodal transportation improvements can be made and, where possible, funded by grants.

policy 8B-1.10 Economic and Eco-Tourism Opportunities - consider opportunities to support economic and eco-tourism (Tulip Festival, bird-watching, etc.) when making decisions about the management and maintenance of the roadway system.

### **Multimodal Level of Service**

Goal 8C Establish multimodal level of service standards recognizing the uniqueness of each mode to gauge the performance of the County



8: Transportation

### Preface

- 1 Contents
- 2 Land Use
- 3 Rural
- 4 Natural Resource Lands
- 5 Environment
- 6 Shoreline
- 7 Housing
- 8 Transportation
- 9 Utilities
- 10 Capital Facilities
- 11 Economic

  Development
- 12 Climate and Resiliency
- 13 Implementation

**Appendices** 

## transportation system and determine areas where transportation improvements are needed.

- policy 8C-1.1 The vehicular Level of Service (LOS) standard for County roads is LOS C. LOS D is acceptable for all road segments that:
  - (a) Have Annualized Average Daily Traffic (AADT) greater than 7,000 vehicles; and
  - (b) Are NOT federally functionally classified as a Local Access Road; and
  - (c) Are designated as a County Freight and Goods Transportation Systems Route (FGTS).
- policy 8C-1.2 The vehicular LOS standard for County road intersections is LOS D.
- policy 8C-1.3 Vehicular LOS Standards shall not be the overriding factor when the County is considering road improvements. Other factors such as safety, active transportation needs, the Priority Array, and the Comprehensive Plan policies shall be given equal consideration with vehicular LOS.
- policy 8C-1.4 <u>LOS standards for pedestrian and bicycle facilities are based on the</u> completeness of a defined and planned active transportation network.

**GREEN LOS** indicates a complete segment.

ORANGE LOS indicates an incomplete or substandard segment.

**RED LOS** indicates a gap or missing segment.

- policy 8C-1.5 LOS standards for transit in the public right-of-way are based on the ADA accessibility and upgrades for connectivity to the Skagit Transit network.
- policy 8C-1.6 Design Standards Maintain urban and rural design standards for structures, roads, and utility systems constructed either by the county or other public or private sponsors. These standards shall reflect the character of the communities as defined in the Land Use, Rural, and Community Planning Elements.

### **Public Transportation Coordination**



8: Transportation

### Preface

- 1 Contents
- 2 Land Use
- 3 Rural
- 4 Natural Resource Lands
- 5 Environment
- 6 Shoreline
- 7 Housing
- 8 Transportation
- 9 Utilities
- 10 Capital Facilities
- 11 Economic

  Development
- 12 Climate and Resiliency
- 13 Implementation

Appendices

226

## Goal 8D Work with other agencies and jurisdictions to plan, coordinate, and secure grant funding for a safe, accessible, and integrated system of public transportation.

policy 8D-1.1 Transit Support- Support Skagit Transit to create incentives to encourage citizens and businesses to participate in transit use over single-occupant vehicles to reduce greenhouse gas emissions and vehicle miles traveled. Enhance the quality of transit systems viability by increasing speed, frequency, coverage, and reliability.



- policy 8D-1.2 Transit Schedules Allow County employees to adopt flexible work schedules that can be coordinated with transit schedules. Encourage similar actions by private and other public employers and employees.
- policy 8D-1.3 Support adequate funds for senior citizen and handicapped transportation systems to provide for those who, through age and/or disability, are unable to transport themselves.
- policy 8D-1.4 Encourage public transportation services to serve cities, towns, and Rural Villages, and to link with systems in adjoining counties, when financially feasible and supported by the public.
- policy 8D-1.5 Encourage private transit providers to continue to provide services that public transit cannot, including services to the County and State ferry system, and local and regional airports.
- policy 8D-1.6 Encourage coordination among public transit service providers, and between the public transit network and the non-motorized transportation system, to promote a more integrated transportation system for those traveling by means other than a private automobile.
- policy 8D-1.7 Coordinate road construction projects with Skagit Transit to ensure current and future public transit infrastructure is considered in design and construction.
- policy 8D-1.8 Work with large business and industrial employers to ensure that emerging workforce public transportation needs can be addressed by Skagit Transit and other providers.

### **Passenger Rail Transportation**



### 8: Transportation

### Preface

- 1 Contents
- 2 Land Use
- 3 Rural
- 4 Natural Resource Lands
- 5 Environment
- 6 Shoreline
- 7 Housing
- 8 Transportation
- 9 Utilities
- 10 Capital Facilities
- 11 Economic

  Development
- 12 Climate and Resiliency
- 13 Implementation

**Appendices** 

227

Goal 8E	Support passenger rail service to and through Skagit County as an
	important element of a balanced transportation system.

- policy 8E-1.1 Encourage rail agencies to implement a public education program on railroad safety.
- policy 8E-1.2 Work with the Washington State Department of Transportation, local jurisdictions other agencies, and the public to make safety and other improvements to the rail corridors to allow for increased speeds for passenger trains.
- policy 8E-1.3 Work with the Washington State Department of Transportation, local jurisdictions, other agencies and the public to determine the location of potential rail crossing closures and, where possible, to consider alternatives to such closures.
- policy 8E-1.4 Road improvement decisions shall be consistent with any plans for rail crossings closures and with other aspects of rail service.
- policy 8E-1.5 Plan for commuter rail service to Skagit County at such time it is determined to be economically and socially acceptable.

### **Ferry Service**

- Goal 8F Work to maintain county and state ferry services as an important element of the transportation network.
- policy 8F-1.1 Encourage the provision of adequate pedestrian, bicycle, transit, vehicle, and freight facilities to accommodate multimodal travel to the County and State ferry terminals in Anacortes.
- policy 8F-1.2 Work with the City of Anacortes, property owners, and residents on Guemes Island to develop and maintain adequate parking areas.
- policy 8F-1.3 To meet future increases in demand, increase service capacity of the Guemes Island Ferry by: (a) encouraging car-pooling and walk-on passengers; (b) increasing the frequency of ferry runs based on demand; (c) considering additional ferry capacity if the aforementioned procedures fail to accommodate demand; and (d) adding additional runs outside the current schedule.



8: Transportation

#### Preface

- 1 Contents
- 2 Land Use
- 3 Rural
- 4 Natural Resource Lands
- 5 Environment
- 6 Shoreline
- 7 Housing
- 8 Transportation
- 9 Utilities
- 10 Capital Facilities
- 11 Economic

  Development
- 12 Climate and Resiliency
- 13 Implementation

Appendices

228

- policy 8F-1.4 In making all decisions related to the Guemes Island Ferry, balance the needs of the Island residents, the non-resident property owners, and the County citizenry as a whole. Decisions that would have significant service or financial impacts should be made after providing ample opportunities for public review and comment.
- policy 8F-1.5 Continue to provide safe and adequate ferry service between Anacortes and Guemes Island, and a fare structure designed to recover operating costs similar to the Washington State Ferries model.
- policy 8F-1.6 Support the State's restored provision of ferry service to and from Anacortes-San Juan Islands-Vancouver Island, B.C.

### **Active Transportation Network**

Goal 8G Provide an equitable, resilienct, safe and efficient network of trails and bikeways, including both on- and off-road facilities that link populated and historically underserved areas of the County with important travel destinations. Implement inclusive planning, design, construction and maintenancepractices. Increase education, information and traffic enforcement efforts associated with active transportation as a means of lowering collision and injury rates associated with these modes.



- policy 8G-1.1 The Skagit County active transportation system is comprised of all streets and highways to which access by bicyclists and pedestrians is permitted, separated trails and pathways which have a transportation function as defined in the Active Transportation Plan, and any system or design accommodations meant to serve active transportation users.
- policy 8G-1.2 The County's Active Transportation Plan identifies County needs priorities, and potential projects.
- policy 8G-1.3 The Active Transportation Plan is a long-term plan to meet County multimodal goals and needs over 20 years. The inclusion of a project in the plan does not constitute a commitment that the County will fund or construct that project. Like all transportation projects, active transportation projects must be added to the Six-Year Transportation Improvement Program (6-Year TIP) in order to be funded.



8: Transportation

### Preface

- 1 Contents
- 2 Land Use
- 3 Rural
- 4 Natural Resource Lands
- 5 Environment
- 6 Shoreline
- 7 Housing
- 8 Transportation
- 9 Utilities
- 10 Capital Facilities
- 11 Economic

  Development
- 12 Climate and Resiliency
- 13 Implementation

Appendices

229

policy 8G-1.4 Provide for the diverse needs of bicycle, pedestrian and equestrian modes through appropriate routing and the utilization of single-use and shared-use facilities. Encourage public education for motorists and active transportation users alike on the importance of "sharing the road," consistent with State and County traffic safety policies.

policy 8G-1.5 Connect neighborhoods and communities with each other and with other important destinations including schools, employment and commercial centers, medical and social service centers, other transportation facilities and modes, scenic and recreational areas, and the active transportation facilities and systems of cities and towns within Skagit County and of adjoining areas.

policy 8G-1.6 Coordinate system planning, funding, and development with other local, regional, state, federal and tribal jurisdictions; and with public transit providers, as most public transit trips begin and end with walking, biking, or rolling.

policy 8G-1.7 Design all multimodal transportation facilities in compliance with federal, state and local accessibility standards.

policy 8G-1.8  $\,\,$  Access and trailhead facilities should include adequate parking and sanitation.

policy 8G-1.9 Promote active transportation as a viable, healthy, non-polluting alternative to the single occupancy vehicle.

policy 8G-1.10 Rail Corridors - Rail corridors should be preserved through the use of rail banking programs after affected property owners and their property rights are first adequately and legally addressed.

policy 8G-1.11 Community and subarea plans should be coordinated between state and local government and private enterprises to identify and address the implementation of multimodal facilities that provide recreational transportation opportunities as well as as safe, efficient and convenient access to residential neighborhoods, schools, parks and recreation facilities, commercial districts, activity centers, tourist areas and established or planned multi-use trails.

policy 8G-1.12 Emphasize maintenance of existing active transportation facilities, including road sweeping, striping, signing, and debris removal, and the ongoing development of



8: Transportation

#### Preface

- 1 Contents
- 2 Land Use
- 3 Rural
- 4 Natural Resource Lands
- 5 Environment
- 6 Shoreline
- 7 Housing
- 8 Transportation
- 9 Utilities
- 10 Capital Facilities
- 11 Economic

  Development
- 12 Climate and Resiliency
- 13 Implementation

Appendices

230

smooth and continuous road shoulders, including asphalt overlays or enhanced chip sealing where appropriate and feasible.

- policy 8G-1.13 Encourage updates to both the 2004 Non-Motorized Plan and the 2009 Open Space Concept Plan to support expansion of the multiuse trail network for transportation, recreation, eco-tourism, and resilience to flooding and adverse climate impacts.
- policy 8G-1.14 The County will strive to reduce air pollution and greenhouse gas emissions by promoting the use of alternative transportation modes, reducing vehicular traffic, maintaining acceptable traffic flow, and siting of facilities.



policy 8G-1.15 Encourage Skagit County school districts to consider implementing the US EPA Idle-Free Schools Toolkit for a Healthy School Environment to reduce local impacts to regional air quality.

### **Freight and Economic Development**

- Goal 8H Support economic development goals by providing adequate air, rail and surface freight handling routes and facilities throughout the County transportation system.
- policy 8H-1.1 Freight and Goods Transport System Invest in road improvements to create an All-Weather Road System as part of the Freight and Goods Transportation System (FGTS). In conjunction with the state, designate portions of the road system as truck routes.
- policy 8H-1.2 Provide roads structurally adequate to handle anticipated commercial traffic demand, particularly on the FGTS.
- policy 8H-1.3 Encourage the enhancement and expansion of freight rail service to and from economic activity centers.
- policy 8H-1.4 Encourage improvements to air transportation facilities consistent with the ports of Skagit County and the state Aviation System Plan. Improve road and transit linkages to airport facilities.

### **Tourism and Recreation**



8: Transportation

### Preface

- 1 Contents
- 2 Land Use
- 3 Rural
- 4 Natural Resource Lands
- 5 Environment
- 6 Shoreline
- 7 Housing
- 8 Transportation
- 9 Utilities
- 10 Capital Facilities
- 11 Economic

  Development
- 12 Climate and Resiliency
- 13 Implementation

Appendices

231

Goal 8I	Support the promotion of tourism, recreation, and special events
	through the County transportation system.

- policy 8I-1.1 Involve affected jurisdictions in the planning and design of transportation projects that affect major tourism, park, and recreation facilities.
- policy 8I-1.2 Coordinate management of the transportation system during special events with the responsible program organizations, while minimizing the disruption of normal economic operations including agriculture, forestry, and other natural resource industries.
- policy 8I-1.3 Encourage the state to consider high-season traffic demand on SR 20 in East Skagit County whenever the state studies the need for improvements.

### **Scenic Highways**

- Goal 8J Support the preservation and enhancement of scenic highways and historic, archeological and cultural resources within Skagit County.
- policy 8J-1.1 Scenic Roads Program Encourage the state and federal Scenic Highways and Scenic Byways programs to ensure the preservation of scenic resources along designated highways.
- policy 8J-1.2 Interpretive sites Develop cultural, historic and natural interpretive sites situated on public lands in a way that non-motorized travelers can enjoy them.
- policy 8J-1.3 Coordination Work with the state to implement and maintain highway heritage programs in Skagit County, which integrate scenic resource preservation with the enhancement of access to historic, archeological and cultural resources along the County's highways.

### **Traffic Safety**

- Goal 8K Provide a safe travel environment for county residents and visitors in all modes of transportation. Recognize public safety, education, and law enforcement as integral to the development of non-motorized transportation opportunities in Skagit County.
- policy 8K-1.1 Safety Improvements Include safety improvements as a priority in all capital projects and maintenance decisions relating to the County road system.



8: Transportation

#### Preface

- 1 Contents
- 2 Land Use
- 3 Rural
- 4 Natural Resource Lands
- 5 Environment
- 6 Shoreline
- 7 Housing
- 8 Transportation
- 9 Utilities
- 10 Capital Facilities
- 11 Economic

  Development
- 12 Climate and Resiliency
- 13 Implementation

Appendices

232

- policy 8K-1.2 Rules of the Road Promote the safe use of transportation facilities and conformance with "rules of the road."
- policy 8K-1.3 Education -Encourage educational programs that teach or encourage transportation safety for all non-motorized users. Encourage awareness among motorists of the rights and responsibilities of motorists and cyclists and the importance of "sharing the road."
- policy 8K-1.4 Minimize conflicts Encourage planning, design and educational programs that help minimize conflicts among users.
- policy 8K-1.5 Balance transportation user convenience with safety, preservation of capacity, and access management.

### **Road Maintenance and Monitoring**

- Goal 8L Develop a systematic approach for monitoring and maintaining the transportation system in a cost-effective manner. Provide a high level of maintenance to the County transportation system.
- policy 8L-1.1 Monitor (count and assess) traffic volumes on all arterial and major collector roads, and other selected roads as needed, to assist in planning and capital facility programs.
- policy 8L-1.2 Coordinate monitoring efforts with other County departments as appropriate, and with other state and local jurisdictions and agencies.
- policy 8L-1.3 Operate a road and bridge maintenance management program to ensure that roads and bridges are adequately protected from overloading, meet County and state standards, and are programmed for maintenance and repair on a regular basis.
- policy 8L-1.4 Maintain a program for addressing traffic safety problems through monitoring of high incident conditions.
- policy 8L-1.5 Encourage WSDOT and WDFW to fund improvements to the collision database to include incidents of wildlife collisions on County roads, using this data to inform and improve traffic safety measures, prioritize mitigation efforts, and reduce risks to both wildlife and motorists.



8: Transportation

### Preface

- 1 Contents
- 2 Land Use
- 3 Rural
- 4 Natural Resource Lands
- 5 Environment
- 6 Shoreline
- 7 Housing
- 8 Transportation
- 9 Utilities
- 10 Capital Facilities
- 11 Economic

  Development
- 12 Climate and Resiliency
- 13 Implementation

Appendices

- policy 8L-1.6 Work with the SCOG to enhance transportation accessibility with a regional Intelligent Transportation Systems architecture that includes traveler information as a major component.
- policy 8L-1.7 Encourage and support the expansion of electric vehicle charging stations, including communities east of Interstate 5.
- Goal 8M Select and build the most efficient mix of transportation modes esbased on the need to balance accessibility and demand before major capital expenditures are made.
- policy 8M-1.1 Implement transportation system management techniques, such as the synchronization of traffic signals and provision of left-turn lanes, as a way to increase the efficiency and safety of the existing transportation system with a minimum of cost.
- policy 8M-1.2 Encourage the Skagit Council of Governments to implement transportation demand management strategies, such as increased transit service and flexible work schedules, to reduce the demand for travel in single-occupancy vehicles, especially at peak traffic periods.
  - Goal 8N Incorporate multimodal transportation goals, policies, and strategies into all County land use decisions.
- policy 8N-1.1 Impacts of Growth Growth and development decisions shall ensure that the short- and long-term public costs and benefits of needed transportation facilities are addressed concurrently with associated development impacts.
- policy 8N-1.2 Directing Growth Mitigate transportation impacts, wherever possible, by directing new development into areas where long term capacity exists on the arterial and collector system.
- policy 8N-1.3 Require new development and redevelopment to provide ADA upgrades and adequate multimodal transportation facilities within and adjacent to the development, and to provide access and connectivity to public transit, where available.



8: Transportation

Goals and Policies
 Goals and Policies
 Goals
 G

### Preface

- 1 Contents
- 2 Land Use
- 3 Rural
- 4 Natural Resource Lands
- 5 Environment
- 6 Shoreline
- 7 Housing
- 8 Transportation
- 9 Utilities
- 10 Capital Facilities
- 11 Economic

  Development
- 12 Climate and Resiliency
- 13 Implementation

Appendices

234

- policy 8N-1.4 Airport Expansion In the vicinity of the Skagit Regional Airport, review development proposals to avoid future conflicts and the foreclosure of opportunities for future airport expansion.
- Coordination with County Engineer Following major amendments to the Comprehensive Plan, the County Road Engineer shall review the Functional Classification, the Priority Array, and the road standards for consistency and compliance with the Comprehensive Plan. Recommended changes shall be forwarded to the Planning Department and the Planning Commission for comments prior to their submittal to the Board of County Commissioners for action. The review shall take place within the first year after major Comprehensive Plan updates.
- policy 8N-1.6 Support for Existing Development Coordinate efforts to develop infrastructure that improves the efficiency of existing major industrial and commercial areas.
- policy 8N-1.7 Right-of-Way Dedication The County shall require dedication of right-of-way for multimodal transportation improvements needed in conjunction with the approval of development projects.
- policy 8N-1.8 Land Use Compatibility The planning, design, location and construction of new transportation projects and facilities shall consider and be compatible with adjacent land uses, as indicated in the Comprehensive Plan and development regulations, including natural resource activities and rural residential areas.
- policy 8N-1.9 Arterials and collectors When arterials and collectors traverse residential areas, appropriate traffic controls shall be employed to balance the multimodal transportation needs of both the local residents and the traveling public.
- policy 8N-1.10 Incorporate Complete Street standards within the land development regulations to ensure that new development and redevelopment provide adequate multimodal transportation facilities within and adjacent to the development.
- policy 8N-1.11 Implement development regulations that allow electric vehicle infrastructure, including battery charging stations, as a use in all areas except those zoned for residential or resource use or critical areas.



8: Transportation

### Preface

- 1 Contents
- 2 Land Use
- 3 Rural
- 4 Natural Resource Lands
- 5 Environment
- 6 Shoreline
- 7 Housing
- 8 Transportation
- 9 Utilities
- 10 Capital Facilities
- 11 Economic

  Development
- 12 Climate and Resiliency
- 13 Implementation

Appendices

235

policy 8N-1.12 Where on-going maintenance costs can be justified, promote the use of Low Impact Development (LID) techniques, such as permeable pavement, in transportation projects to mitigate the harmful impacts of roadway runoff on critical salmon habitats.

policy 8N-1.13 Promote transportation improvement strategies that support future densification of urban growth areas while transitioning and connecting seamlessly to rural areas.



Goal 80 Ensure that suitable mitigation measures for addressing the impacts of growth are fair and equitable, and that transportation impacts at the project and system levels are mitigated concurrently with the project, consistent with the Growth Management Act.

policy 80-1.1 When a development project has a particular impact on the safety, structure or capacity of the County's road system, suitable mitigation shall be required in the form of improvements or through the use of adopted impact fees, which may include pedestrian and bikeway projects.

policy 80-1.2 The County may, in cooperation with a city, collect impact fees on behalf of that city or town for development within its Urban Growth Area, and may enter into cost sharing arrangements where each shares impact fees collected by the other for impacts to their respective roads.

policy 8O-1.3 As an alternative, the County may agree to participate in joint planning, funding, and construction of mutually beneficial transportation improvement projects for the unincorporated portion of a city UGA and the adjacent area in the county with city willing to enter into a Joint Transportation Planning, Funding, and Construction Agreement with the County.

policy 8O-1.4 The County may consider the use of impact fees and SEPA mitigation fees as a means to ensure that adequate facilities (including but not limited to transit, pedestrian, bikeways, or roadways) are available to accommodate the direct impacts of new growth and development.

policy 8O-1.5 If an impact fee ordinance is not in place, the County may require large developments to make improvements or pay a fee in lieu if the development significantly adds to a road's need for capacity improvement, to a roadway safety



8: Transportation

### Preface

- 1 Contents
- 2 Land Use
- 3 Rural
- 4 Natural Resource Lands
- 5 Environment
- 6 Shoreline
- 7 Housing
- 8 Transportation
- 9 Utilities
- 10 Capital Facilities
- 11 Economic

  Development
- 12 Climate and Resiliency
- 13 Implementation

Appendices

236

problem, or to the deterioration of a physically inadequate roadway. Such traffic impact contributions are in addition to transportation facility improvements required in the immediate area for access to and from the development.

- policy 8O-1.6 The County, in cooperation with the development community, may address transportation impacts of growth, through the GMA and the State Environmental Policy Act as a practical solution to meet the intent of Goal 8A-14 above.
- policy 80-1.7 Publish an Annual Concurrency Report for County road segments, intersections, and active transportation network completeness to inform the six-year Transportation Improvement Program (TIP) process.
  - Goal 8P Jointly plan, prioritize, and finance transportation improvements with federal, state, regional, and municipal partners for the greatest public benefit.
- policy 8P-1.1 Future Plans Coordinate transportation plans with local, state, and tribal jurisdictions through the Skagit Council of Governments, to identify and provide solutions for anticipated transportation challenges identified over the 20-year life of the Comprehensive Plan.
- policy 8P-1.2 Encourage the state to provide facilities for active transportation as part of improvements to all state highways, consistent with RCW 47.04.035 Complete Street Principals.
- policy 8P-1.3 Joint Development Cooperate with the cities and towns in planning for joint development of transportation improvements that support mutual objectives.
- policy 8P-1.4 State Highway Improvements In order to ensure that local efforts to meet GMA concurrency requirements are not undermined by inadequate state highways, support efforts at the state level to adequately fund legitimate highway improvement needs.
- policy 8P-1.5 Ensure the early, meaningful, inclusive, equitable, and continuous participation of the region's interested parties in the planning process, and encourage the Washington State Department of Transportation to maintain close coordination with the local jurisdictions and the Skagit Council of Governments in transportation planning and in the transportation project decision-making process.



8: Transportation

### Preface

- 1 Contents
- 2 Land Use
- 3 Rural
- 4 Natural Resource Lands
- 5 Environment
- 6 Shoreline
- 7 Housing
- 8 Transportation
- 9 Utilities
- 10 Capital Facilities
- 11 Economic

  Development
- 12 Climate and Resiliency
- 13 Implementation

Appendices

237

policy 8P-1.6	The County fully supports the "Americans with Disabilities Act (ADA) of 1990"
	and will implement the Skagit County ADA Transition Plan for facility upgrades

- policy 8P-1.7 Traffic Impacts In determining traffic impacts of development projects, the County should consider the impacts to all jurisdictions (county, city/town, and state) and condition such projects as necessary to mitigate the impacts.
- policy 8P-1.8 Promote modal interconnectivity that best serves the users by identifying missing links and connections, and working with partner agencies to provide missing links.
- policy 8P-1.9 Provide a County Transportation Element that supports local Town and City comprehensive plans, including unincorporated UGAs.
- policy 8P-1.10 Ensure equitable, inclusive, and accessible public engagement opportunities to all Skagit County citizens in the development of transportation plans.
- policy 8P-1.11 Collect, consider, and where feasible, incorporate public comments prior to making public funding decisions on transportation decisions.
- policy 8P-1.12 Encourage efficient, multimodal transportation systems that are based upon regional priorities and coordinated with county and city comprehensive plans.
  - Goal 8Q Integrate the Six-Year Transportation Improvement Program (TIP) and the 20-year long range transportation needs assessment with the Capital Facilities Plan consistent with the goals and policies of this Comprehensive Plan.
- policy 8Q-1.1 Evaluation Criteria Evaluate proposed projects according to the Comprehensive Plan goals and policies as well as engineering feasibility, costs and benefits to the public, safety, impacts to the built and natural environment, community support, opportunities for staged implementation, system benefits and maintainability.
- policy 8Q-1.2 Funding Make transportation capital investment decisions in consideration of capacity, safety, economic development, public health, and growth management needs.
- policy 8Q-1.3 All transportation capital improvements shall incorporate removal of barriers to fish passage, where applicable. These projects will also consider wildlife habitat



# Comprehensive Plan 2025-2045

3: Transportation

### Preface

- 1 Contents
- 2 Land Use
- 3 Rural
- 4 Natural Resource Lands
- 5 Environment
- 6 Shoreline
- 7 Housing
- 8 Transportation
- 9 Utilities
- 10 Capital Facilities
- 11 Economic

  Development
- 12 Climate and Resiliency
- 13 Implementation

Appendices

238

connection opportunities, pedestrian recreational connection opportunities, and climate-related adaptation potential.

policy 8Q-1.4 To the extent feasible, all new and expanded County transportation facilities shall be designed, sited, and constructed to protect against adverse climate impacts.



## Comprehensive Plan

2025-2045

9: Utilitie:

### Preface

- 1 Contents
- 2 Land Use
- 3 Rural
- 4 Natural Resource Lands
- 5 Environment
- 6 Shoreline
- 7 Housing
- 8 Transportation
- 9 Utilities
- 10 Capital Facilities
- 11 Economic

  Development
- 12 Climate and Resiliency
- 13 Implementation

Appendices

## 9 Utilities

Introduction240
Water241
Skagit County Coordinated Water System Plan241
Instream Flow Rule242
Sanitary Sewer243
Stormwater244
Solid Waste245
Electrical Power245
Natural Gas246
Telecommunications247
Utilities Issues247
GMA Mandate247
Goals and Policies248
Utilities248
Systems Coordination248
Consistency of Plans and Standards249
Utility Facility Siting249
Undergrounding250
Energy Conservation251
Solid Waste Management251
Sanitary Sewer252
Water252
Stormwater
Risk Avoidance255



9· Utilities

♦ Introduction ♦

### Preface

- 1 Contents
- 2 Land Use
- 3 Rural
- 4 Natural Resource Lands
- 5 Environment
- 6 Shoreline
- 7 Housing
- 8 Transportation
- 9 Utilities
- 10 Capital Facilities
- 11 Economic

  Development
- 12 Climate and Resiliency
- 13 Implementation

**Appendices** 

240

## Introduction

The Growth Management Act requires comprehensive plans to include utilities elements. Skagit County has elected to describe all public and private utilities in this element. This includes public water, sanitary sewer, surface water management, and solid waste, as well as private electrical power, natural gas and telecommunications utilities. The GMA requires comprehensive plans to address these facilities and services in the following manner:

- Inventory the general location of existing utilities.
- Establish the proposed location of proposed utilities.
- Examine the capacity of existing and proposed utilities.

GMA requires the utility element to describe locations, capacities, and need for utilities. The policies in this element cover private natural gas, telecommunications, electric utilities; and public solid waste, sewer, water, and surface water utilities. The information relating to utility service providers contained in this Plan is a summary only. More detailed discussions of the topics covered in this element are found under separate cover in utility service provider capital functional plans and in the following documents and websites:

- The Skagit County iMap website (available at www.skagitcounty.net/Maps/iMap). This website shows facilities for several types of utilities, including:
  - transmission pipelines;
  - stormwater facilities;
  - Group A Public Water Systems.
- The Skagit County online Map Gallery. This website has an extensive gallery of maps in Adobe pdf format which are free to view and download. For utilities, this includes a Dike District Map and Drainage District Map.
- The Skagit Transit website, located at www.skagittransit.org/routes. This website contains a map of the Skagit Transit system.
- Skagit County Coordinated Water System Plan Regional Supplement, 2000. This document provides information on existing water facilities, management and conservation strategies, a needs forecast through 2040, and the availability of water rights to meet those needs, all within the framework of growth management.



9: Utilities

♥ Water

### Preface

- 1 Contents
- 2 Land Use
- 3 Rural
- 4 Natural Resource Lands
- 5 Environment
- 6 Shoreline
- 7 Housing
- 8 Transportation
- 9 Utilities
- 10 Capital Facilities
- 11 Economic

  Development
- 12 Climate and Resiliency
- 13 Implementation

Appendices

241

- Anacortes-Fidalgo Island Coordinated Water System Plan
- The Capital Facilities Plan (CFP), an element of the Skagit County Comprehensive Plan that is updated annually. This plan contains information and policies regarding financing, level of service and implementation of capital improvement projects.
- Skagit County Comprehensive Economic Development Strategy (CEDS) (updated 2005) and 2013 CEDS Implementation Plan. These plans contain information on utility infrastructure such as sewer service and treatment projects, surface water projects, and utility corridor improvements, as well as estimated costs and potential funding sources.
- Skagit County Comprehensive Solid Waste Management Plan Update and Environmental Impact Statement, April 1994, December 2005, amended June 2008. Summarizes actions to be taken regarding solid waste management and an implementation schedule showing recommendations and associated costs.
- Skagit County Draft GMA Puget Power Electrical Facility Plan and map updates (November 1992) and system map updates (April 2015).

## Water

A large portion of rural Skagit County (an estimated 5,700 lots) is affected by the Skagit River Basin Instream Resources Protection Program Rule (WAC 173-503) adopted in 2001. Owners of these lots may not rely on permit exempt wells as an approved water source for new development unless the landowners can demonstrate a legal uninterruptable water source. Skagit County is working with the Department of Ecology, PUD, and other water purveyors, Tribes, and affected property owners to develop and implement water supply projects and solutions in those areas affected by the Skagit River instream flow rule.

## Skagit County Coordinated Water System Plan

Under state law, water utilities are required to establish procedures for coordinated planning under the framework of a "coordinated water system plan" (CWSP). Skagit County's CWSP was updated in 1999 and 2000 (Regional Supplement) and describes the characteristics of the public water service providers in the county. These include "Group A" systems that serve 15 or more connections or 25 or more people per day for 60 or more days per year. They must meet state and federal Safe Drinking Water Act requirements. In addition, there a number of "non-expanding" and "Group B" water systems that serve smaller areas and are not required to meet



9: Utilities

♥ Water

### Preface

- 1 Contents
- 2 Land Use
- 3 Rural
- 4 Natural Resource Lands
- 5 Environment
- 6 Shoreline
- 7 Housing
- 8 Transportation
- 9 Utilities
- 10 Capital Facilities
- 11 Economic

  Development
- 12 Climate and Resiliency
- 13 Implementation

**Appendices** 

242

federal standards. The federal and state statutory requirements for water system planning and coordination overlap the GMA.

The Skagit County Coordinated Water System Plan was jointly developed by all of the major Skagit County water utilities, in cooperation with the County and State agencies consistent with the Public Water System Coordination Act (RCW 70.116).

The Urban Service Areas for the Skagit County water purveyors are defined, as well as the rural service areas. The CWSP incorporates a level of service standard for rural public water service and related fire protection. An agreement on level of service between the County, water purveyors, cities, and County Fire Marshal is also incorporated in the CWSP.

The water demand projections incorporated in the CWSP were based on state Office of Financial Management (OFM) population projections and further adjusted to reflect OFM and land use criteria to help ensure consistency with the GMA planning procedure. Projections of future water demand are based on a population forecast of 155,257 persons in 2030, 157,741 persons in 2040, and 160,265 persons in 2050. These forecasts are relatively similar to the population forecast in this Comprehensive Plan Update, of 160,830 persons in 2045. Therefore, the CWSP, which plans for water supply through the year 2050, addresses demand projections and needed improvements for a future population similar to that being planned for in this Update.

The evolving land use and water resource management planning programs of Skagit County are reflected in the CWSP's Joint Operating Agreement (JOA) between the City of Anacortes and Skagit PUD. This JOA establishes the CWSP (and GMA) document as the framework for regional water supply and transmission development. It ensures that the two major water supply providers in Skagit County will work cooperatively to ensure that water supply will be available where and when required, in accordance with the County's Comprehensive Plan.

The CWSP and Joint Operating Agreement combine to provide a comprehensive water supply and capital improvement plan for this Comprehensive Plan. The individual Water System Plans are incorporated by reference and by law in the CWSP, and identify priorities for expansion of public water systems, including to those rural areas where development is affected by the Skagit River instream flow rule described below.

## Instream Flow Rule

In 2001, the Washington State Department of Ecology ("Ecology") adopted the Skagit River Basin Instream Resources Protection Program Rule (WAC 173-503) ("2001 Rule"), establishing minimum river and stream flows for salmon habitat. Although the 2001 Rule in draft form



9: Utilitie:

♦ Sanitary Sewer

### Preface

- 1 Contents
- 2 Land Use
- 3 Rural
- 4 Natural Resource Lands
- 5 Environment
- 6 Shoreline
- 7 Housing
- 8 Transportation
- 9 Utilities
- 10 Capital Facilities
- 11 Economic

  Development
- 12 Climate and Resiliency
- 13 Implementation

**Appendices** 

243

allocated water for rural landowners and agriculture, the published 2001 Rule failed to provide a water allocation for rural landowners or agriculture.

In 2006, Ecology amended the 2001 Rule in an effort to fix this problem, establishing a small allocation for rural landowners and agriculture in the Skagit River Basin and each of its tributaries (the "2006 Amendment").

In 2008, the Swinomish Indian Tribal Community ("Swinomish") filed suit against the State in an effort to invalidate the 2006 Amendment. On October 3, 2013, the Washington Supreme Court ruled in favor of Swinomish, invalidating the 2006 Amendment. Swinomish v. State, Wa. Sup. Ct. Case No. 87672-0.

As a result of the Swinomish lawsuit, Ecology provided the following guidance:

Skagit County is legally required to stop issuing building permits and subdivision approvals in the Skagit Basin that rely on new wells, unless Ecology approves a plan for mitigation (or a plan for reliance on an alternative water source during times when the minimum instream flow requirements set in WAC 173-503 are not met).

Skagit County will work closely with landowners, Ecology, and local water purveyors to seek solutions to the lack of available water due to the 2001 Rule. Options include mitigation, securing alternative water sources, and encouraging water purveyors such as Skagit PUD to extend piped water to affected rural areas. The County may also support legislative solutions to water availability issues created by the 2001 Rule.

## Sanitary Sewer

Sewer service is available in Anacortes, Burlington, Big Lake, Concrete, La Conner, Mount Vernon, and Sedro-Woolley. Public sewer service is generally not provided in rural areas. The Skagit County Health Department and the Skagit Public Utilities District (PUD) have considered the feasibility of providing sanitary sewer service to some areas where public health issues have been raised due to failing on-septic systems, although so far, sewer service has been found to be prohibitively expensive. The Health Department works with these communities to find solutions that utilize improved septic treatment. That process involves testing existing systems and determining solutions to problems, most of which have been resolved.

Within the UGAs, sanitary sewer service is provided by the cities and towns and the PUD. Expansion of these services is implemented as part of the development process. The ability to provide sewer service is considered by the County in proposals to alter UGA boundaries.



9: Utilities

♦ Stormwater
♦

### Preface

- 1 Contents
- 2 Land Use
- 3 Rural
- 4 Natural Resource Lands
- 5 Environment
- 6 Shoreline
- 7 Housing
- 8 Transportation
- 9 Utilities
- 10 Capital Facilities
- 11 Economic

  Development
- 12 Climate and Resiliency
- 13 Implementation

Appendices

## 244

## Stormwater

Surface water management within the county includes regulation of new development; county planning, design, construction, and maintenance of facilities; and other facilities such as drainage ditches that are the responsibility of special districts. Surface water management is necessary for both water quantity and quality. The State requires that the County ensure that surface water is managed in compliance with the 2012 Stormwater Management Manual for Western Washington, as amended in 2024, and related federal water quality standards.

The Stormwater Manual provides guidance on measures necessary to control the quality and quantity of stormwater produced by new development and redevelopment to comply with water quality standards.

The Washington State Department of Ecology issued the updated 2024-2029 Western Washington Phase II Municipal Stormwater Permit in 2024, which applies to portions of Skagit County. The Phase II Permit requires that permit recipients develop and implement a Stormwater Management Program (SWMP). The Plan must include components relating to:

- Public Education and Outreach;
- Public Involvement and Participation;
- Illicit Discharge Detection and Elimination;
- Controlling Runoff from New Development, Redevelopment and Construction Sites; and
- Municipal Operations and Maintenance.

The Permit requires that Skagit County report annually on the progress of its permit program and provide a written plan of activities for the coming year. Skagit County issued its 2024 Stormwater Management Program Plan report in March of 2024. The report is the County's Stormwater Management Program compliance document and describes what the County will do to maintain compliance over the next year of the Permit term.

The County's surface water utility collects annual assessments from property owners to pay for some of its operations. However, most drainage projects are the result of road funds and therefore tend to be included in road improvement projects. This includes culvert replacements and "salmon enhancement" projects that are also funded by state and federal programs.



9: Utilities

♦ Solid Waste
♦

### Preface

- 1 Contents
- 2 Land Use
- 3 Rural
- 4 Natural Resource Lands
- 5 Environment
- 6 Shoreline
- 7 Housing
- 8 Transportation
- 9 Utilities
- 10 Capital Facilities
- 11 Economic

  Development
- 12 Climate and Resiliency
- 13 Implementation

**Appendices** 

245

## Solid Waste

The County's solid waste management system consists of the collection and delivery of waste including recyclable materials to transfer stations, from which these materials are shipped to remote landfills and processing centers. According to the Washington State Department of Ecology, in 2021 approximately 139,165 tons of solid waste from Skagit County were landfilled or incinerated. This included 121,029 tons of municipal/commercial solid waste, as well as dredge, soils, industrial waste, construction and demolition debris, and other categories. As of 2003, 27% of solid waste generated in Skagit County was recycled or composted and 23% diverted to energy recovery and other uses, and the remaining 50% shipped to an out-of-county landfill.

The Skagit County Comprehensive Solid Waste Management Plan, completed in 2005 with updates in 2008 and 2017, provides a guide for solid waste activities in Skagit County. It describes county demographics, waste quantities, and the solid waste management system, and includes recommended actions with an implementation schedule and associated costs.

## **Electrical Power**

Puget Sound Energy (PSE) is an investor-owned utility providing electrical service to approximately 1.2 million residential, commercial, and industrial customers in eight counties in western Washington. (Puget Sound Energy, 2015) This includes approximately 60,000 electric customers in Skagit County. To provide reliable service, PSE builds, operates, and maintains an extensive electrical system consisting of generating plants, transmission lines, substations, and distribution systems. PSE power-delivery facilities in Skagit County include 1,400 miles of overhead facilities and 1,000 miles of underground cables.

PSE generates about 46 percent of the electricity used by customers from its own power plants, and the rest is purchased from utilities, power producers, and energy marketers. Electricity provided by PSE to Skagit County is often produced with the Baker River Dams and is interconnected to the Northwest's regional transmission grid through a network of transmission facilities. PSE will be deploying smart grid technology at each level of infrastructure to enhance and automate monitoring, analysis, control and communications capabilities along its entire grid.

PSE is regulated by the Washington Utilities and Transportation Commission (WUTC) and is obligated to serve its customers subject to WUTC rates and tariffs. PSE is required by the WUTC to complete an Integrated Resource Plan every two years to forecast the resources necessary to



9: Utilitie:

### Preface

- 1 Contents
- 2 Land Use
- 3 Rural
- 4 Natural Resource Lands
- 5 Environment
- 6 Shoreline
- 7 Housing
- 8 Transportation
- 9 Utilities
- 10 Capital Facilities
- 11 Economic

  Development
- 12 Climate and Resiliency
- 13 Implementation

**Appendices** 

246

meet future demand over a 20-year period. The current plan, filed in 2013, forecasted that PSE would need to acquire approximately 4,900 megawatts of new power-supply capacity by 2033. More than half of this demand can be met by energy efficiency and the renewal of transmission contracts; the remainder is likely to be met with additional natural gas-fired resources.

To meet local electric demand in Skagit County, new transmission lines and substations may need to be constructed, and existing facilities will need to be maintained and possibly rebuilt. Potential major construction anticipated in Skagit County in the next 10 to 20 years includes the following:

- Rebuilding the Sedro-Woolley to Bellingham #4 Transmission line. This line currently runs from PSE's substation in Sedro-Woolley to the Bellingham Substation in Bellingham. It will be rebuilt within the same corridor as the existing line.
- A new substation in South/Central Skagit County and one or two new connecting 115 kV transmission lines between existing substations, such as the Sedro-Woolley substation in Sedro-Woolley.
- A new substation in the vicinity of Fidalgo Bay to enhance capacity and reliability to the major industries in the area.

## Natural Gas

Cascade Natural Gas transmits and distributes natural gas to more than 260,000 customers in 96 communities in Washington and Oregon. This includes 226,000 residential customers, 33,000 commercial customers, and 700 industrial customers. Subsidiary CGC Resources manages the company's pipeline capacity. The utility obtains its gas mainly from Canadian suppliers. Cascade Natural Gas has a pipeline in Skagit County that extends from Anacortes in the west to Sedro Woolley in the east. (WUTC 2015, Skagit County 2015)

The Washington Utilities and Transportation Commission regulates private, investor-owned natural gas utilities in Washington to ensure regulated companies provide safe and reliable service to customers at reasonable rates.

## **Telecommunications**

Frontier Communications Northwest is the primary provider of telecommunications services in Skagit County. The Washington Utilities and Transportation Commission regulates rates and



9: Utilities

♥ Utilities Issues ♥

### Preface

- 1 Contents
- 2 Land Use
- 3 Rural
- 4 Natural Resource Lands
- 5 Environment
- 6 Shoreline
- 7 Housing
- 8 Transportation
- 9 Utilities
- 10 Capital Facilities
- 11 Economic

  Development
- 12 Climate and Resiliency
- 13 Implementation

**Appendices** 

247

services of telephone companies operating in Washington State, but does not regulate cable, internet, wireless phones, or "voice over internet protocol" (VOIP). Skagit County coordinates provisions of these services through the development permitting process.

## **Utilities Issues**

Other than water rights in the low-flow stream basins and isolated instances of septic failures, the public utility services in Skagit County's rural areas have sufficient capacities to accommodate projected growth. Distribution of these services is addressed concurrently with growth and development. The provision of services within the UGAs is coordinated with the cities and towns. The private utilities have not indicated any capacity or distribution issues that have an effect on forecasted growth in the rural area.

Utility locations are determined by utility providers based on system needs and planned growth. Some utility projects are important to the County's economic development. The *Comprehensive Economic Development Strategy* 2013 Implementation Plan includes examples of major planned utility infrastructure projects such as major drainage improvements proposed by Skagit County or cities, or municipal sewer improvements.

## Goals and Policies

## **Utilities**

Goal 9A Ensure the provision of high quality, cost effective and environmentally sensitive utility services in cooperation with public and private providers.

## **Systems Coordination**

- Goal 9A-1 Coordinate and encourage timely, safe, and cost-effective planning and design of utility systems with providers and state and federal agencies.
- policy 9A-1.1 **Utility Agreements** Agreements between the county and utility system providers shall provide for the coordination between functional plans and capital facility plans; address the joint use of corridors, installations, and rights-of-way;



9: Utilities

### Preface

- 1 Contents
- 2 Land Use
- 3 Rural
- 4 Natural Resource Lands
- 5 Environment
- 6 Shoreline
- 7 Housing
- 8 Transportation
- 9 Utilities
- 10 Capital Facilities
- 11 Economic

  Development
- 12 Climate and Resiliency
- 13 Implementation

Appendices

248

ensure that development permit reviews address all affected utilities; and mitigate impacts of utility improvement projects.

policy 9A-1.2 Human Health and Power Facilities – In reviewing proposals for new power facilities, the county shall consider whether the latest conclusions of scientific research on extremely low frequency (ELF) electromagnetic fields (EMF) have been used to reduce exposure that might affect human health.

## **Consistency of Plans and Standards**

- Goal 9A-2 Ensure the consistency, compatibility, and concurrency of utility functional plans through periodic review.
- policy 9A-2.1 Utility Facility Planning Utility system plans shall be reviewed for consistency with the County Comprehensive Plan.
- policy 9A-2.2 Vegetation Management The county shall use standards for vegetation management in public rights-of-way in approving utility providers' proposals.

  Such standards shall be based on similar standards of the state Department of Transportation.
- policy 9A-2.3 Critical Areas Any utility construction including maintenance and repair shall comply with county regulations including the Critical Areas Ordinance and vegetation management standards.

## **Utility Facility Siting**

- Goal 9A-3 Site facilities consistent with the policies of the Land Use Element.
- policy 9A-3.1 Siting at Critical Areas The county shall ensure that utility facilities are not sited in designated critical areas unless feasible alternatives are unavailable, in which case suitable mitigation in accordance with the critical areas regulations shall be required.
- policy 9A-3.2 Siting of Major Facilities Outdoor installations of transfer and distribution stations providing electrical power, communications, and natural gas, should, where practicable, be located in industrial or commercially zoned areas. Stations should be reasonably compatible with surrounding uses. Where system design or



9: Utilities

### Preface

- 1 Contents
- 2 Land Use
- 3 Rural
- 4 Natural Resource Lands
- 5 Environment
- 6 Shoreline
- 7 Housing
- 8 Transportation
- 9 Utilities
- 10 Capital Facilities
- 11 Economic

  Development
- 12 Climate and Resiliency
- 13 Implementation

Appendices

economics necessitate location of such installations in residential or rural areas, installations shall be suitably screened or enclosed so as to eliminate or substantially reduce the visual impact. This may be achieved through appropriate setbacks and screening, such as, buildings, natural topography, landscaping, and vegetation.

- policy 9A-3.3 Land Use Utility facilities may be permitted in all land use zones when and where utility franchises exist and if they are in compliance with this Comprehensive Plan and related codes and standards.
- policy 9A-3.4 Wireless Communications Siting of wireless facilities shall minimize visual and noise impacts, through the utilization of existing sites and structures where possible, adequate setbacks, and appropriate landscape screening.

## **Undergrounding**

- Goal 9A-4 Encourage underground utility distribution lines to reduce visual and safety impacts of overhead lines where economically feasible.
- policy 9A-4.1 **Planning** Utility providers shall be encouraged to plan for underground installation of utility lines, and private developers shall be required to underground utilities as directed during permit review.
- policy 9A-4.2 **Implementation** Existing overhead utilities shall utilize joint support structures at such time as the system is upgraded if the cost to place lines underground is not reasonable for the rate payer under the rate structure set by state and federal regulation. If a situation exists where underground existing overhead utilities is desired and is technically feasible, a Local Improvement District or some other financial arrangement will be used to have the beneficiaries bear the cost, rather than the general rate payer.
- policy 9A-4.3 **Design -** Provisions for future undergrounding of other utilities should be made in the design of initial utility undergrounding projects.



# Comprehensive Plan 2025-2045

9: Utilities

### Preface

- 1 Contents
- 2 Land Use
- 3 Rural
- 4 Natural Resource Lands
- 5 Environment
- 6 Shoreline
- 7 Housing
- 8 Transportation
- 9 Utilities
- 10 Capital Facilities
- 11 Economic

  Development
- 12 Climate and Resiliency
- 13 Implementation

Appendices

250

### **Energy Conservation**

Goal 9A-5 Encourage conservation of energy resources, including the reduction of energy consumption in county facilities by prioritizing the use of renewable energy sources and energy-efficient technologies.



- policy 9A-5.1 Generating energy from non-renewable resources such as natural gas, should be phased out where possible, and the county shall prioritize the transition to renewable energy sources in both new and existing buildings.
- policy 9A-5.2 Energy conservation should conserve energy resources, reduce air pollution, and delay the need for additional electrical power generating facilities. This may be achieved through methods including, but not limited to: education of the public; insulation and weatherization as specified by building codes; and use of renewable energy, conservation, and efficient technologies and practices.. The county should conduct culturally responsive public outreach to encourage participation in energy efficiency programs, such as the Community Energy Challenge, to support these efforts.
- policy 9A-5.3 Encourage Residential, commercial, and industrial development to use energy-efficient, cost-effective, and environmentally sensitive technologies and resources in new construction and retrofits, including prioritizing lower-carbon building materials to reduce embodied carbon.
- policy 9A-5.4 The County shall support the prioritization of the use of renewable, low-carbon energy resources, net-zero greenhouse gas emission features in the design, construction, and retrofit of new and existing developments (i.e., residential and commercial structures), such as through programs like C-PACER that provide accessible financing for clean energy projects and Home Repair and Weatherization Programs.
- policy 9A-5.5 Encourage commercial and industrial facilities to support the transition to low-carbon systems, including incorporation of co-generation systems whenever possible In parallel, support the transition of high-carbon emitting sectors, including oil refining and industrial gas manufacturing, to low-carbon processes or industries.



9: Utilities

### Preface

- 1 Contents
- 2 Land Use
- 3 Rural
- 4 Natural Resource Lands
- 5 Environment
- 6 Shoreline
- 7 Housing
- 8 Transportation
- 9 Utilities
- 10 Capital Facilities
- 11 Economic

  Development
- 12 Climate and Resiliency
- 13 Implementation

Appendices

251

policy 9A-5.6	The maximization of renewable energy sources shall be encouraged for the
	supply of electricity and heat for new and existing buildings and the preservation
	and weatherization of housing shall be prioritized, particularly in high-density and
	overburdened communities, to enhance energy resiliency and equity.

policy 9A-5.7 The county shall work with builders and developers to integrate renewable and energy efficiency resources into building and site design, such as through incentive programs, green building certification programs, and C-PACER financing programs.

### **Solid Waste Management**

- Goal 9A-6 Promote effective solid waste management through waste reduction and recycling initiatives.
- policy 9A-6.1 The county shall endeavor to reduce per capita waste production by changing consumer and industrial practices.
- policy 9A-6.2 Maintain countywide recycling program.
- policy 9A-6.3 Divert food waste from landfill to compost or anaerobic digestion.

## **Sanitary Sewer**

- Goal 9A-7 Encourage public sewer services in Urban Growth Areas and limit them in the rural area.
- policy 9A-7.1 Community-, and other innovative sewage treatment systems in Conservation and Reserve Development (CaRD) land developments and limited areas of more intensive rural developments (LAMIRDS) or to address rural public health problems should be considered on a case by case basis.

### Water

## Countywide Planning Policies Regarding Water

All growth outside the urban growth boundary shall be rural in nature as defined in the Rural Element, not requiring urban government services except in those limited



9: Utilities

Goals and Policies
 Goals and Policies
 Goals
 G

#### Preface

- 1 Contents
- 2 Land Use
- 3 Rural
- 4 Natural Resource Lands
- 5 Environment
- 6 Shoreline
- 7 Housing
- 8 Transportation
- 9 Utilities
- 10 Capital Facilities
- 11 Economic

  Development
- 12 Climate and Resiliency
- 13 Implementation

Appendices

252

circumstances shown to be necessary to the satisfaction of both the County and the affected city [where applicable] to protect basic public health, safety and the environment, and when such services are financially supportable at rural densities and do not permit urban development. (CPP 1.8)

Because of the 2001 Instream Flow Rule, Skagit County would support extension of piped water to certain areas to support rural-level development where access to groundwater via exempt wells is unavailable.

## Comprehensive Plan Policies Regarding Water

This Comprehensive Plan recognizes that the need for the provision of piped water in rural areas may occur under limited circumstances such as: the transmission pipeline routing between Urban Growth Areas; where existing developments are providing rural public water service and fire protection in accordance with the CWSP; where groundwater does not meet Safe Drinking Water Act and State Health Department criteria for potable water use; where water quantity issues related to actual yield or where groundwater withdrawal will cause a conflict with the 2001 Rule related to instream flows; and properties that are rural in nature and density and are adjacent to a piped water system.

The provision of piped water service in rural areas should support the combined objectives of the GMA, the CWSP, individual Water System Plans, and state law.

- Goal 9A-8 Influence the development and use of the water resources of Skagit County in a manner that is consistent with the Countywide Planning Policies and the Comprehensive Plan.
- policy 9A-8.1 Cooperation with water districts and other water providers shall be extended to support them in their responsibility to provide a reliable service to assure an adequate quality and quantity of potable water and high quality water supply within their service areas.
- policy 9A-8.2 Water supply infrastructure expansion shall be designed to meet local needs and urban or rural levels of service standards,-and comply with this Comprehensive Plan's land use densities.
  - (a) Urban Water Service shall mean service provided by a water system(s) that has been designed to provide service throughout the designated urban growth area. The water service shall be designed to meet the water supply



9: Utilities

Goals and Policies
 Goals and Policies
 Goals
 G

#### Preface

- 1 Contents
- 2 Land Use
- 3 Rural
- 4 Natural Resource Lands
- 5 Environment
- 6 Shoreline
- 7 Housing
- 8 Transportation
- 9 Utilities
- 10 Capital Facilities
- 11 Economic

  Development
- 12 Climate and Resiliency
- 13 Implementation

Appendices

253

needs of the residential, commercial, industrial, and other water needs as defined by the Skagit County or City Comprehensive Plan, the Coordinated Water System Plan, and the designated water utility's Water System Plan.

- (i) The Utility's Water System Plan shall document a plan to meet urban water service using the design criteria outlined in Section 4 and on Table 4-1 of the Coordinated Water System Plan and in accordance with the schedule required by this Comprehensive Plan.
- (b) Rural Water Service shall mean water service provided by an individual well, a stand alone public water system, or extension of a water system from within an urban growth area that is designed to provide rural water service. The water service shall be designed to meet the rural water supply needs of the rural area users as defined by this Comprehensive Plan, the Coordinated Water System Plan, any designated water purveyor's Water System Plan (where applicable), and the criteria established for the water service in Section 4 and on Table 4-1 of the Coordinated Water System Plan and applicable state law.
  - (i) The design shall be guided by the projected rural area water supply and fire protection associated with the requirements of this Comprehensive Plan, and based on the physical or hydraulic capacity requirements as outlined in the Coordinated Water System Plan and the designated water utility's water system plan.
  - (ii) Pursuant to RCW 19.27.097 and RCW 58.17.110, Skagit County cannot legally issue a permit for a building requiring potable water or approve subdivision applications unless the applicant has demonstrated a lawful and adequate water supply. See Rural Element policy 3A-2.2.
- policy 9A-8.3 Interlocal agreements shall be developed with the cities, towns, and water suppliers in the coordination of water service to urban growth areas.
  - (a) The Skagit County Public Utility District #1, the cities, the Swinomish Tribal Community, and the County shall meet and enter into an interlocal agreement that provides for an increasing local and/or tribal government



9: Utilities

Goals and Policies
 Goals and Policies
 Goals
 G

#### Preface

- 1 Contents
- 2 Land Use
- 3 Rural
- 4 Natural Resource Lands
- 5 Environment
- 6 Shoreline
- 7 Housing
- 8 Transportation
- 9 Utilities
- 10 Capital Facilities
- 11 Economic

  Development
- 12 Climate and Resiliency
- 13 Implementation

**Appendices** 

254

role in the provision of public water within their designated jurisdictional urban growth areas.

policy 9A-8.4 Water supply development and service shall be consistent with all related plans, including but not limited to, the Coordinated Water Systems Plan, the Anacortes-Fidalgo Island Coordinated Water System Plan, this Comprehensive Plan, and related purveyor plans as they are developed.

policy 9A-8.5 New capital facilities for water-system compliance with state and federal safedrinking-water rules, and water treatment standards shall be based on rural area densities and a level of service that is consistent with the existing character of the environment.

policy 9A-8.6 Skagit County shall enforce all county, state and federal laws regarding potable water, well head protection and the installation of water systems.

policy 9A-8.7 Connection to a public water system should be encouraged in those areas affected by the Skagit River Basin Instream Resources Protection Program Rule (WAC 173-503) or other low flow areas.

policy 9A-8.8 Limitations on uses and densities should be maintained within areas affected by the Skagit River Basin Instream Resources Protection Program Rule (WAC 173-503) and any other designated low flow stream corridors where necessary to limit individual wells and protect base flows.

policy 9A-8.9 The Coordinated Water Systems Plan should be reviewed to ensure consistency with the adopted Comprehensive Plan.

policy 9A-8.10 Water conservation measures shall be incorporated into water supply development and service plans as a method of addressing future water needs.

#### **Stormwater**

Goal 9B Protect and enhance natural hydrologic features and functions by: maintaining water quality and fish and wildlife habitat; incorporating natural drainage patterns into measures to protect the public from health and safety hazards and property damage; maintaining a



9: Utilities

#### Preface

- 1 Contents
- 2 Land Use
- 3 Rural
- 4 Natural Resource Lands
- 5 Environment
- 6 Shoreline
- 7 Housing
- 8 Transportation
- 9 Utilities
- 10 Capital Facilities
- 11 Economic

  Development
- 12 Climate and Resiliency
- 13 Implementation

Appendices

255

sustainable groundwater discharge/recharge budget; and by promoting beneficial uses as well as water resource education and planning efforts.

#### **Risk Avoidance**

- Goal 9B-1 Reduce risks to public health and safety and the loss of, or damage to public and private property.
- policy 9B-1.1 **Solutions:** Nonstructural storm water measures should be preferred over structural measures.
- policy 9B-1.2 **Priority:** Protection of existing development should take preference over the protection of undeveloped lands.
- policy 9B-1.3 **Planning**: Strategies for surface water management should balance engineering, economic, environmental and social factors in relationship to stated comprehensive planning goals and policies.
- policy 9B-1.4 **Community Awareness**: The county shall promote community awareness of the importance of water quality and flood hazard protection through education and outreach in conjunction with planning for water programs.
- policy 9B-1.5 **Stormwater Management Program Plan**: The County shall continue to implement its stormwater management program and required compliance reports.
- policy 9B-1.6 **Structural Flood Protection:** Dikes, levees, and other structural flood protection facilities should be designed to allow fish passage, protect flows in riparian zones, and complement or enhance the surrounding landscape.
- policy 9B-1.7 **Habitat:** Flood protection measures should not result in a long-term net loss of-, or damage to, fish and wildlife resources, and wherever possible, should result in increased diversity of habitat.
- policy 9B-1.8 **Natural Drainage**: Natural drainage shall be preferred over the use of pipelines or enclosed detention systems, where possible.
- policy 9B-1.9 **Best Management Practices:** Storm water runoff from impervious surfaces should be treated by utilizing best management practices (treatment BMPs) before the storm water is allowed to enter the natural drainage system, infiltrate



9: Utilitie:

#### Preface

- 1 Contents
- 2 Land Use
- 3 Rural
- 4 Natural Resource Lands
- 5 Environment
- 6 Shoreline
- 7 Housing
- 8 Transportation
- 9 Utilities
- 10 Capital Facilities
- 11 Economic

  Development
- 12 Climate and Resiliency
- 13 Implementation

Appendices

256

into the ground or enter Puget Sound. Examples of treatment BMPs are, but not limited to: detention ponds, oil/water separators, biofiltration swales and constructed wetlands.

- policy 9B-1.10 **Coordination of Regulations:** The county shall work with other jurisdictions and agencies toward standardization and monitoring of regulations that affect storm water management.
- policy 9B-1.11 Participate in and develop an integrated strategic investment plan in partnership with Skagit tribes and diking/drainage districts to holistically address sea level rise, habitat enhancement, and farmland preservation on the Skagit/Samish Delta downstream of the Wild & Scenic portion of the Skagit River.



## Comprehensive Plan

2025-2045

10: Capital Facilities

♦ Introduction ♦

#### Preface

- 1 Contents
- 2 Land Use
- 3 Rural
- 4 Natural Resource Lands
- 5 Environment
- 6 Shoreline
- 7 Housing
- 8 Transportation
- 9 Utilities
- 10 Capital Facilities
- 11 Economic

  Development
- 12 Climate and Resiliency
- 13 Implementation

Appendices

257

## 10 Capital Facilities

Introduction	25
Definition of "Capital Facility"	258
Why plan for capital facilities?	259
How do we use the CFP?	26
In land use planning	
In budgeting In determining needs for new capital facilities	
Planning Period & Update Frequency	26
Capital Facilities Financing	262
Facility Capacity	262
Non-County Capital Facilities	263
Concurrency	263
Impact fees and REET	264
Capital Facilities Planning Process	264
How is the CFP developed?	26
GMA Mandate	26
Goals and Policies	268
Capital Facilities	268
Capital Facility Needs	268
Financial Feasibility	272
Citizen Involvement	27

### Introduction

This element, along with the County's rolling six-year Capital Facilities Plan, constitutes the Comprehensive Plan's Capital Facilities Plan Element for capital facility development, maintenance, and financing. This element implements Goal 12 of the Washington State Growth



10: Capital Facilities

♥ Definition of "Capital Facility" ♥

#### Preface

- 1 Contents
- 2 Land Use
- 3 Rural
- 4 Natural Resource Lands
- 5 Environment
- 6 Shoreline
- 7 Housing
- 8 Transportation
- 9 Utilities
- 10 Capital Facilities
- 11 Economic

  Development
- 12 Climate and Resiliency
- 13 Implementation

**Appendices** 

258

Management Act ("GMA"), which provides that the County must "[e]nsure that those public facilities and services necessary to support development shall be adequate to serve the development at the time the development is available for occupancy and use without decreasing current service levels below locally established minimum standards."<sup>1</sup>

The GMA specifically requires that the county's Comprehensive Plan include a Capital Facilities Plan Element consisting of the following:<sup>2</sup>

- (a) An inventory of existing capital facilities owned by public entities, including green infrastructure, showing the locations and capacities of the capital facilities;
- (b) a forecast of the future needs for such capital facilities;
- (c) the proposed locations and capacities of expanded or new capital facilities;
- (d) at least a six-year plan that will finance such capital facilities within projected funding capacities and clearly identifies sources of public money for such purposes; and
- (e) a requirement to reassess the land use element if probable funding falls short of meeting existing needs and to ensure that the land use element, capital facilities plan element, and financing plan within the capital facilities plan element are coordinated and consistent. Park and recreation facilities shall be included in the capital facilities plan element.

Skagit County addresses these requirements in two ways—through policies and Level of Service (LOS) standards in the Skagit County Comprehensive Plan, and through the biennially updated Capital Facilities Plan (CFP). The Capital Facilities Plan is divided into county and non-county facilities and then grouped by type of facility within each division. Each grouping includes an inventory, forecast of future needs over the 20-year planning period, and financing plan for projects within the next six years. Skagit County has included all of the required components of the Capital Facilities Plan element into this document.

## Definition of "Capital Facility"

Although GMA does not specifically define the term "capital facility," the Growth Management Hearings Board has held that a CFP must include at least the following publicly owned facilities, some of which may be included in other elements:<sup>3</sup>

• streets, roads, highways, and sidewalks



### Comprehensive Plan

2025-2045

10: Capital Facilitie

♦ Why plan for capital facilities?

#### Preface

- 1 Contents
- 2 Land Use
- 3 Rural
- 4 Natural Resource Lands
- 5 Environment
- 6 Shoreline
- 7 Housing
- 8 Transportation
- 9 Utilities
- 10 Capital Facilities
- 11 Economic

  Development
- 12 Climate and Resiliency
- 13 Implementation

**Appendices** 

259

- street and road lighting systems
- traffic signals
- domestic water systems
- storm and sanitary sewer systems
- parks and recreation facilities
- schools

In addition, the capital facilities element must incorporate planning for "public services," which include:<sup>4</sup>

- fire protection and suppression
- law enforcement
- public health
- education
- recreation
- environmental protection
- "other governmental services"

Skagit County condenses this into a single definition of "capital facility" which is found in policy 10A-1.1.

Since the County's Transportation Element includes an inventory and the six-year Transportation Improvement Program (TIP) includes a financing plan, both are incorporated by reference, rand therefore, roads and non-motorized transportation projects referenced in those plans do not need to be listed in the text of this CFP. Accordingly, trail projects other than those contained wholly within a park must be included in the TIP.

## Why plan for capital facilities?

The Government Finance Officers' Association identifies four major purposes of a capital facilities plan:



10: Capital Facilities

♦ Why plan for capital facilities?

#### Preface

- 1 Contents
- 2 Land Use
- 3 Rural
- 4 Natural Resource Lands
- 5 Environment
- 6 Shoreline
- 7 Housing
- 8 Transportation
- 9 Utilities
- 10 Capital Facilities
- 11 Economic

  Development
- 12 Climate and Resiliency
- 13 Implementation

Appendices

260

- Create a formal mechanism for decision-making. A basic function of the CFP is to provide a framework for decision makers. Decisions about what to buy, when to buy it and how to pay for it can all be answered by a comprehensive CFP.
- **Provide a link to long-range plans.** The CFP can guide the implementation of the community's comprehensive plan, sub area plans, and strategies.
- Serve as an important management tool. A major organizational purpose is served by the CFP. It provides a mechanism to help prioritize capital projects and match projects with existing funding options.
- Function as a reporting document. A CFP communicates to citizens, businesses, and other interested parties the government's capital priorities and plans for implementing capital projects.

There are numerous benefits of capital facilities planning, including:

- Focused attention on community goals, needs, and financial capability. It encourages decision makers and the public to connect future plans and the actions needed to achieve them.
- Building public consensus for projects and improves community awareness. The process elevates public awareness of the needs and financial resources of the community.
- Improved inter/intra governmental cooperation. A CFP enhances coordination between departments and agencies thereby reducing conflicts and overlapping projects.
- Assistance in ensuring financial stability. Capital projects are prioritized and scheduled to fit within expected funding levels, thereby limiting the need for dramatic tax increases or unanticipated bond issues in any one year.

Planning for capital facilities enables Skagit County to:

- Demonstrate facility needs through adopted level of service standards.
- Anticipate capital improvement needs and plan for their costs.
- Integrate community capital facility wants/needs into the annual budget process.
- Monitor growth and manage development.
- Qualify for revenue sources such as federal and state grants and loans, real estate excise taxes and impact fees. This level of planning also enables the county to receive a better rating on bond issues.



10: Capital Facilities

♦ How do we use the CFP?♥

#### Preface

- 1 Contents
- 2 Land Use
- 3 Rural
- 4 Natural Resource Lands
- 5 Environment
- 6 Shoreline
- 7 Housing
- 8 Transportation
- 9 Utilities
- 10 Capital Facilities
- 11 Economic

  Development
- 12 Climate and Resiliency
- 13 Implementation

**Appendices** 

261

Skagit County is responsible for capital facilities and service levels related to:

- **Public works**: County roads/ferry (transportation), surface water management and solid waste disposal
- Justice: sheriff and jail facilities, youth & family services and superior and district courts
- General government: administration buildings and maintenance facilities
- Community services: parks and recreation facilities, County fairgrounds and senior services centers

### How do we use the CFP?

### In land use planning

A comprehensive plan should balance the relationship between the demand for services triggered by new development and the financing required to pay for capital facilities to assure that the land use commitment made in the plan can be sustained financially over time. The plan can achieve this balance by:

- Adjusting the amount, location, or timing of the land development (demand side);
- Adjusting the amount of public facilities and services or the level of service (LOS) provided by those facilities and services (supply side); or by
- Adjusting the amount of financing available.

Since these actions are interrelated, balancing between them can become complex.

### In budgeting

Capital facility planning often requires multi-year commitments of financial resources. Financing for some projects assumes receipt of outside grants or voter-approved bonds. If grants or bonds fail to materialize, projects included in the plan may be delayed or removed. The CFP is a planning document, not a budget for expenditures, nor a guarantee that the projects will be implemented.

### In determining needs for new capital facilities

The process to determine need for new capital facilities is rather straightforward. Some facility needs are easy to determine as they are based on the principle of maintaining or meeting



10: Capital Facilities

♥ Planning Period & Update Frequency ♥

#### Preface

- 1 Contents
- 2 Land Use
- 3 Rural
- 4 Natural Resource Lands
- 5 Environment
- 6 Shoreline
- 7 Housing
- 8 Transportation
- 9 Utilities
- 10 Capital Facilities
- 11 Economic

  Development
- 12 Climate and Resiliency
- 13 Implementation

**Appendices** 

262

technically derived Levels of Service (LOS) standards. LOS standards are established by a technical based measure, e.g. water flow levels to serve a certain population or park space needed per one thousand citizens. Capital facility needs are also derived from special plans and strategies developed for a special purpose.

## Planning Period & Update Frequency

Regularly updated capital facilities plans support implementation of the 20-year goals of the Comprehensive Plan. GMA requires at least a six-year plan for capital facility financing.<sup>5</sup>

WAC 365-196-415(2)(a)(iv) recommends a jurisdiction "periodically" review and update its inventory. Skagit County includes both its inventory and financing plan in its six-year CFP, which is updated biennially.

### Capital Facilities Budgeting and Financing

The six-year CFP is fully funded, meaning that the cost of all identified facility improvements is matched to realistic funding sources based on an analysis of available funding capacity and financial resources. However, capital facility planning often requires multi-year commitments of financial resources. The CFP assumes receipt of outside grants and voter approved bonds. If grants or bonds are not forthcoming projects included in the plan may be delayed or removed. The 20-year CFP provides a broader view of available funds in the longer-term. The CFP is a planning document; not a budget for expenditures, nor a guarantee that the projects will be implemented.

### **Facility Capacity**

A CFP provides public facility capacity to meet current demand based on capacity assumptions and population trends. Capacity assumptions are often called levels of service (LOS) and can be established by applying national standards, regional averages, or service-level assessments for a particular facility or service.

Levels of service are measures of the amount of public facilities that are provided to the community (e.g., number of jail beds). Levels of service may also measure the performance or completeness of public facilities (e.g., roads, walkways, and bikeways). Typically, measures of



10: Capital Facilities

Sudgeting and Financing

#### Preface

- 1 Contents
- 2 Land Use
- 3 Rural
- 4 Natural Resource Lands
- 5 Environment
- 6 Shoreline
- 7 Housing
- 8 Transportation
- 9 Utilities
- 10 Capital Facilities
- 11 Economic

  Development
- 12 Climate and Resiliency
- 13 Implementation

**Appendices** 

levels of service are expressed as ratios of facility capacity to demand (i.e., actual or potential users) or percent of network completeness.

No standard formula or methodology is used, as the considerations for assessing needed parks and recreation facilities, for example, is entirely different than that used for assessing road, walkway, and bikeway-improvement priorities. Therefore, the Capital Facilities Plan predicts the demand for various facilities based on capacity assumptions unique to each type of facility. Such assumptions are stated in the Capacity Analysis for each type of facility, or the documentation in support of the analysis is cited where appropriate.

### Non-County Capital Facilities

The County's primary responsibility is to ensure that adequate facilities and services are, or will be in place, to support forecasted growth. This includes County owned and operated facilities as well as those of other providers. Within the unincorporated area, the County is primarily responsible for facilities and services supporting community activities, law and justice, solid waste, surface water management, and transportation. Water supply, fire and emergency medical service, schools, sanitary sewer collection and treatment, diking and drainage, transit, and port services are the responsibility of other providers outside of the ownership and management of Skagit County. However, the GMA requires the County to coordinate with these other facility providers' plans and to recognize them within the Comprehensive Plan.

Although Skagit County is not responsible for providing planning and land use regulation services within the incorporated portions of the municipal UGAs, the County must ensure that public facilities and services are available, adequate, and concurrent with development within non-municipal UGAs and the unincorporated portions of municipal UGAs prior to annexation. The Framework Agreement between the County and the cities and towns requires that those jurisdictions plan and implement capital facilities improvements adequate to accommodate growth within their respective UGAs so that concurrency with adopted levels of service is maintained. The County also has the ability to adjust LOS standards in UGAs, which may have very different growth expectations than rural areas of the County. This requirement provides for the transition of government from the County, to the cities, as intended by GMA. Skagit County solicits capital facilities plans and related information of non-County service providers in conjunction with CFP updates, and provides ongoing consultation and assistance to encourage coordination of capital facilities planning across jurisdictions.



10: Capital Facilities

Capital Facilities
Planning Process

#### Preface

- 1 Contents
- 2 Land Use
- 3 Rural
- 4 Natural Resource Lands
- 5 Environment
- 6 Shoreline
- 7 Housing
- 8 Transportation
- 9 Utilities
- 10 Capital Facilities
- 11 Economic

  Development
- 12 Climate and Resiliency
- 13 Implementation

Appendices

264

### Concurrency

Goal 12 of the GMA, also known as the concurrency goal, requires jurisdictions to "ensure that those public facilities and services necessary to support development shall be adequate to serve the development at the time the development is available for occupancy..." This goal requires a jurisdiction to adopt policies and regulations that ensure that the jurisdiction phases growth such that "adequate facilities are available when the impacts of development occur." A jurisdiction's capital facilities plan element is one mechanism by which a jurisdiction complies with Goal 12.8 In particular, the financing plan that is part of the capital facilities plan element provides the assurance that those capital facilities necessary to support development are not illusory and will be both funded and available when the development occurs. Similarly, the transportation element is a mechanism by which a jurisdiction will achieve concurrency.

Skagit County Code Chapter 14.28 includes concurrency standards that development must meet and requirements for an annual concurrency assessment. A jurisdiction must achieve concurrency for only "those public facilities... necessary to support development," not all public facilities which are included in a capital facilities plan element. It is within the jurisdiction's discretion to identify which facilities are necessary to support development and must meet the concurrency requirement. The Department of Community Trade and Economic Development "recommends" that "at least domestic water systems and sanitary sewer systems be added to concurrency lists applicable within urban growth areas and that at least domestic water systems be added for lands outside urban growth areas." 10

### Impact fees and REET

State law requires the County to adopt a Capital Facilities Plan as part of its Comprehensive Plan before it can collect impact fees,<sup>11</sup> including impact fees for school districts,<sup>12</sup> and allows the County to spend impact fees and the first quarter percent of its Real Estate Excise Tax receipts (REET 1 revenue) solely on "capital projects" listed in the Capital Facilities Plan.<sup>13</sup>

## Capital Facilities Planning Process

The GMA lays out the statutory requirements for planning capital facilities to ensure that they are, or can be, available when needed to accommodate forecasted growth. This includes the regular maintenance of the inventory of existing facilities; assessment of current and future needs based on adopted LOS standards or planning assumptions; and plans (including financing)



10: Capital Facilities

♥ Capital FacilitiesPlanning Process

#### Preface

- 1 Contents
- 2 Land Use
- 3 Rural
- 4 Natural Resource Lands
- 5 Environment
- 6 Shoreline
- 7 Housing
- 8 Transportation
- 9 Utilities
- 10 Capital Facilities
- 11 Economic

  Development
- 12 Climate and Resiliency
- 13 Implementation

**Appendices** 

for meeting the needs. The specificity of the needs assessments and plans varies as inventories, needs and capacity information is more certain for the immediate future and less so for the later years of the 20-year GMA horizon. WAC 365-196-415(2)(c)(ii) recommends a jurisdiction update its six-year financing plan at least biennially.

Skagit County reviews and updates the Capital Facilities Plan periodically to reflect official population estimates and projections by the State Office of Financial Management, revisions to the Countywide Planning Policies and population allocations, and any revisions to facility-specific plans or data. The update generally coincides with the annual budget process and includes:

- Revision of population projections.
- Updating the inventory and capacities of public facilities.
- Determining facilities needs based on adopted or desired level of service standards and planning assumptions.
- Updating the costs of public facilities.
- Updating capital improvements project needs for the next six fiscal years.
- Updating the revenue forecast and analysis of financial capacity.
- Amending the CFP, and Comprehensive Plan (if necessary) including level of service standards, capital projects, and/or the financing plan sources of revenue.

### How is the CFP developed?

- Requests from departments County departments must submit any capital project the department wants to execute in the following year for inclusion in the CFP
- Requests from Outside Agencies The County solicits capital facilities plans from noncounty service providers to be included or referenced in the CFP
- Public Review and Comment The County code (SCC 14.08) outlines the process for adoption of a comprehensive plan amendment, which includes a comment period and hearing.
- Planning Commission Review & Recommendation The Planning Commission holds a hearing and makes a recommendation on adoption or modification of the draft CFP.



10: Capital Facilities

#### Preface

- 1 Contents
- 2 Land Use
- 3 Rural
- 4 Natural Resource Lands
- 5 Environment
- 6 Shoreline
- 7 Housing
- 8 Transportation
- 9 Utilities
- 10 Capital Facilities
- 11 Economic

  Development
- 12 Climate and Resiliency
- 13 Implementation

Appendices

266

 Board of Commissioners Adoption – The Board adopts the CFP during their annual opportunity to amend the Comprehensive Plan or when it adopts or amends the County budget.

### Goals and Policies

### **Capital Facilities**

Goal 10A Ensure that adequate public facilities are provided to accommodate the needs of Skagit County citizens for the next 20 years by:

- maintaining level of service standards for capital facilities;
- ensuring compatibility of development adjacent to public facilities
- providing consistency among functional plans;
- ensuring timely provision and financing of facility improvements; and
- taking advantage of revenue sources such as impact mitigation, grants, and loans.

### **Capital Facility Needs**

- Goal 10A-1 Establish the baseline for the types of capital facilities to be addressed, levels of service, needed capital improvements to achieve and maintain the standards for existing and future populations, and to repair or replace existing capital facilities
- policy 10A-1.1 "Capital facility" is any publicly owned structure, improvement, or asset (including land) that meets all of the following criteria:
  - (a) is related to providing one of the facilities or services identified above;



10: Capital Facilities

#### Preface

- 1 Contents
- 2 Land Use
- 3 Rural
- 4 Natural Resource Lands
- 5 Environment
- 6 Shoreline
- 7 Housing
- 8 Transportation
- 9 Utilities
- 10 Capital Facilities
- 11 Economic

  Development
- 12 Climate and Resiliency
- 13 Implementation

Appendices

267

- (b) exists now or may be needed during the current GMA 20-year planning period (2025 2045);14
- (c) requires the expenditure of public funds over and above annual maintenance and operational expenses; and
- (d) costs \$10,000 or more; and
- (e) has a life expectancy of 10 years or more;
- (f) but not existing vehicles and equipment, the replacement of which is programmatically funded by the County's Equipment Rental & Repair fund.
- policy 10A-1.2 **Capital Facilities Categories:** For the purpose of Skagit County's Capital Facility planning efforts to support growth and ensure facilities necessary to support growth are provided, the following categories of capital facilities are defined:
  - (a) Category A: Capital facilities owned or operated by Skagit County and subject to the requirement for concurrency including roads, Sheriff's facilities, and county-owned drainage facilities.
  - (b) Category B: Capital facilities owned or operated by federal, state, or city governments, independent districts, or private organizations and subject to the requirement for concurrency including water, fire and sewer, and drainage facilities where applicable.
  - (c) Category C: Capital facilities owned or operated by Skagit County but not subject to the requirement for concurrency including walkways, bikeways, parks and recreation, general government, fair, senior services, public safety and solid waste.
  - (d) Category D: Facilities owned or operated by Federal, State, or City governments, independent districts, or private organizations but not subject to the requirement for concurrency including schools.
- policy 10A-1.3 **Application of Standards** Based on the categories defined above, the following application of LOS standards shall be used by the county in assessing facility needs and financing:



10: Capital Facilities

#### Preface

- 1 Contents
- 2 Land Use
- 3 Rural
- 4 Natural Resource Lands
- 5 Environment
- 6 Shoreline
- 7 Housing
- 8 Transportation
- 9 Utilities
- 10 Capital Facilities
- 11 Economic

  Development
- 12 Climate and Resiliency
- 13 Implementation

Appendices

- (a) Category A facility standards shall apply to development permits issued by the County and shall be used in evaluating future capital improvement programs and budgets.
- (b) Category-B standards shall apply to development permits issued by the County but shall not apply to the County's annual budget or its Capital Improvements Program.
- (c) Category-C & D standards shall be the basis for annual reporting but not for development permit review.

policy 10A-1.4 Levels of Service (LOS): Skagit County adopts the following LOS standards.

Facility or Service	Level of Service for Rural Development	Level of Service for Urban Development
Streets/Roads	The LOS standard for County roads is C. LOS D is acceptable for all road segments that:  • have Annualized Average Daily Traffic (AADT) greater than 7,000 vehicles; and  • are NOT federally functionally classified as an 09-Local Access Road; and  • are designated as a County Freight and Goods Transportation Systems Route (FGTS).  The LOS standard for County road intersections is LOS D. Roads must be constructed consistent with latest County Roads Standards.  The Multimodal LOS (MMLOS) standard for walkway and bikeway segments on the Active Transportation Network is:  • Degree of Network Completeness (as a percent of the overall network)  The degree of Active Transportation Network completeness is a Category C MMLOS standard and the status will be published in the Annual Concurrency Report along with the data on vehicle LOS.	
Domestic Water	Rural water service provided by individual wells, community systems, or extensions of urban water systems shall be designed to meet the rural water supply needs of the rural area users consistent with the Skagit County Comprehensive Plan and the Coordinated Water System Plan for rural domestic water supply and fire protection.	Urban water service provided by a utility and designed to meet the needs of the designated service areas consistent with the Skagit County or City Comprehensive Plan, the Coordinated Water System Plan, and the designated water utility's Water System Plan shall meet the design criteria of the Coordinated Water System Plan.
Stormwater	SCC 14.36.020: rural surface water management systems constructed consistent with SCC Chapter 14.32	SCC 14.36.020: urban surface water management systems constructed consistent with SCC Chapter 14.32



#### 10: Capital Facilities

Goals and Policies
 Goals and Policies
 Goals
 G

#### Preface

- 1 Contents
- 2 Land Use
- 3 Rural
- 4 Natural Resource Lands
- 5 Environment
- 6 Shoreline
- 7 Housing
- 8 Transportation
- 9 Utilities
- 10 Capital Facilities
- 11 Economic

  Development
- 12 Climate and Resiliency
- 13 Implementation

**Appendices** 

269

Facility or Service	Level of Service for Rural Development	Level of Service for Urban Development
Wastewater	Sewer is generally prohibited in rural areas.	Except as determined by the County Health Department, urban sanitary sewer service shall only be provided in urban growth areas by cities or county-approved special districts.  SCC 14.16.215(3)(d) and BVR SAP 6A-4.2: as established in the City of Burlington Comprehensive Sewer Plan.
Fire Suppression	Facilities must maintain a WSRB public protection classification No. 8 or better, and fire flow in accordance with the CWSP Section 4, Minimum Design Standards. See also CPP 1.7.	The County must ensure that adequate fire and emergency medical service facilities are located or planned to accommodate current and future population. See also CPP 1.7.
Law Enforcement	SCC 14.28.070(1)(c)(ii):1 officer per 2000 served	SCC 14.28.070(1)(c)(i): 1 officer per 1000 or 100 acres of developed commercial or industrial
Education	Educational and facility standards in district's CFP	Educational and facility standards in district's CFP
Parks and Rec	Facilities must be provided at the following population rati	ios:
	Park Classification	LOS Standards (per 1,000 people)
	Regional Parks	11.93 acres
	Community Parks	1.12
	Neighborhood Parks	.19

- policy 10A-1.5 **Determining Public Facility Needs** Facility needs shall be determined by comparing existing facility capacity to adopted levels of service (LOS), national standards, regional averages, or assessments of a particular facility or service demand.
- policy 10A-1.6 Level of Service (LOS) Alternatives Factors in addition to LOS for calculating needs include:
  - (a) Repair, renovation, or replacement of existing facilities;
  - (b) Provision of facilities exceeding LOS;
  - (c) Use of non-capital solutions such as programs that reduce needs or substitute for facilities; reduce demands;
  - (d) Replacement of traditional LOS;



10: Capital Facilities

#### Preface

- 1 Contents
- 2 Land Use
- 3 Rural
- 4 Natural Resource Lands
- 5 Environment
- 6 Shoreline
- 7 Housing
- 8 Transportation
- 9 Utilities
- 10 Capital Facilities
- 11 Economic

  Development
- 12 Climate and Resiliency
- 13 Implementation

Appendices

270

- (e) Creation of additional capacity within existing facilities; or
- (f) Support for the provision of services at the end users' locations.
- policy 10A-1.7 **Prioritizing Improvements** Capital improvement decisions shall be based on the following criteria:
  - (a) Safety elimination of hazards;
  - (b) Efficiency reduction of operational costs;
  - (c) LOS achievement of adopted or desired standards;
  - (d) Community satisfaction of expressed desires; and
  - (e) Funding use of non-county funds.
- policy 10A-1.8 **Coordination** All facilities scheduled for construction or improvement in accordance with adopted policies shall be coordinated with any plans of the State, other local governments or junior taxing districts that may have an effect on the County's proposed capital improvement.
- policy 10A-1.9 **Review of Other Providers' Plans** The County shall acknowledge and incorporate the Capital Facilities Plans of other public facility and service providers that are consistent with this Comprehensive Plan.

#### **Financial Feasibility**

- Goal 10A-2 Provide means to balance needs with available funding.
- policy 10A-2.1 **Financial Feasibility** The estimated costs of identified capital improvements shall not exceed dependable revenue sources that are available to the County.
- policy 10A-2.2 **Financial Responsibility** Funding for capital facilities shall be from both current and future users depending upon the timing of need.
- policy 10A-2.3 **Current Needs -** Capital improvements that reduce or eliminate existing deficiencies; some or all of the replacement of obsolete or worn out facilities; and/or pay a portion of the cost of capital improvements needed by future



10: Capital Facilities

Goals and Policies
 Goals and Policies
 Goals
 G

#### Preface

- 1 Contents
- 2 Land Use
- 3 Rural
- 4 Natural Resource Lands
- 5 Environment
- 6 Shoreline
- 7 Housing
- 8 Transportation
- 9 Utilities
- 10 Capital Facilities
- 11 Economic

  Development
- 12 Climate and Resiliency
- 13 Implementation

Appendices

271

growth shall be funded by user fees, service charges, special assessments and/or taxes.

policy 10A-2.4 **Future Needs** - New growth shall pay its fair share of capital improvements cost necessary to support its demands. This may include voluntary contributions for the benefit of any capital facility, impact fees, mitigation payments, capacity fees, dedications of land, provision of public facilities, and future payments of user fees, charges for services, special assessments and taxes. These revenue sources shall not be used to pay for the portion of any public facility that reduces or eliminates existing deficiencies.

policy 10A-2.5 **Financing Policies – Enterprise Funds**. Capital improvements financed by County enterprise funds shall be financed by:

- (a) debt to be repaid by user fees and charges and/or connection or capacity fees for enterprise services;
- (b) current assets (i.e., reserves, equity or surpluses, and current revenue, including grants, loans, donations and interlocal agreements), or a combination of debt and current assets.

policy 10A-2.6 Financing Policies: Non-enterprise Funds Capital improvements financed by non-enterprise funds shall be financed from either current assets: (i.e., current revenue, fund equity and reserves), debt, private sources, or a combination thereof. Financing decisions shall include consideration for which funding source (current assets, debt, or both) will be the most cost effective; consistent with prudent asset and liability management; appropriate to the useful life of the project(s) to be financed and efficient use of the County's ability to borrow funds.

policy 10A-2.7 Funding by Referendum - If projects requiring voter approval of funding remain unfunded for more than one year after listing in the CFP, the CFP shall be revised at the next annual amendment to adjust for the lack of such revenues.

Adjustments can be made by reducing the level of service for one or more public facilities; increasing the use of other sources of revenue; decreasing the cost, and therefore the quality of some types of public facilities while retaining the quantity of the facilities that is inherent in the level of service standard; decreasing demand for and subsequent use of capital facilities; or by combining any of the above alternatives.



10: Capital Facilities

#### Preface

- 1 Contents
- 2 Land Use
- 3 Rural
- 4 Natural Resource Lands
- 5 Environment
- 6 Shoreline
- 7 Housing
- 8 Transportation
- 9 Utilities
- 10 Capital Facilities
- 11 Economic

  Development
- 12 Climate and Resiliency
- 13 Implementation

Appendices

272

policy 10A-2.8 **Uncommitted Revenue** - All development permits issued by the County, which require capital improvements that will be financed by sources of revenue which have not been approved or implemented (such as future debt requiring referenda) may be conditioned on the approval or implementation of the indicated revenue sources, or the substitution of a comparable amount of revenue from existing sources.

Available Revenue and Capital Facilities to Support Land Use - The county must finance the six-year Capital Facilities Plan within the its financial capacity. If the projected costs exceed the financial capacity the county may elect to adjust level of service standards; revise the land use element; consider other sources of revenue; or select any combination of the preceding, to achieve a balance between available revenue and capital facilities needs.

policy 10A-2.10 Alternative Resources - The county may consider alternative funding sources such as outside service contracts and joint use of capital facilities to supplement capital funding.

policy 10A-2.11 Implementation Schedule Changes - Amendments to the schedule of capital facilities may be made in conjunction with Comprehensive Plan amendments or may be concurrent with adoption of or amendment to the County budget where the Board determines that such changes are warranted, and adequate public notice is given.

policy 10A-2.12 **Project Delays** - Project implementation delays that affect concurrency provisions may only be allowed if other projects can substitute for addressing the need, or the adopted LOS can be reduced to be consistent with the shortfall.

policy 10A-2.13 **Evaluation of Buildings and Space Improvements** - The annual review of the six-year CFP should include the evaluation of buildings and space improvements needed to provide workspace for projected staffing levels.

policy 10A-2.14 **Ensuring Concurrency** - Impacts of development on capital facilities occur when development is constructed. The county may issue development permits only after it has determined that there is sufficient capacity of Category-A and Category-B public facilities to meet the LOS standards concurrent with the proposed development.



10: Capital Facilities

#### Preface

- 1 Contents
- 2 Land Use
- 3 Rural
- 4 Natural Resource Lands
- 5 Environment
- 6 Shoreline
- 7 Housing
- 8 Transportation
- 9 Utilities
- 10 Capital Facilities
- 11 Economic

  Development
- 12 Climate and Resiliency
- 13 Implementation

Appendices

273

policy 10A-2.15 Concurrency Determination - Concurrency of public facilities for new development may be determined only if the facilities and services are, or will be, in place, at the time of development, or if the conditions of the permit are that the facilities or services will be in place, or the County has a binding commitment for the cost of the facility or service.

policy 10A-2.16 Capital Facilities and Concurrency in Municipal UGAs — The County plans in partnership with cities on Municipal UGAs, and the Cities must plan and demonstrate the capability of providing services in the future. Until Municipal UGAs are annexed, urban development is not allowed. Capital facility requirements and concurrency within municipal Urban Growth Areas that allow urban development shall be governed by the Capital Facilities Plan and concurrency requirements of the respective municipality.

policy 10A-2.17 Capital Facilities and Concurrency in Non-municipal UGAs — Capital facility requirements and concurrency within county-governed, non-municipal UGAs shall be developed for the specific urban growth area using a combination of county- and non-county-provided services at adopted urban levels of service appropriate to the planned urban development.

policy 10A-2.18 Land Use Compatibility of Category-A and Category-C Capital Facilities - Public capital facility improvements should be consistent with the adopted land use map and the goals and policies of other elements of this Comprehensive Plan.

policy 10A-2.19 **Other Capital Facilities Plans** - For informational and coordinating purposes the capital facilities plans of cities and special purpose districts, including water purveyors, fire districts, port districts, public utility districts, and others as appropriate are resources for county planning.

#### **Citizen Involvement**

Goal 10A-3 Ensure that capital facility planning involves citizens.

policy 10A-3.1 **Public Participation in Capital Facility Proposals** – A public process that informs, notifies and encourages participation in formulating significant capital facility proposals shall be part of the on-going comprehensive plan amendment or budget processes.



10: Capital Facilities

#### Preface

- 1 Contents
- 2 Land Use
- 3 Rural
- 4 Natural Resource Lands
- 5 Environment
- 6 Shoreline
- 7 Housing
- 8 Transportation
- 9 Utilities
- 10 Capital Facilities
- 11 Economic

  Development
- 12 Climate and Resiliency
- 13 Implementation

**Appendices** 

## policy 10A-3.2 **Capital Facilities Financing** - Citizens shall have the opportunity to participate in and comment on proposed capital facilities financing.

- <sup>1</sup> RCW 36.70A.020(12).
- <sup>2</sup> RCW 36.70A.070(3).
- "Public facilities" are defined by RCW 36.70A.030(12). See also WAC 365-196-415.
- <sup>4</sup> "Public services" are defined by RCW 36.70A.030(13).
- A capital facilities element that only forecasts future needs and proposed locations and capacities of new capital facilities on a 6-year projection does not comply with the GMA requirement that such a forecast be done on a 20-year cycle. Cotton v. Jefferson County 98-2-0017 (Amended FDO, 4-5-99).
- <sup>6</sup> RCW 36.70A.020(12).
- 7 WAC 365-195-070(3).
- See e.g., Taxpayers for Responsible Government v. City of Oak Harbor, WWGMHB 96-2-0002 (Final Decision and Order, July 16, 1996); McVittie v. Snohomish County, CPSGMHB 99-3-0016c (Final Decision and Order, Feb. 9, 2000).
- <sup>9</sup> Id. See also Oak Harbor, 96-2-0002 (FDO) (quoting RCW 36.70A.020(12)).
- WAC 365-195-070(3). See also Sedro-Woolley v. Skagit County, WWGMHB 03-2-0013c (Final Decision and Order, June 18, 2004) (finding County's failure to make adequate provision for sewer and water prior to urban development in the UGA did not comply with GMA).
- <sup>11</sup> RCW 82.02.050(4).
- <sup>12</sup> RCW 82.02.050(4), last line.
- See spending limitation at RCW 82.46.010(2)(b) and definition of "capital project" at RCW 82.46.010(6). Recent legislation also allows the County to spend limited REET 1 revenue on operations and maintenance through 2016. RCW 82.46.010(7).
- Only the financing plans for fulfilling those needs may be limited to the next six years.



## Comprehensive Plan

2025-2045

11: Economic Development

#### Preface

- 1 Contents
- 2 Land Use
- 3 Rural
- 4 Natural Resource Lands
- 5 Environment
- 6 Shoreline
- 7 Housing
- 8 Transportation
- 9 Utilities
- 10 Capital Facilities
- 11 Economic

  Development
- 12 Climate and Resiliency
- 13 Implementation

Appendices

275

## 11 Economic Development

Introduction	278
Demographic Profile	279
Trends	282
Employment	283
Agriculture	285
Forestry and Fishing	285
Commercial and Industrial Activity	286
Infrastructure	287
Strengths, Weaknesses, Opportunities and Threats	287
County Strengths	287
County Weaknesses	288
External Opportunities	288
External Threats	289
Development Strategy	280
Development of deepy	203
GMA Mandate	
	290
GMA Mandate	290 292
GMA Mandate	<b>29</b> 0 <b>292</b> 292
GMA Mandate  Goals and Policies  Employment	290292292
GMA Mandate  Goals and Policies  Employment  Industry.	290292292
GMA Mandate  Goals and Policies  Employment  Industry  Living Wage Jobs	290292292292292
GMA Mandate  Goals and Policies  Employment	290292292292293
GMA Mandate  Goals and Policies  Employment	290292292292293293
GMA Mandate  Goals and Policies  Employment	290292292292293293294
GMA Mandate  Goals and Policies	290292292293294294294
GMA Mandate  Goals and Policies	290292292293293294294294
GMA Mandate  Goals and Policies	290292292293294294294294294



11: Economic Development

♦ Introduction ♦

#### Preface

- 1 Contents
- 2 Land Use
- 3 Rural
- 4 Natural Resource Lands
- 5 Environment
- 6 Shoreline
- 7 Housing
- 8 Transportation
- 9 Utilities
- 10 Capital Facilities
- 11 Economic

  Development
- 12 Climate and Resiliency
- 13 Implementation

Appendices

276

Marine Industry	295
Upper Skagit Valley	295
Visitor Services	296
Destination	296
Visitor Opportunities	296
Tourism Attraction	296
Human Services	297
Service Support	297
Human Service Opportunities	297
Access to Services	297
Facilities	297
Conservation and Economic Development	298
Quality of Life	298
Transportation and Economic Development	298
Transportation Improvements	298
Infrastructure	298
Marine Economy	298
Ports	299
Business and Investment Climate	299
Public-Private Partnerships	299
Public Investment	299
Anticipate Change	300
Intergovernmental Coordination	300
Fiscal Impact	300

### Introduction

This Element includes a summary of analysis and strategies that support the goals and policies in the Economic Development Element. This introduction fulfills the County's obligations under the GMA to include an economic development element in the Comprehensive Plan.

The Economic Development Element of the Skagit County Comprehensive Plan is a companion to the *Comprehensive Economic Development Strategy (CEDS)* that is maintained by the Skagit



### Comprehensive Plan 2025-2045

Profile♥

#### Preface

- 1 Contents
- 2 Land Use
- 3 Rural
- 4 Natural Resource Lands
- 5 Environment
- 6 Shoreline
- 7 Housing
- 8 Transportation
- 9 Utilities
- 10 Capital Facilities
- 11 Economic Development
- 12 Climate and Resiliency
- 13 Implementation

**Appendices** 

Council of Governments (SCOG). The Council is a regional government body charged with a number of activities including the coordination of local economic analysis and planning. The Comprehensive Economic Development Strategy is updated periodically by the Skagit Council of Governments in partnership with the Economic Development Association of Skagit County to address requirement of the Growth Management Act (GMA) and the U.S. Economic Development Administration. The Community Economic Development Strategy provides information on trends, needs, problems and opportunities, and identifies strategies for implementing the goals in this Element.

The SCOG Board of Directors adopted the revised CEDS at their meeting in December 2024. Visit the SCOG website to review the adopted 2024 Comprehensive Plan Economic Development Strategy and the 2024 Landscape Assessment and Data Profile.

## Demographic Profile

Skagit County has seen steady growth in population over the past three decades with the population growing by 52,000 since 1990, mostly driven by in-migration. Urban areas grew faster than rural areas; Burlington grew the fastest while Mount Vernon accounted for the highest share of countywide growth since 2000. Skagit County's population growth was mostly in line with the Countywide Planning Policies (CPP) projections for 2036. According to the Washington State Office of Financial Management's (OFM) most recent projections, the county is projected to accommodate an additional 28,800 residents by 2045 – a growth rate of 0.9% per year on average for the next two decades<sup>11</sup>. Since 1990, total housing units in Skagit County have increased by over 23,000 units, with approximately 16,600 of these, or 71%, single family homes - versus 57% in the Puget Sound region. The overall mix of housing unit types in the county has remained mostly stable over time, with single family homes accounting for 73% of the housing supply in 1990 and 72% in 2023, again higher than the region, state, and neighboring counties. Housing production in Skagit County has slowed down in the past decade, and the overall availability of housing has not kept pace with growth in the number of households<sup>12</sup>.

<sup>&</sup>lt;sup>11</sup> OFM Growth Management Act County projections, Medium Scenario, 2022. Among the OFM projections, the Medium scenario is considered the most likely future.

<sup>&</sup>lt;sup>12</sup> SCOG Comprehensive Economic Development Strategy, 2024.



## Comprehensive Plan

2025-2045

11: Economic Developmen

♥ Trends

#### Preface

- 1 Contents
- 2 Land Use
- 3 Rural
- 4 Natural Resource Lands
- 5 Environment
- 6 Shoreline
- 7 Housing
- 8 Transportation
- 9 Utilities
- 10 Capital Facilities
- 11 Economic

  Development
- 12 Climate and Resiliency
- 13 Implementation

Appendices

278

## Trends

### Employment and Industry

Overall employment within Skagit County has experienced incremental growth since 1990. Roughly 21,000 new jobs have been created in the county between 1990 and 2022, of which 63%



11: Economic

♥ Trends

#### Preface

- 1 Contents
- 2 Land Use
- 3 Rural
- 4 Natural Resource Lands
- 5 Environment
- 6 Shoreline
- 7 Housing
- 8 Transportation
- 9 Utilities
- 10 Capital Facilities
- 11 Economic

  Development
- 12 Climate and Resiliency
- 13 Implementation

**Appendices** 

279

have been added in the 1990s, which was the fastest growth decade for jobs during this period. Job growth slowed significantly after 2000 and the county lost roughly 3,600 jobs between 2008 and 2011, coinciding with the Great Recession. While job growth picked up after that, the county had another period of job loss during the COVID-19 pandemic and lost an additional 3,800 jobs in 2020<sup>13</sup>.

In 2022, the retail, finance, insurance, real estate, and services (FIRES) and health care sectors made up more than half (55%) of the covered employment in Skagit County. Retail, health care, manufacturing, education, government, and resources represent a higher proportion of jobs in Skagit than in the Puget Sound Region and Washington state. In contrast, Skagit has a smaller proportion of jobs in the FIRES and wholesale trade, construction, transportation, and utilities (WTCU) sectors.

### Agriculture

While the region is well known for agriculture, as of 2013, it is no longer the county's largest sector. In 2013, agriculture, forestry, fishing, and hunting accounted for about 4.5% of gross domestic product (GDP). <sup>14</sup> In 2007, the county's 1,215 farms (operations that produced or sold \$1,000 of products) produced crops and livestock products worth \$256 million. In 2012, this decreased to 1,074 farms with a market value of \$272 million. Historically, the county has generated 50% of the world's cabbage seed production, upwards of 85% of the nation's beet seed production, and 75% of the world's spinach seed production. More recently, the number of small farms has increased and demand for organic, locally grown food has diversified the mix of products.

Less than 2 percent of the county's farms are larger than 1,000 acres and 41 percent of the farms are categorized by the U.S. Department of Agriculture as "residential or lifestyle" farms meaning the owner's primary occupation is something other than farming. Skagit County has designated

<sup>&</sup>lt;sup>13</sup> SCOG Comprehensive Plan Economic Development Strategy, 2024

<sup>&</sup>lt;sup>14</sup> Employment Security Department. September 2015. Skagit County Profile. Available: https://fortress.wa.gov/esd/employmentdata/reports-publications/regional-reports/county-profiles/skagit-county-profile.



11: Economic

♥ Trends

#### Preface

- 1 Contents
- 2 Land Use
- 3 Rural
- 4 Natural Resource Lands
- 5 Environment
- 6 Shoreline
- 7 Housing
- 8 Transportation
- 9 Utilities
- 10 Capital Facilities
- 11 Economic

  Development
- 12 Climate and Resiliency
- 13 Implementation

Appendices

almost 90,000 acres as agricultural lands, though less than that is in full production in any given vear. 15

### Forestry and Fishing

In terms of land area, forest resources take up a large share with 315,000 acres designated as Industrial Forest Lands and another almost 39,000 acres designated as Secondary Forest Lands (lands that are harvested and also provide buffers between industrial forestry and rural residential areas). According to the Washington Regional Economic Analysis Project, forestry and fishing experienced the fifth fastest employment decline between 2002 and 2010, falling by 0.5%. This decline in the strength of the forestry sector has occurred over the last two decades with declining harvests on federal and state lands, along with other economic and market factors. While fishing is not as viable as it once was, there are Alaska fishers with home ports in Anacortes and La Conner along with boat builders, service and repair facilities.

### Commercial and Industrial Activity

The Port of Skagit, Skagit County, and the Skagit Council of Governments commissioned the Skagit County Industrial Land Study by ECONorthwest in 2014. The final report (December 2014) found an available supply of about 1,767 acres of land zoned to accommodate industrial uses, and a demand for about 525 to 1,675 acres of buildable land:

Skagit County has 1,767 buildable industrial acres. Of these, 307 acres are in tax lots that are partially vacant, and 1,461 acres are in vacant tax lots. Bayview Ridge, Anacortes, and Mount Vernon have the largest shares of buildable industrial land.

Skagit County will need between approximately 400 to 1,300 acres of land for WTCU [Wholesale, Transportation, Communications and Utilities] employment and between approximately 125 and 375 acres of manufacturing employment.

Various Skagit County governmental and economic development organizations will use the inventory to assess the future need for ready-to-build industrial land in the county, and to serve as the basis of a property search/marketing tool for economic development interests in the County.

<sup>280</sup> 



11: Economic Development

♥ Infrastructure ♥

#### Preface

- 1 Contents
- 2 Land Use
- 3 Rural
- 4 Natural Resource Lands
- 5 Environment
- 6 Shoreline
- 7 Housing
- 8 Transportation
- 9 Utilities
- 10 Capital Facilities
- 11 Economic

  Development
- 12 Climate and Resiliency
- 13 Implementation

**Appendices** 

The industrial and buildable lands inventory identifies a limited supply of large-lot industrial land to meet the needs for larger development projects in Skagit County. Given its location out of the floodplain and its proximity to transportation and other urban services, the Bayview Ridge UGA is uniquely well suited to meet that need. New employment forecasts approved by the Growth Management Act Steering Committee for county and city planning through their 2016 comprehensive plan updates place a greater emphasis on job growth than has been the case with previous adopted forecasts. One important piece of meeting those job growth projections through 2036 is having an adequate supply of commercial and industrial land, particularly in the large-lot category.

Expanding the amount of industrial land at the Bayview Ridge UGA was a key recommendation from the Envision Skagit 2060 Citizen Committee Final Recommendations report (October 2011). Those recommendations generated support for the countywide industrial lands inventory and for significant policy changes at Bayview Ridge, which downplayed future residential development in favor of a stronger focus on industrial development. Amendments to the Bayview Ridge Subarea Plan made by the County in 2013 and 2014 increased the amount of land available for development in the Bayview Ridge-Light Industrial zone by nearly 300 acres.

### Infrastructure

Skagit Public Utility District operates the County's largest water system serving an area from Conway to Alger/Lake Samish in the north/south direction and from Fidalgo Island in the west to Marblemount in the east. The cities of Burlington, Mount Vernon and Sedro-Woolley receive the majority of the PUD water. The Skagit PUD provides nine million gallons of water each day to about 65,000 people and maintains nearly 600 pipeline miles. Resource conservation and stewardship are increasing concerns and the PUD is a member of the Skagit Watershed Council actively participating in efforts to protect in-stream flows.

The Skagit County road system is made up of over 800 miles of roads and 110 bridges. The County also operates the Guemes Island Ferry. As noted in the Transportation Element Technical Appendix, there are needs to improve Cook Road; it is anticipated that existing traffic congestion along Cook Road between I-5 and Green Road will worsen with additional intersection volumes and with increased railroad crossing delays. Other improvements are proposed for non-motorized modes.



### Comprehensive Plan

2025-2045

### 11: Economic Development

Strengths,Weaknesses,Opportunities andThreats

#### Preface

- 1 Contents
- 2 Land Use
- 3 Rural
- 4 Natural Resource Lands
- 5 Environment
- 6 Shoreline
- 7 Housing
- 8 Transportation
- 9 Utilities
- 10 Capital Facilities
- 11 Economic

  Development
- 12 Climate and Resiliency
- 13 Implementation

**Appendices** 

## Strengths, Weaknesses, Opportunities and Threats

The 2024 Comprehensive Economic Development Strategy planning process included an assessment of factors that form the basis for the overall economic development strategy. This assessment produced the following conclusions in the 2024 CEDS as updated based on the 2013 CEDS Data Supplement, US Census Bureau, and State information.

### **County Strengths**

Community characteristics that make Skagit County a good place to do business or invest, as well as to live, work and recreate, also are a good basis from which to achieve the community's vision for economic development. These include:

- 1. Diverse natural resources and access to outdoor recreation contribute to high quality of life as well as economic opportunity.
- 2. A unique commitment to environmental protection supports high quality of life, access to the outdoors, and climate resiliency.
- 3. Skagit County benefits from its location in the pacific northwest dynamic growth corridor between Seattle and Vancouver B.C.
- 4. The explicit centering of equity emerging as a priority in economic development in Skagit County helps to address vulnerabilities and inequities identified during the pandemic.
- 5. Inter-jurisdictional and public-private partnerships facilitate coordination in the public service sector and delivery of services.
- 6. Skagit County offers an available workforce talent pool that supports many industrial, commercial, and institutional endeavors.
- 7. During the pandemic, quick technology shifts, such as the shift to virtual healthcare, education, and social support services, were swift and relatively effective contributing to disaster resiliency.



11: Economic Development

Strengths,
Weaknesses,
Opportunities and
Threats \$

#### Preface

- 1 Contents
- 2 Land Use
- 3 Rural
- 4 Natural Resource Lands
- 5 Environment
- 6 Shoreline
- 7 Housing
- 8 Transportation
- 9 Utilities
- 10 Capital Facilities
- 11 Economic

  Development
- 12 Climate and Resiliency
- 13 Implementation

**Appendices** 

### County Weaknesses

Local conditions may limit the extent or speed with which countywide objectives for economic development can be realized. Several weaknesses or areas of concern are noted:

- Housing is a foundational need for residents in Skagit County but decreasing housing availability and affordability combined with population growth places pressure on housing costs and security.
- 2. Lack of affordable or accessible childcare affects children, working parents, and employers causing work disruptions, missed career opportunities, and greater employee turnover.

  The childcare system in Skagit County is marked by fragmentation, inaccessibility, inequity, and underfunding, leaving many families struggling to find suitable care options.
- 3. Educational attainment, workforce development, and social issues are increasingly misaligned with employer demands for a more skilled workforce.
- 4. Critical physical infrastructure is inadequate to support the County's growth needs.

  Existing infrastructure challenges include county owned buildings and facilities in need of maintenance, connectivity gaps in transportation infrastructure, outdated technology and gaps in broadband access, and preparation of ready-to-build industrial properties.
- 5. Skagit County faces challenges in building consensus on a common course for future across diverse stakeholders.
- 6. The Latinx population was disproportionately represented in essential workforces during the COVID-19 pandemic, and therefore was overexposed to the virus.
- 7. The pandemic revealed an overwhelming need for behavioral health support, including expanded access to mental health, substance use disorder care and treatment resources, increased training for medical workers, and community education. Pandemic-related job loss, school closures, social isolation, and fear of the disease itself caused significant problems and exacerbated existing behavioral health challenges.
- 8. Wide-scale disconnection of some communities from services and programs was revealed during the pandemic, including broadband internet access, transportation, and childcare, due to barriers.
- 9. The pandemic also revealed barriers in accessing health care. Treatment systems are difficult to enter, and it can be unclear how to access resources.



## Plan

2025-2045

11: Economic Development

Strengths,
Weaknesses,
Opportunities and
Threats

#### Preface

- 1 Contents
- 2 Land Use
- 3 Rural
- 4 Natural Resource Lands
- 5 Environment
- 6 Shoreline
- 7 Housing
- 8 Transportation
- 9 Utilities
- 10 Capital Facilities
- 11 Economic

  Development
- 12 Climate and Resiliency
- 13 Implementation

**Appendices** 

10. The pandemic has intensified the challenges related to foundational needs in Skagit County, such as affordable housing, food security, employment opportunities, and childcare access. Despite efforts to support affordable and equitable housing, the availability of housing remains a pressing issue. Furthermore, the county faces additional significant challenges, including issues related to food access, community services, education, economic development, and healthcare services. Families in the region are grappling with food security concerns, unable to afford an adequate and healthy diet, which has implications for both food insecurity and childhood obesity among the population.

1.

### **External Opportunities**

The following include major characteristics of Skagit County's location and economic potential that are important in the larger region:

- 1. Climate resiliency strategies can help to proactively navigate and leverage shifts arising from climate change and promote sustainability while also mitigating negative impacts.
- 2. Leverage strategic location near Puget Sound and Pacific Rim markets to foster economic growth in local businesses that align with the needs of these markets.
- 3. Encourage redevelopment and investment in needed properties and infrastructure to better take advantage of existing opportunities and prepare for future growth.
- 4. Foster recreation, convention, and resort development to capitalize on tourism potential and stimulate economic growth.
- 5. Promote further growth of value-added natural resource businesses to optimize regional resource utilization, capitalize on clustered advantages, and build upon Skagit County's existing economy.
- 6. Cultivate a diverse economic landscape by supporting the recruitment and growth of high-tech industries, aviation industries, trade and commerce-related sectors, specialty manufacturing, and other advantageous industries in Skagit County.
- 7. Leverage cluster advantages and existing industrial firms to cultivate a dynamic and diversified economic base, enhancing the region's competitiveness and resilience.



11: Economic Development

#### Preface

- 1 Contents
- 2 Land Use
- 3 Rural
- 4 Natural Resource Lands
- 5 Environment
- 6 Shoreline
- 7 Housing
- 8 Transportation
- 9 Utilities
- 10 Capital Facilities
- 11 Economic

  Development
- 12 Climate and Resiliency
- 13 Implementation

**Appendices** 

285

#### **External Threats**

Conditions or concerns that could undermine local economic stability are identified as posing potentially significant issues for Skagit County's economic development both short and long-term:

- 1. Climate change related impacts, including risks of flooding and rising sea levels, can pose a significant threat to existing land usage and development.
- 2. Navigating the complexities of federal, state, and local regulatory requirements can pose challenges to development and economic growth.
- 3. The impact of federal endangered species listings, such as the Puget Sound Chinook Salmon, necessitates strategic planning to balance environmental conservation with economic development goals.
- 4. Managing economic stability in the face of declining public revenues, increased costs, and evolving County regional and local service delivery roles poses challenges, leading to potential constraints on public sector budgets.
- 5. Limitations on rural water rights can present obstacles to economic development initiatives, sustainable development, and utilization of water resources in rural areas.
- 6. Unemployment peaked in Skagit County at 19.6% in April 2020, leading to job losses and financial instability. Addressing issues of economic security may require improved coordination across systems to create employment opportunities, especially in isolated communities, structured financial support to undocumented workers, and reform of funding structures to ensure resources reach the community. Small businesses would benefit from budgeting assistance, legal services, and hardship waivers to support economic recovery.

### Goals and Policies

The following goals and policies are supported by the analyses and strategies included in the narrative above.

The goals and policies below align with the 2024 CEDS created by SCOG. Refer to the CEDS document on SCOG's website for a list of additional goals, policies, and actions that will support economic development implementation for the next 20 years.



11: Economic Development

#### Preface

- 1 Contents
- 2 Land Use
- 3 Rural
- 4 Natural Resource Lands
- 5 Environment
- 6 Shoreline
- 7 Housing
- 8 Transportation
- 9 Utilities
- 10 Capital Facilities
- 11 Economic

  Development
- 12 Climate and Resiliency
- 13 Implementation

Appendices

286

#### **Economic Growth and Land Use**

Goal 11A-1	Establish a land use framework in Skagit County that supports diverse
	businesses, enhances natural resource industries.

- policy 11A-1.1 Work with SCOG to align the County economic growth actions with regional actions and routinely participate to evaluate this relationship.
- policy 11A-1.2 Encourage the re-use of existing industrial sites that have potential for reuse or redevelopment.
- policy 11A-1.3 Coordinate with cities to identify sufficient sites for human and social services, and improved access to those services, to meet the needs of Skagit County employees and employers.
- policy 11A-1.4 Implement permitting procedures that are understandable, predictable and can be accomplished within time periods that meet or exceed statutory requirements. Procedures for permitting that require approvals of both the County and other jurisdictions should be consistent.
- policy 11A-1.5 Work cooperatively with local jurisdictions, the Skagit Council of Governments, the Economic Development Association of Skagit County, the ports of Skagit and Anacortes, and federal and state agencies to promote economic development and employment opportunities consistent with countywide economic development policies.
- policy 11A-1.6 Accommodate home-based businesses that are compatible with the character of adjoining properties and neighborhoods.

### **Industry Growth and Diversification**

Goal 11B Economic Viability: Promote the continued economic viability of Skagit County's natural resources and encourage related value-added production of agricultural, fishery, and forestry resources.

Encourage a mix of diverse non-resource-based industries that complement and enhance resource-based industries as a major part of Skagit County's economy.



11: Economic Development

#### Preface

- 1 Contents
- 2 Land Use
- 3 Rural
- 4 Natural Resource Lands
- 5 Environment
- 6 Shoreline
- 7 Housing
- 8 Transportation
- 9 Utilities
- 10 Capital Facilities
- 11 Economic

  Development
- 12 Climate and Resiliency
- 13 Implementation

Appendices

287

Work with jurisdictions and agencies to identify appropriate areas for increased business diversity and explore options for implementation.

- policy 11B-1.1 Strive to stimulate the economy of the upper Skagit Valley through protection of resource-based industry, compatible tourism, and community development strategies.
- policy 11B-1.2 Promote business recruitment and development of firms that will diversify the local economy and compete effectively in local, national and international markets.
- policy 11B-1.3 Promote the retention and expansion of existing local businesses as a first priority while also promoting the start-up of new businesses particularly those providing living wage jobs.
- policy 11B-1.4 Recognize the importance of the marine-based economy of Skagit County in the County's Comprehensive Economic Development Strategy.

#### Recruitment

- Goal 11C Coordinate with organizations and agencies Promote for business recruitment and development of firms retention that will diversify the local economy and compete effectively in local, national and international markets.
- policy 11C-1.1 Maintain cooperative working relationships with local, tribal, regional, statewide, federal and international organizations that pursue economic development activities consistent with the goals and objectives of this economic development element.

#### **Upper Skagit Valley**

- Goal 11C-2 Strive to stimulate the economy of the upper Skagit Valley through protection of resource-based industry, compatible tourism, and community development strategies.
- policy 11C-2.1 Protect long-term commercially significant natural resource industries and operations shall be protected from encroachment by incompatible uses



11: Economic Development

Goals and Policies ♥

#### Preface

- 1 Contents
- 2 Land Use
- 3 Rural
- 4 Natural Resource Lands
- 5 Environment
- 6 Shoreline
- 7 Housing
- 8 Transportation
- 9 Utilities
- 10 Capital Facilities
- 11 Economic

  Development
- 12 Climate and Resiliency
- 13 Implementation

**Appendices** 

- policy 11C-2.2 In cooperation with the cities, ports, tribes, and users, conduct, and maintain an inventory of buildable lands suitable for urban and rural commercial and industrial development.
- policy 11C-2.3 Locate lands designated for industrial use where they will have ready access to appropriate infrastructure, environmental constraints will be minimized, and permitting can be expedited.
- policy 11C-2.4 Ensure lands designated as industrial accommodate a mix of uses, and include public and private ownership consistent with market demands and trends.
- policy 11C-2.5 Maintain cooperative working relationships with local, tribal, regional, statewide, federal and international organizations that pursue economic development activities consistent with the goals and objectives of this economic development element.
- policy 11C-2.6 Participate in seeking grant funding for the following:
  - (a) Clean-up of contaminated sites;
  - (b) Re-use and redevelopment of infill sites;
  - (c) Improvement of infrastructure to support economic development; and
  - (d) Strategic investment in business recruitment and expansion.

#### **Tourism Attraction**

- Goal 11C-3 Promote the county's excellent regional location, lodging and retail opportunities and local public transportation options as attractions for tourism.
- policy 11C-3.1 Encourage the establishment and maintenance of a countywide convention and visitors' bureau. The bureau would support city efforts to develop and market visitor services and promote of the county's regional location, amenities, and services.



11: Economic Development

#### Preface

- 1 Contents
- 2 Land Use
- 3 Rural
- 4 Natural Resource Lands
- 5 Environment
- 6 Shoreline
- 7 Housing
- 8 Transportation
- 9 Utilities
- 10 Capital Facilities
- 11 Economic

  Development
- 12 Climate and Resiliency
- 13 Implementation

**Appendices** 

289

policy 11C-3.2	Through adopted parks, transportation, and community plans, implement
	strategic efforts to develop and maintain scenic open space and cultural and
	heritage resources that are attractive to residents and visitors alike.

- policy 11C-3.3 Site visitor facilities at locations that can be served with necessary public infrastructure and are compatible with surrounding uses.
- policy 11C-3.4 Ensure that plans for rural area visitor facilities and services do not conflict with rural lifestyles, critical areas, and the long-term commercial significance of natural resources, and are coordinated with appropriate local, state, and federal agencies.

### **Quality of Life**

Goal 11D	Encourage economic development that supports all aspects of quality of
	life including, living wages, education, human services, housing, and
	transportation.

- policy 11D-1.1 Identify strategies and incentives to encourage businesses to recycle, use, or manufacture products made from recycled materials and use innovative processes that conserve natural resources and protect or enhance environmental quality.
- policy 11D-1.2 As appropriate, use the community planning process to address conflicts between development and environmental objectives. These processes shall involve participants representing all interests and viewpoints.
- policy 11D-1.3 Encourage diverse job options and entrepreneurial opportunities for persons interested in full-time and part-time employment or desiring to own their own business.
- policy 11D-1.4 Encourage the creation and retention of diverse employment opportunities and encourage local business investments in employment opportunities.
- policy 11D-1.5 Support development and maintenance of human and social service facilities through funding decisions and land use codes.
- policy 11D-1.6 Work with SCOG and other organizations to identify living wage job markets and business and develop strategies for recruitment and retention.



11: Economic Development

#### Preface

- 1 Contents
- 2 Land Use
- 3 Rural
- 4 Natural Resource Lands
- 5 Environment
- 6 Shoreline
- 7 Housing
- 8 Transportation
- 9 Utilities
- 10 Capital Facilities
- 11 Economic

  Development
- 12 Climate and Resiliency
- 13 Implementation

Appendices

290

policy 11D-1.7	Encourage the creation and retention of living wage jobs to meet the needs and
	demands of Skagit County households.

- policy 11D-1.8 Encourage educational opportunities for residents of all ages to develop and upgrade skills required for employment, advancement and entrepreneurship.
- policy 11D-1.9 Work cooperatively with local jurisdictions, the Skagit Council of Governments, the Economic Development Association of Skagit County, the ports of Skagit and Anacortes, and federal and state agencies to promote economic development and employment opportunities consistent with countywide economic development policies.
- policy 11D-1.10 Cooperate with education providers and employers to ensure the availability of facilities and programs necessary to meet the needs of K-12, college, vocational and continuing education levels.

### Infrastructure

- Goal 11E Provide and expand infrastructure that supports economic growth and natural resource industries.
- policy 11E-1.1 Acknowledge economic development needs in formulating recommendations for improvements to transportation facilities and services.
- policy 11E-1.2 Encourage low cost, easily accessible, state of the art telecommunications services throughout the county with linkages to nearby counties that are economically tied to Skagit County.
- policy 11E-1.3 Work with ports, economic development organizations, cities, transportation providers, and agencies to provide the infrastructure necessary to facilitate a sustainable county economy.

### **Ports**

Goal 11E-2 Support the economic and job-creating activities of the port districts to ensure their long-term viability.



11: Economic Development

#### Preface

- 1 Contents
- 2 Land Use
- 3 Rural
- 4 Natural Resource Lands
- 5 Environment
- 6 Shoreline
- 7 Housing
- 8 Transportation
- 9 Utilities
- 10 Capital Facilities
- 11 Economic

  Development
- 12 Climate and Resiliency
- 13 Implementation

Appendices

291

- policy 11E-2.1 Encourage the Washington State Ferry System to maintain ferry services from Anacortes to the San Juan Islands and Vancouver Island, B.C., in order to provide for commerce and tourist trade in and through Skagit County.
- policy 11E-2.2 Support the Port of Skagit in its economic development activities across the County, particularly at the Skagit Regional Airport and North Cascades Gateway Center (the former Northern State Hospital campus) areas, and the Port of Anacortes in its efforts to more fully utilize its deep draft marine terminal for trade, commerce and related economic development.
- policy 11E-2.3 Strive to keep Highway 20 open to eastern Washington throughout the year, if economically feasible, in order to stimulate the economy of the economically distressed upper Skagit Valley.

### **Fiscal Impact**

- Goal 11E-3 Encourage economic development that creates a net positive fiscal impact for Skagit County.
- policy 11E-3.1 Link County capital facility planning and programming to the Comprehensive Economic Development Strategy (CEDS) to sustain a high quality of life and attract business investment.
- policy 11E-3.2 Monitor and evaluate constraints to economic development caused by regulations and permitting procedures and implement revisions, if necessary, as part of annual or periodic comprehensive plan and development regulation updates. Coordinate with other (federal and state) permitting agencies to simplify procedures.
- policy 11E-3.3 Maintain a growth management indicators monitoring program to measure progress in economic development initiatives in coordination with the Skagit Council of Governments and the Economic Development Association of Skagit County. The indicators program report should be updated at least every 3 ½ years to coincide with the periodic GMA update schedule.
- policy 11E-3.4 Consider as part of the County's budgeting process outside funding sources such as grants, as well as careful fiscal needs analyses in order to ensure that tax revenue generation is competitive with other jurisdictions.



11: Economic Development

#### Preface

- 1 Contents
- 2 Land Use
- 3 Rural
- 4 Natural Resource Lands
- 5 Environment
- 6 Shoreline
- 7 Housing
- 8 Transportation
- 9 Utilities
- 10 Capital Facilities
- 11 Economic

  Development
- 12 Climate and Resiliency
- 13 Implementation

Appendices

- policy 11E-3.5 Support the work program of the Skagit Council of Governments to update the Comprehensive Economic Development Strategy as least every three years to identify needs and solutions for transportation, human services, environmental protection, community development and other elements that support improvements to the location economy
- policy 11E-3.6 Implement the Comprehensive Economic Development Strategy to build local capacity for sustained economic development.
- policy 11G-4.7 Expend funds collected under Chapter 82.14 RCW to finance public facilities serving economic development purposes and finance personnel in economic development offices. For purposes of this Policy any public facility, as defined in RCW 82.14.370(3)(c)(i), listed in this Comprehensive Plan (including subarea plans) is fully incorporated to this Economic Development Section.



12: Climate and Resiliency

Goals and Policies
 Goals and Policies
 Goals
 G

#### Preface

- 1 Contents
- 2 Land Use
- 3 Rural
- 4 Natural Resource Lands
- 5 Environment
- 6 Shoreline
- 7 Housing
- 8 Transportation
- 9 Utilities
- 10 Capital Facilities
- 11 Economic

  Development
- 12 Climate and Resiliency
- 13 Implementation

Appendices

293

### 12 Climate and Resiliency

### Introduction

The Growth Management Act (GMA) requires local comprehensive plans to have a climate element. Skagit County is required to include a Resiliency Sub-Element and Greenhouse Gas Emissions (GHG) Reductions Sub-Element in the Climate Element. Climate elements must maximize economic, environmental, and social co-benefits and prioritize environmental justice in order to avoid worsening environmental health disparities. A climate element can take the form of a stand alone comprehensive plan element or be integrated into several elements such as housing, transportation, and land use<sup>16</sup>.

The Skagit County Climate and Resiliency Element goals and policies are contained within the Climate and Resiliency Element and integrated across all elements through updated policies. Goals and policies revised to promote climate resiliency and GHG reductions are noted across the entire Comprehensive Plan with the following icons.



This resiliency icon is featured throughout the Comprehensive Plan and identifies policies that address natural hazards exacerbated by climate change, protect natural areas, and enhance community resilience.



This GHG icon is featured throughout the Comprehensive Plan and identifies policies that address natural hazards exacerbated by climate change, protect natural areas, and enhance community resilience.

The resiliency and GHG sub-elements must include strategies to mitigate the effects of a changing climate, support reductions in greenhouse gas emissions (GHG) and per capita vehicle miles traveled (VMT), prepare for climate impact scenarios, foster resiliency to climate impacts and natural hazards, protect and enhance environmental, economic and human health and safety, and environmental justice<sup>17</sup>.

<sup>&</sup>lt;sup>16</sup> Washington Department of Commerce, 2024 https://www.commerce.wa.gov/growth-management/climate-planning/

<sup>&</sup>lt;sup>17</sup> Revised Code of Washington 36.70A.020 Planning Goals. https://app.leg.wa.gov/RCW/default.aspx?cite=36.70A.020



### Comprehensive Plan

2025-2045

12: Climate and Resiliency

#### Preface

- 1 Contents
- 2 Land Use
- 3 Rural
- 4 Natural Resource Lands
- 5 Environment
- 6 Shoreline
- 7 Housing
- 8 Transportation
- 9 Utilities
- 10 Capital Facilities
- 11 Economic

  Development
- 12 Climate and Resiliency
- 13 Implementation

**Appendices** 

### Relationship to Other Elements

Climate related goals, policies, and strategies are found throughout the other elements of the Comprehensive Plan. Goals and policies specifically related to Climate Change and Resiliency, rather than incidentally related, appear in this element.

### Resilience Sub-Element

As required by state law the resiliency sub-element must include but is not limited to:



- Address natural hazards created or aggravated by climate change, including sea level rise, landslides, flooding, drought, heat, smoke, wildfire, and other effects of changes to temperature and precipitation patterns,
- Identify, protect, and enhance natural areas to foster climate resilience, as well as areas of vital habitat for safe species migration, and
- Identify, protect, and enhance community resilience to climate impacts, including social, economic, and built-environment factors, which support adaptation to climate impacts consistent with environmental justice<sup>18</sup>.

To identify, protect, and enhance natural areas and community resilience, Skagit County identified over 80 assets, including administrative and civic buildings, parks, recreation facilities, transportation infrastructure and facilities, farms, natural preserves, solid waste facilities, water distribution infrastructure, radio communication infrastructure, water wells and reservoirs, and other critical facilities. These assets have been organized into specific community sectors. Skagit County explored hazards, climate indicators, and climate impacts relevant to the identified assets and sectors.

### Community Assets by Sector

<sup>&</sup>lt;sup>18</sup> Washington Department of Commerce, Intermediate Climate Planning Guidance, 2024, https://deptofcommerce.app.box.com/s/fpg3h0lbwln2ctqjg7jg802h54ie19jx



12: Climate and Resiliency

#### Preface

- 1 Contents
- 2 Land Use
- 3 Rural
- 4 Natural Resource Lands
- 5 Environment
- 6 Shoreline
- 7 Housing
- 8 Transportation
- 9 Utilities
- 10 Capital Facilities
- 11 Economic

  Development
- 12 Climate and Resiliency
- 13 Implementation

**Appendices** 

295

Sector	Assets (See Appendix for full list)		
Agriculture & Food System	Farms		
Buildings & Energy	County Administrative buildings, Electricity generating stations, Residential neighborhoods, Gas pipelines, Flood pump stations, Baker Dam, Petroleum gas refinery		
Cultural Resources and Practices	Fisheries		
Economic Development	Port of Skagit, Farms, Commercial forests, Industrial businesses		
Ecosystems	Rivers, Fisheries, Nature preserves		
Emergency Management	Flood management infrastructure (levees/dikes/pumps/tidegates), Fire station, Emergency staging areas, Hospital		
Health and Well-being	Community centers		
Transportation	Roadways, Bridges, Railroad, Public transit (Sea ferry, bus, shuttles), Port, Airport		
Waste Management	Solid waste facility, Private septic tanks		
Water Resources	Water treatment facility, Reservoirs		
Zoning & Development	Museum, Schools, Radio towers		

Hazards, climate indicators, and climate impacts specific to Skagit County were identified for each sector utilizing the Climate Mapping for a Resilient Washington ("CMRW") webtool. Priority climate hazards were identified based on the County's existing plans and anecdotal information. The existing plans include the Comprehensive Plan, Shoreline Master Program, 2023 Natural Hazard Mitigation Plan, and Countywide Planning Policies. The climate hazards most relevant to the County are listed below. For a detailed explanation of the analysis used refer to the Appendix.

- 2 Drought
- Extreme Precipitation
- ? Flooding
- ? Reduced snowpack
- 2 Sea level rise

Assets most vulnerable to priority climate hazards are residences, agricultural farms, rivers and tributaries, fisheries, commercial forests used for timber production, industrial/manufacturing businesses, nature preserves, fire stations, flood management infrastructure i.e., dikes/levees, roadways & bridges, railroad infrastructure, public transit infrastructure, wastewater treatment



12: Climate and Resiliency

Resiliency Goals and Policies

#### Preface

- 1 Contents
- 2 Land Use
- 3 Rural
- 4 Natural Resource Lands
- 5 Environment
- 6 Shoreline
- 7 Housing
- 8 Transportation
- 9 Utilities
- 10 Capital Facilities
- 11 Economic

  Development
- 12 Climate and Resiliency
- 13 Implementation

Appendices

facilities, reservoirs & water supply infrastructure, schools, and telecommunication-fiber optic infrastructure.

Lower income households in rural areas and with mobility difficulties are vulnerable to climate hazards. A census tract (53057951100) that is in the eastern half of unincorporated County is identified as disadvantaged due to higher-than-average lower income households, cost and time spent on transportation, increased projected flood risk, and increased mortality rates due to natural hazard injuries and fatalities<sup>19</sup>.

Assets are most likely to be impacted by hazards from seasonal peak (flooding) and low (drought) stream flows, extreme precipitation, and sea level rise. Assets are located in flood zones where increased exposure to flooding is exacerbated by sea level rise, geologic subsidence, storm events, changing precipitation patterns, and high tide events. Assets are also located in upper watershed areas where increased drought conditions can impact profitability of natural resources and subsistence fishing.

For further findings of vulnerability and risk see the Summary of Potential Climate Impacts in the Appendix.

The goals and policies in this subelement and discussed throughout the Comprehensive Plan relating to climate and resiliency were established to address priority hazards identified and preserve and enhance natural areas and community resilience. Each goal identified below is intended to help Skagit County improve community resilience by sector.

### Resiliency Goals and Policies



Integrated resiliency goals and policies are distributed throughout the Comprehensive Plan in addition to the resiliency policies included below.

The policies listed below are summarized from the original policy and may be missing language. Review the policy in its associated element to read the full text.

Goal 3A Protect the rural landscape, character, and lifestyle by: (a) Defining and identifying rural lands for long-term use and conservation and resilience; etc.

<sup>&</sup>lt;sup>19</sup> Climate and Economic Justice Screening Tool. Explore the map – Climate and Economic Justice Screening Tool



12: Climate and Resiliency

Resiliency Goals and Policies

#### Preface

- 1 Contents
- 2 Land Use
- 3 Rural
- 4 Natural Resource Lands
- 5 Environment
- 6 Shoreline
- 7 Housing
- 8 Transportation
- 9 Utilities
- 10 Capital Facilities
- 11 Economic

  Development
- 12 Climate and Resiliency
- 13 Implementation

Appendices

297

Goal 4A Preserve, protect, and designate agricultural lands.

Goal 5A Protect, restore where practical, and enhance fish and wildlife populations and their associated habitats, including corridor connections and tree canopy. See page 174 for complete language.

Goal 8A Plan and maintain a safe, and efficient, and equitable regional transportation system. See page 287 for complete language.

- Goal 12A-1 Promote a resilient and sustainable agricultural sector by preserving farmland, supporting climate resilience efforts, and ensuring the well-being of farmworkers and farming communities.
- policy 12A-1.1 Continue to support and secure funding to protect agricultural land from conversion to other uses through the Conservation Futures taxing mechanism, federal and state grants, and private funding sources.
- policy 12A-1.2 Support WSU Skagit County extension program in providing educational opportunities and financial incentives for farmers and landowners to adopt regenerative agricultural practices that enhance soil health and resilience.
- policy 12A-1.3 Promote and support adequate, safe, and affordable supply of housing for farmworkers in urban growth areas that addresses the unique needs of agricultural communities, prioritizing equitable access to healthy living environments, reducing environmental health risks, and promoting the well-being of farmworker families.
- policy 12A-1.4 Support the WSU Skagit County extension program and the Skagit County

  Conservation District in providing agricultural resilience resources and programs to support farmers in making informed business decisions in a changing climate
- policy 12A-1.5 Work with special purpose districts, the WSU Skagit County extension program, WSU NWREC, the Skagit County Conservation District, diking/drainage districts, and Skagit tribes to enhance flooding, sea level rise, and drought resilience within the agricultural sector, ensuring that farming practices, water management, habitat quality, and economic stability are effectively supported during extreme events.



12: Climate and Resiliency

Resiliency Goals and Policies

#### Preface

- 1 Contents
- 2 Land Use
- 3 Rural
- 4 Natural Resource Lands
- 5 Environment
- 6 Shoreline
- 7 Housing
- 8 Transportation
- 9 Utilities
- 10 Capital Facilities
- 11 Economic

  Development
- 12 Climate and Resiliency
- 13 Implementation

Appendices

298

Protect the +/-88,000 acres of remaining prime farmland in Skagit County.

Success requires continued commitment to restrictive farmland zoning;
continued farmland development right acquisition through the Farmland Legacy
Program; support for an adequate water right necessary to sustain Skagit
Agriculture; and an integrated, strategic investment plan in partnership with
Skagit tribes and diking/drainage districts, to holistically address sea level rise,
habitat enhancement, and farmland preservation on the Skagit/Samish Delta
downstream of the Wild & Scenic portion of the Skagit River.

Goal 12B Enhance the resilience and reliability of energy infrastructure. Promote and support building designs that better withstand climate change impacts.

policy 12B-1.1 Develop regulations that require commercial developments to address climate resilience through best management practices, such as floodproofing, adaptation to sea-level rise, and the integration of green infrastructure. Work with energy providers to improve the safety and reliability of infrastructure vulnerable to climate change.

policy 12B-1.2 Work with energy providers to improve safety and reliability of infrastructure vulnerable to climate change.

policy 12B-1.3 Require new residential subdivisions and commercial and industrial developments to bury electricity transmission lines and associated infrastructure to reduce damage from storms and wildfire ignition risks.

policy 12B-1.4 Identify areas in the County that are appropriate for siting renewable energy generation and storage facilities that prioritize protection of Natural Resource Lands.

Goal 12C Protect community health and well-being from the impacts of climate-exacerbated hazards and ensure that the most vulnerable residents do not bear disproportionate health impacts.

policy 12C-1.1 Expand and bolster efforts to reduce the negative impacts of natural hazards, such as appropriate hazard identification, warning, dissemination of relevant information and data, and public outreach.



12: Climate and Resiliency

Resiliency Goals and Policies

#### Preface

- 1 Contents
- 2 Land Use
- 3 Rural
- 4 Natural Resource Lands
- 5 Environment
- 6 Shoreline
- 7 Housing
- 8 Transportation
- 9 Utilities
- 10 Capital Facilities
- 11 Economic

  Development
- 12 Climate and Resiliency
- 13 Implementation

Appendices

- policy 12C-1.2 Promote and support resilience hubs community-serving facilities that are designed to support residents, coordinate communication, distribute resources, and reduce carbon pollution while enhancing quality of life.
- policy 12C-1.3 Continue to develop and support hazard planning policies identified in the Multi-Jurisdictional Natural Hazard Mitigation Plan.
- policy 12C-1.4 Maintain and support a program to distribute cooling and/or air purifying units to protect against extreme heat and wildfire impacts, prioritizing households with residents most vulnerable to extreme temperature events (e.g., low-income seniors).
- policy 12C-1.5 Work with Skagit County WSU extension and other organizations to support programs to educate and train employers and workers about working in extreme conditions. Measures could include mandatory heat protection (cooling breaks, shade, hydration) and stricter enforcement of work-rest cycles during heatwaves.
- policy 12C-1.6 Create a comprehensive wildfire smoke resilience strategy by collaborating with local residents, emergency management officials, and air quality agencies.
  - Goal 12D Promote climate resilience and equity through culturally sensitive outreach and education, and strengthen collaborative relationships with Tribal governments, local leaders, and non-profit groups that work with vulnerable communities to effectively manage climate change risks.
- policy 12D-1.1 Develop and implement culturally relevant outreach and educational programs to raise awareness of climate change impacts, ensuring equitable opportunities for all residents to participate in and shape climate-related policy decisions.
- policy 12D-1.2 Work with federally recognized tribal governments, federal and state agencies, and appropriate community leaders to identify and support the conservation of culturally important consumptive and non-consumptive resources including foods, medicinal plants, and materials that could be adversely impacted by climate change.
- policy 12D-1.3 Strengthen and sustain government-to-government partnerships with Tribal governments to collaboratively address climate change impacts and protect traditional cultural properties that are at risk due to climate impacts.



- 12: Climate and Resiliency
- Resiliency Goals and Policies

### Preface

- 1 Contents
- 2 Land Use
- 3 Rural
- 4 Natural Resource Lands
- 5 Environment
- 6 Shoreline
- 7 Housing
- 8 Transportation
- 9 Utilities
- 10 Capital Facilities
- 11 Economic

  Development
- 12 Climate and Resiliency
- 13 Implementation

**Appendices** 

300

Goal 12E	Foster economic resilience and sustainable growth by supporting
	businesses and workers in climate preparedness and resilience.

- policy 12E-1.1 Support businesses in climate preparedness; ensure economic recovery plans incorporate sustainable practices and continuity of operations.
- policy 12E-1.2 Define and identify frontline communities, including low-income communities, outdoor workers, and those employed in carbon intensive industries, who may be disproportionately impacted by environmental and economic shifts.
- policy 12E-1.3 Support schools, technical institutions, labor unions, businesses, and community-based organizations to develop accessible training programs, apprenticeships, and career advancement pathways in living-wage low carbon industries, including renewable energy, sustainable infrastructure, energy efficiency, and environmental restoration.

### Goal 12F Protect and enhance natural ecosystems to support climate change resilience, carbon sequestration, and GHG emissions reduction.

- policy 12F-1.1 Ensure the protection and restoration of streams, riparian zones, estuaries, wetlands, and floodplains to maintain healthy, climate-resilient watersheds.
- policy 12F-1.2 Once modeling is available, incorporate hydrologic climate impact projections into the design of water-crossing structures such as culverts and bridges to support fish passage and habitat quality.
- policy 12F-1.3 Minimize stream sedimentation from extreme precipitation events and flooding by implementing watershed restoration plans that identify susceptible streams and vulnerable areas, restore streambanks, and enhance stream health through collaborative efforts with public and private partners.
- policy 12F-1.4 Work to increase tree canopy and forest acreage and health, including in urban areas, to enhance ecosystem health, carbon sequestration, and improve air quality.

### Goal 12G Promote transportation resilience to climate impacts and reduce vehicle miles traveled while prioritizing benefits for overburdened communities.

policy 12G-1.1 Support the expansion of employer commute trip reduction (CTR) programs to include both large and small businesses across various jurisdictions.



12: Climate and Resiliency

Resiliency Goals and Policies

#### Preface

- 1 Contents
- 2 Land Use
- 3 Rural
- 4 Natural Resource Lands
- 5 Environment
- 6 Shoreline
- 7 Housing
- 8 Transportation
- 9 Utilities
- 10 Capital Facilities
- 11 Economic

  Development
- 12 Climate and Resiliency
- 13 Implementation

Appendices

- policy 12G-1.2 Map transportation infrastructure that is vulnerable to repeated floods, landslides, and other natural hazards, and designate alternative travel routes for critical transportation corridors when roads must be closed. Strengthen the resilience of public transportation systems against heatwaves and extreme precipitation by implementing proactive measures that prevent delays, reduce disruptions, and minimize the risk of community isolation.
- policy 12G-1.3 Encourage and support the transition to EVs through expansion of reliable EV charging infrastructure throughout Skagit County, prioritizing high-traffic areas with little existing infrastructure. Provide education on options and available rebates and incentives.
- policy 12G-1.4 Support community mobility hubs in strategically accessible, multimodal available locations with a focus on overburdened communities experiencing a scarcity of transportation alternatives.
- policy 12G-1.5 Seek to reduce greenhouse gas emissions and air pollutants from County-owned vehicles, equipment, and machinery, where feasible, using clean fuel technologies including but not limited to bio-blend fuels or converting to electric or hydrogen power.
  - Goal 12H Enhance waste management practices to align with Skagit County's Comprehensive Solid Waste Management Plan, with a focus on reducing greenhouse gas emissions.
- policy 12H-1.1 Support implementation of the Skagit County Comprehensive Solid Waste Management Plan, including initiatives focused on waste prevention and diversion.
- policy 12H-1.2 Strengthen waste management engagement and education policy by developing targeted campaigns for recycling material with highest GHG reduction impact (e.g., paper, metal, food waste) in culturally contextualized outreach and education initiatives and materials.



#### 12: Climate and Resiliency

Resiliency Goals and Policies

#### Preface

- 1 Contents
- 2 Land Use
- 3 Rural
- 4 Natural Resource Lands
- 5 Environment
- 6 Shoreline
- 7 Housing
- 8 Transportation
- 9 Utilities
- 10 Capital Facilities
- 11 Economic

  Development
- 12 Climate and Resiliency
- 13 Implementation

**Appendices** 

Goal 121	Support long-term water security needs through integrated natural
	resource management planning and implementation.

- policy 12I-1.1 Encourage and support public and private water purveyors to prepare for climate related drought by planning and funding appropriate capital facility upgrades.
- policy 12I-1.2 Assess and implement resilience strategies to reduce the vulnerability of Skagit's aquifers, wastewater systems, and septic systems to saltwater intrusion, flooding from rising sea levels, and changing groundwater tables.
- policy 12I-1.3 Support water conservation practices such as rainwater catchment, onsite retention, water reuse, and gray water treatment to conserve water resources.
  - Goal 12J Enhance community resilience by integrating climate change projections into land use, infrastructure planning, and development regulations, ensuring long-term safety from sea-level rise, flooding, wildfires, and other climate-exacerbated hazards while protecting natural ecosystems.
- policy 12J-1.1 Develop regulations for elevating or setting back new and substantially improved structures to reduce the risk of damage caused by sea level rise.
- policy 12J-1.2 Plan and build facilities, utilities, and infrastructure projects to avoid or withstand flooding from rising sea levels and changing precipitation patterns.
- policy 12J-1.3 Consider climate change, including sea level rise, extreme precipitation, increased winter streamflow, and other impacts, in floodplain management planning by updating flood hazard zones according to most recent climate change projections and modeling.
- policy 12J-1.4 Require that proposals for shoreline stabilization demonstrate a need, and require the use of soft shore stabilization methods to the extent practicable to protect sites from wave-driven erosion or flooding exacerbated by sea level rise.
- policy 12J-1.5 Consider future climate conditions during siting and design of capital facilities to help ensure they function as intended over their planned life cycle.
- policy 12J-1.6 Establish development regulations that incorporate best practices for reducing the risks and consequences of wildfire, extreme heat, flooding, and other climate-exacerbated hazards.



12: Climate and Resiliency

 Greenhouse Gas Emissions (GHG) Reduction Subelement

### Preface

- 1 Contents
- 2 Land Use
- 3 Rural
- 4 Natural Resource Lands
- 5 Environment
- 6 Shoreline
- 7 Housing
- 8 Transportation
- 9 Utilities
- 10 Capital Facilities
- 11 Economic

  Development
- 12 Climate and Resiliency
- 13 Implementation

**Appendices** 

303

policy 12J-1.7 Assess the sea level rise vulnerability of wetlands, aquatic vegetation, beaches and dunes, and other valuable natural assets and collaborate with landowners and partners to support resilience-building, as needed.

policy 12J-1.8 All residential and commercial development and accessory uses, port and water-related industrial facilities, equipment, and works should be located, designed, and maintained to avoid, or if necessary, withstand 100-year flood frequency flooding and/or storm tides or surges without becoming hazards and without the placement of flood hazard reduction measures or other hard structural shoreline stabilization. Incorporate climate projections to account for anticipated changes in flood frequency, storm intensity, and sea-level rise. Ensure that designs and maintenance plans adapt to these projections to enhance long-term resilience against evolving climate impacts.

## Greenhouse Gas Emissions (GHG) Reduction Sub-element

As required by state law, the greenhouse gas emissions sub-element must include:

- (A) Result in reductions in overall greenhouse gas emissions generated by transportation and land use within the jurisdiction but without increasing greenhouse gas emissions elsewhere in the state;
- (B) Result in reductions in per capita vehicle miles traveled within the jurisdiction but without increasing greenhouse gas emissions elsewhere in the state; and
- (C) Prioritize reductions that benefit overburdened communities in order to maximize the co-benefits of reduced air pollution and environmental justice<sup>20</sup>.

To understand existing greenhouse gas emissions, a 2022 Greenhouse Gas Emission Analysis was completed by the Washington Department of Commerce for Skagit County. The GHG analysis provides a summary of 2022 Communitywide and County government operations emissions for Skagit County, as well as projected future emissions and GHG emission reduction strategies. Skagit County's communitywide and operational emissions were quantified for the 2022 calendar year, representing the most recent year with complete data at the time of this study.

<sup>&</sup>lt;sup>20</sup> RCW 36.70A.070(9) Mandatory Elements



12: Climate and Resiliency

Greenhouse Gas
 Emissions (GHG)
 Reduction Subelement

#### Preface

- 1 Contents
- 2 Land Use
- 3 Rural
- 4 Natural Resource Lands
- 5 Environment
- 6 Shoreline
- 7 Housing
- 8 Transportation
- 9 Utilities
- 10 Capital Facilities
- 11 Economic

  Development
- 12 Climate and Resiliency
- 13 Implementation

**Appendices** 

304

The analysis was completed for both communitywide and County operations emissions. The communitywide emissions inventory quantifies emissions produced by activity from county residents, businesses, schools, and visitors, including from buildings, transportation, land use, and solid waste generation and disposal. Within the communitywide-emissions inventory, "Core emissions" were quantified which include emissions from electricity, natural gas, on-road vehicles, solid waste generation and disposal, and wastewater treatment processes. The County operations emissions inventory reports emissions that are produced by County government activities and facilities, including from County facilities, fleet vehicles, employee commuting, and waste generation and disposal. See the Skagit County 2022 GHG Analysis in the appendix for further details.

The 2022 GHG Analysis reported a total of 23.7 MTCO $_2$ e per-capita emissions for "Core emissions" on page 12 of the GHG Analysis report in the appendix. In 2022, Skagit County's "Core emissions" produced an estimated 3,104,398 MTCO2e which made up approximately 51% of Skagit County's 2022 communitywide emissions<sup>21</sup>.

The GHG Sub-element focuses on the "Core emissions" as these emissions are produced from sectors most commonly included in community GHG inventories and are within the County's ability to reduce overtime in order to address the State's overall target of net-zero emissions by 2050<sup>22</sup>.

Based on 2022 GHG Analysis<sup>23</sup>, GHG emissions forecasting and scenario planning estimated emissions from 2022 to 2050 under the following three scenarios:

- Business as-usual (BAU), which assumes no action is taken to reduce GHG emissions
- Adjusted business-as-usual (ABAU), which models estimated emissions reductions from existing federal, sate, and regional policies.
- Additional local action needed to achieve state GHG emission reduction targets.

Through consideration of an ABAU scenario and additional local action, the following actions were found to be most impactful in reducing GHG emissions by 2050. Generally, the actions listed below fall into four categories.

<sup>&</sup>lt;sup>21</sup> Skagit County 2022 Greenhouse Gas Emission Analysis, Washington Department of Commerce, 2024

<sup>&</sup>lt;sup>22</sup> RCW 70A.45.020 (1)(a)(iv) Greenhouse gas emissions reductions – reporting requirements.

<sup>&</sup>lt;sup>23</sup> Skagit County 2022 Greenhouse Gas Emission Analysis, Washington Department of Commerce, 2024.



12: Climate and Resiliency

♣ Greenhouse Gas Emissions Reduction Policies ♣

#### Preface

- 1 Contents
- 2 Land Use
- 3 Rural
- 4 Natural Resource Lands
- 5 Environment
- 6 Shoreline
- 7 Housing
- 8 Transportation
- 9 Utilities
- 10 Capital Facilities
- 11 Economic

  Development
- 12 Climate and Resiliency
- 13 Implementation

**Appendices** 

305

Land Use These actions relate to the establishment land use designations and land use practices that contribute reductions in emissions from soil management, and reduction of tree loss. The policies assisting in implementing these actions are integrated in the Environment and Land Use Elements and are referenced below.

**Transportation** These actions contribute to the reduction of vehicle miles traveled, percentage of electric vehicles and infrastructure, reduction in fuel emissions. The policies assisting in implementing these actions are integrated in the Land Use, Transportation, and Utilities Elements and are referenced below.

**Solid Waste** These actions contribute to the reduction of waste to landfills and reduction of construction and demolition waste diverted. The policies assisting in implementing these actions are integrated in the Utilities Element and are referenced below.

**Built Environment** These actions relate to the reduction of fossil fuels used for buildings, reduction in energy use, percentage of fossil fuels converted to electric, and percentage of new solar capacity. The policies assisting in implementing these actions are integrated in the Utilities Element and are referenced below.

### Greenhouse Gas Emissions Reduction Policies



Skagit County has developed goals and policies to help reduce greenhouse gas emissions from transportation and land use, as well as to cut down on how far people need to drive. These strategies are already included throughout different parts of the County's Comprehensive Plan. In this section, they are highlighted again to show how the County is meeting new state requirements for reducing emissions. Skagit County's overall strategy for reducing greenhouse gas emissions focuses on a combination of key approaches. This includes reducing urban sprawl by encouraging growth within already developed areas that have existing facilities and services. The plan also aims to provide more opportunities for alternative or multi-modal transportation, such as walking, biking, and public transit. Additionally, the County seeks to incentivize GHG reductions in new building projects and promote sustainable land management practices that enhance carbon sequestration, such as preserving forests and improving soil health.

### Integrated GHG Policies

Element	Goal or Policy ID



### Comprehensive Plan

2025-2045

#### l2։ Climate and Resiliencչ

⇔ Greenhouse GasEmissions ReductionPolicies ⇔

### Preface

- 1 Contents
- 2 Land Use
- 3 Rural
- 4 Natural Resource Lands
- 5 Environment
- 6 Shoreline
- 7 Housing
- 8 Transportation
- 9 Utilities
- 10 Capital Facilities
- 11 Economic Development
- 12 Climate and Resiliency
- 13 Implementation

Appendices

Urban, Open	Policy 2A-1.1
Space, Land Use	Policy 2A-1.6
	Policy 2A-8.7
Environment	Goal 5B
	Policy 5B-1.5
	Policy 5B-1.2
	Policy 5B-1.3
Transportation	Policy 8B-1.8
	Policy 8D-1.1
	Policy 8G-1.9
	Policy 8G-1.14
	Policy 8N-1.2
	Policy 80-1.1
Utilities	Policy 9A
	Policy 9A-5.1
	Policy 9A-5.2
	Policy 9A-5.3
	Policy 9A-5.4
	Policy 9A-5.5
	Policy 9A-5.6
	Policy 9A-5.7
	Goal 9A-6
	Policy 9A-6.1
	Policy 9A-6.2
	Policy 6A-6.3
	I



### Comprehensive Plan

2025-2045

#### 12: Climate and Resilienc

 Greenhouse Gas Emissions Reduction Policies ♥

### Preface

- 1 Contents
- 2 Land Use
- 3 Rural
- 4 Natural Resource Lands
- 5 Environment
- 6 Shoreline
- 7 Housing
- 8 Transportation
- 9 Utilities
- 10 Capital Facilities
- 11 Economic Development
- 12 Climate and Resiliency
- 13 Implementation

Appendices



### Comprehensive Plan

2025-2045

13: Implementation and Monitoring

#### Preface

- 1 Contents
- 2 Land Use
- 3 Rural
- 4 Natural Resource Lands
- 5 Environment
- 6 Shoreline
- 7 Housing
- 8 Transportation
- 9 Utilities
- 10 Capital Facilities
- 11 Economic

  Development
- 12 Climate and Resiliency
- 13 Implementation

**Appendices** 

308

# 13 Implementation and Monitoring

Putting the Plan into Action	302
mplementation Themes	304
Periodic Review of the Comprehensive Plan	304
Comprehensive Plan Amendment Process	305
General Requirements	305
Periodic Urban Growth Area Review	306
Periodic GMA Update	30
Annual Comprehensive Plan Amendments	30
General Amendment Process Requirements	308
Monitoring Plan Effectiveness	309
Community Plans	310
Relationship to the Comprehensive Plan	310
Function of Community Plans	312
Consistency Between the Comprehensive Plan and Community Plans	312
Completed Community Plans	312
Goals and Policies	313

### Introduction

The purpose of an implementation plan for a Comprehensive Plan is to ensure that the goals, policies, and strategies outlined in the plan are put into action effectively and within the timelines set by the state's Growth Management Act (GMA). The implementation plan serves as a roadmap for how local governments—such as counties, cities, and towns—will guide and manage future growth and development, including land use, housing, infrastructure, transportation, environmental protection, and economic development.



13: Implementation and Monitoring

#### Preface

- 1 Contents
- 2 Land Use
- 3 Rural
- 4 Natural Resource Lands
- 5 Environment
- 6 Shoreline
- 7 Housing
- 8 Transportation
- 9 Utilities
- 10 Capital Facilities
- 11 Economic

  Development
- 12 Climate and Resiliency
- 13 Implementation

**Appendices** 

309

An implementation plan also clearly defines who is responsible for monitoring specific programs, policies, and actions related to carrying out the Comprehensive Plan. This includes identifying the roles and responsibilities of various departments, agencies, and stakeholders, such as planning departments, public works, transportation authorities, housing agencies, and environmental regulators. By assigning accountability to specific entities, the plan ensures that each aspect of implementation is managed and tracked effectively. Regular reporting mechanisms are often established, requiring responsible parties to provide updates on progress, challenges, and outcomes. This structure helps maintain accountability, encourages collaboration across departments, and ensures that the plan's goals remain on track over time.

### Implementation Themes

The County's role in the overall regional growth management implementation process involves several major activities, all of which are discussed further in various sections of the Plan:

- City/County coordination: Within an agreed-upon framework, the County works with the cities and towns to address growth and development in the Urban Growth Areas through the coordination of public infrastructure investment and permitting activities, and the forecasting and monitoring of growth to ensure that adequate land is available for future urban needs.
- Regional economic development: The County is a partner with the Skagit Council of Governments and the Economic Development Association of Skagit County in maintaining a program for retaining and attracting businesses that generate revenue and jobs.
- Regional transportation planning: The County is a partner in the Skagit Council of Governments Regional Transportation Planning Organization and the Metropolitan Planning Organization, charged with planning for public investment in highways and other facilities.
- Regional housing strategies: The County is committed to continue to help rural residents with housing affordability. Housing solutions require joint planning with the cities and inter-agency coordination to provide housing programs. The County is a partner with SCOG, North Star, and the cities to continue to support housing for all income bands, especially extremely low-income and disadvantaged communities.



13: Implementation and Monitoring

#### Preface

- 1 Contents
- 2 Land Use
- 3 Rural
- 4 Natural Resource Lands
- 5 Environment
- 6 Shoreline
- 7 Housing
- 8 Transportation
- 9 Utilities
- 10 Capital Facilities
- 11 Economic

  Development
- 12 Climate and Resiliency
- 13 Implementation

**Appendices** 

310

- Community planning: The County works with the various rural communities within unincorporated Skagit County to establish planning priorities and timelines for developing more detailed community plans.
- Data Collection and Monitoring: Within the limits of available funding and technology Skagit County monitors and collects new data, or acquires existing data to establish meaningful benchmarks and indicators to assist in planning decisions. Public input plays a significant role in this process.
- Tribal Coordination: It is important to Skagit County to continue to collaborate with local tribes that may be impacted by adjacent planning initiatives. Skagit County will continue to prioritize continuous involvement with tribes for implementation of the Comprehensive Plan.

### 2025 Policy Implementation

For the 2025 periodic update, Skagit County identified a goal to establish an implementation plan that would better track progress on development regulations, policies, and programs intended to implement until the next periodic update or for the next twenty years to accommodate projected growth and housing allocations. This implementation plan is intended to be used by Skagit County staff and elected officials annually to help identify next steps, appropriately allocated funds and resources, and foster transparency with the community and Skagit County's regional partners.

### The 2025 implementation goals and reasoning:

• Protecting and preserving agricultural lands and other natural resources.

In keeping with the first comprehensive plan vision and goals established in 1967 and addressing community feedback collected for the 2025 periodic update, policies 3A-1.1, 12A-1.1, 12A-1.2 will help to continue the preservation of farmland and protection of Skagit County's vital natural resources.

Concentrating and monitoring growth near existing facilities and services.

To support the continued preservation of natural resource lands, policies 2A-8.7, 3A-1.1 are intended to help the County continue to focus growth in appropriate areas and reduce pressure from potential development of natural resource lands. Under 3A-1.1 new housing rural areas will be closely monitored for potential impacts to existing natural resource lands.



13: Implementation and Monitoring

\$ 2025 Policy Implementation\$

#### Preface

- 1 Contents
- 2 Land Use
- 3 Rural
- 4 Natural Resource Lands
- 5 Environment
- 6 Shoreline
- 7 Housing
- 8 Transportation
- 9 Utilities
- 10 Capital Facilities
- 11 Economic

  Development
- 12 Climate and Resiliency
- 13 Implementation

**Appendices** 

Providing some new opportunities for affordable housing in LAMIRDs.

To protect current residents from potential displacement in rural areas due to rising housing costs, the County intends to provide some new opportunities for affordable housing types in LAMRIDs. This is intended to be addressed through development regulations and then coordinate with local housing organizations for funding and programming.

Providing a variety of transportation options.

It is required in the GMA to provide multi-modal transportation including transit, walking, and biking, and reduce vehicle miles travelled. Policies 8B-1.9, 8G-1.5, 8P-1.8, and 12G-1.3 are intended start the slow transition to providing more options for urban and rural residents.

• Encouraging the provision and incentivization of alternative energy sources for transportation and buildings.

It is required and expected by the State that Skagit County will reduce greenhouse gas emissions by 2050. Policies 9A-5.3, 9A-5.7, and 12G-1.3 are intended to start the process of reducing GHG emissions through allowances in development regulations, incentives, and funding.

The following policies have been highlighted as critical to implement over the next ten years to help achieve Skagit County's goals.

Element Key Timing Definitions Priority Lead/Partners



13: Implementation and Monitoring

♦ 2025 Policy Implementation ♦

#### Preface

- 1 Contents
- 2 Land Use
- 3 Rural
- 4 Natural Resource Lands
- 5 Environment
- 6 Shoreline
- 7 Housing
- 8 Transportation
- 9 Utilities
- 10 Capital Facilities
- 11 Economic

  Development
- 12 Climate and Resiliency
- 13 Implementation

Appendices

312

LU = Urban, Open Space, Land Use

RU = Rural

NRL = Natural Resource Lands

E = Environment

H = Housing

T = Transportation

U = Utilities

CF = Capital Facilities

ED = Economic Development

CR = Climate and

Resiliency

Ongoing = Task will be completed monthly, annually, or other.

Year – Anticipated date to complete the policy.

The priority is based on state requirements, feedback collected from the community, and County feedback.

Priority Levels:

High

Med = Medium

Low

The County may coordinate with these groups to achieve the final outcome of the goal or policy.

Partner Acronyms

PDS = Planning and Development services

PW = Public Works

PH = Public Health

SCOG = Skagit Council of

Governments

EDASC = Economic

Development Alliance of

Skagit County

Policy	Element	Related	Lead,	Timing	Priority
		Element(s)	Partners		
Policy 2A-8.7 Collaborate with the Skagit Council of Governments to investigate	LU	H, CR, CF	PDS,	2035	High
the feasibility of revising Countywide			SCOG		
Planning Policy 1.2 by reducing target					
growth allocations in rural areas.					
Policy 3A-1.1 Monitor rural growth in	LU, RU	Н	PDS,	2045	High
relation to the target established in			SCOG		
Countywide Planning Policy 1.2 that 80					
percent of new growth should locate in					
urban areas. Analyze development					
trends to determine if changes in land					
use designations are necessary or					



# Comprehensive Plan 2025-2045

13: Implementation and Monitoring

♣ 2025 Policy Implementation ♣

### Preface

- 1 Contents
- 2 Land Use
- 3 Rural
- 4 Natural Resource Lands
- 5 Environment
- 6 Shoreline
- 7 Housing
- 8 Transportation
- 9 Utilities
- 10 Capital Facilities
- 11 Economic Development
- 12 Climate and Resiliency
- 13 Implementation

Appendices

additional regulatory techniques or measures are needed to assure compliance with targeted urban/rural population distribution goals.					
Policy 3B-1.7 Expand the type of housing units allowed in LAMIRDs where public facilities and services provide sufficient capacity, to include middle housing types such as townhouses, triplexes, and fourplexes and manufactured and tiny homes.	LU, RU	H, CR	PDS,	2045	High
Policy 8B-1.9 Develop and adopt a Skagit County Complete Streets ordinance to ensure that context-sensitive multimodal transportation improvements can be made and, where possible, funded by grants.	Т	LU, CR	PW	2045	High
Policy 5A-5.1(b)(vi) Develop a centralized data collection, storage, retrieval, and analysis system for ground water data on Guemes Island.	Е	CF	PDS, PH	2030	Med
Policy 8G-1.5 Connect neighborhoods and communities with each other and with other important destinations including schools, employment and commercial centers, medical and social service centers, other transportation facilities and modes, scenic and recreational areas, and the active transportation facilities and systems of cities and towns within Skagit County and of adjoining areas.	T	CR	PW	2045	High
Policy 8P-1.8 Promote modal interconnectivity that best serves the	Т	CR	PW	2045	High



# Comprehensive Plan 2025-2045

13: Implementation and Monitoring

♦ 2025 Policy Implementation ♦

### Preface

- 1 Contents
- 2 Land Use
- 3 Rural
- 4 Natural Resource Lands
- 5 Environment
- 6 Shoreline
- 7 Housing
- 8 Transportation
- 9 Utilities
- 10 Capital Facilities
- 11 Economic Development
- 12 Climate and Resiliency
- 13 Implementation

Appendices

users by identifying missing links and					
connections, and working with partner					
agencies to provide missing links.					
Policy 9A-5.3 The County shall support	U	CR	PDS	2035	Med
the prioritization of the use of					
renewable, low-carbon energy					
resources, net-zero greenhouse gas					
emission features in the design,					
construction, and retrofit of new and					
existing developments (i.e., residential					
and commercial structures), such as					
through programs like C-PACER that					
provide accessible financing for clean					
energy projects and Home Repair and					
Weatherization Programs					
Policy 9A-5.7 The county shall work with	U	CR	PDS	2045	Med
builders and developers to integrate					
renewable and energy efficiency					
resources into building and site design,					
such as through incentive programs,					
green building certification programs,					
and C-PACER financing programs.					
Policy 12A-1.1 Continue to support and	CR	NRL	PDS	2035	High
secure funding to protect agricultural					
land from conversion to other uses					
through the Conservation Futures taxing					
mechanism, federal and state grants,					
and private funding sources.					
Policy 12A-1.2 Support WSU Skagit	CR	NRL	PDS	2035	Med
County extension program in providing					
educational opportunities and financial					
incentives for farmers and landowners					
to adopt regenerative agricultural					



# Comprehensive Plan 2025-2045

13: Implementation and Monitoring

♦ 2025 Policy Implementation ♦

### Preface

- 1 Contents
- 2 Land Use
- 3 Rural
- 4 Natural Resource Lands
- 5 Environment
- 6 Shoreline
- 7 Housing
- 8 Transportation
- 9 Utilities
- 10 Capital Facilities
- 11 Economic Development
- 12 Climate and Resiliency
- 13 Implementation

Appendices

	1				
practices that enhance soil health and					
resilience.					
Policy 12G-1.3 Encourage and support	CR	LU	PDS	2030	Med
the transition to EVs through expansion					
of reliable EV charging infrastructure					
throughout Skagit County, prioritizing					
high-traffic areas with little existing					
infrastructure. Provide education on					
options and available rebates and					
incentives.					



13: Implementation and Monitoring

Monitoring Plan Effectiveness

#### Preface

- 1 Contents
- 2 Land Use
- 3 Rural
- 4 Natural Resource Lands
- 5 Environment
- 6 Shoreline
- 7 Housing
- 8 Transportation
- 9 Utilities
- 10 Capital Facilities
- 11 Economic

  Development
- 12 Climate and Resiliency
- 13 Implementation

**Appendices** 

316

### Monitoring Plan Effectiveness

The effectiveness or success of the Comprehensive Plan is measured or monitored in several ways, including through the collection and evaluation of land use development trends and policies. Certain data, such as population, age, family size, cost and number of housing units, school enrollments, building permits, and others, contribute to an understanding of how these factors relate to public policies and programs.

Regular collection, evaluation, and reporting of data assists County policy- and decision-makers, and the public, in identifying whether the Plan's policies are furthering their intended goals, and whether programs and public services are meeting the public's needs. When measured over time such data can become "indicators" that may signal changing trends, or reveal successes or needed adjustments in comprehensive plan policies.

The County is committed to working collaboratively with cities and towns to collect, monitor and evaluate meaningful and mutually beneficial data, particularly in the sizing and density of UGAs. The County is also committed to continued cooperation with other jurisdictions in data sharing, and maintaining a current database of growth management information.

The monitoring of the implementation of Comprehensive Plans in Skagit County is conducted under the Skagit Growth Monitoring Program. This program, established after the 2002 Framework Agreement between Skagit County and its cities and towns, is now administered by the Skagit Council of Governments (SCOG). SCOG supports planning coordination efforts, including monitoring population, employment, and housing growth trends across the county's urban growth areas (UGAs) and unincorporated rural areas.

The Framework Agreement established a foundation for developing countywide planning policies (CPPs), including CPP 1, which was amended in 2016 to allocate projected growth to different areas within Skagit County. This amendment continues the policy of directing 80% of forecast population growth to UGAs, with 20% allocated to rural areas. The Growth Management Act Steering Committee (GMASC), composed of elected officials from local jurisdictions, recommended these allocations, with input from a technical advisory committee of planners.

The long-term monitoring process, outlined in CPP 1, involves maintaining a regional geographic information systems (GIS) database to track undeveloped, buildable urban land. The program also mandates annual reports to evaluate population, employment, and housing growth trends. SCOG prepared the program's initial methodology in 2017 and issued the first baseline report that year. The methodology has since evolved to improve data usability for planning purposes.



13: Implementation and Monitoring

Periodic Review of the Comprehensive

#### Preface

- 1 Contents
- 2 Land Use
- 3 Rural
- 4 Natural Resource Lands
- 5 Environment
- 6 Shoreline
- 7 Housing
- 8 Transportation
- 9 Utilities
- 10 Capital Facilities
- 11 Economic

  Development
- 12 Climate and Resiliency
- 13 Implementation

Appendices

To date, eight annual reports have been completed, with the ninth report due in 2025. Each report builds on previous findings, providing a cumulative analysis of growth patterns. SCOG posts these reports on its website after adoption, ensuring that local governments have access to consistent and reliable data for planning and development purposes.

### Periodic Review of the Comprehensive Plan

Amendments to the Comprehensive Plan must retain the broad perspectives articulated by the community, and remain consistent with the intent of the Growth Management Act. Over time, changes in law, population and growth trends, economic conditions, and public perspectives and opinions may change. Periodic review of the Comprehensive Plan ensures, to the extent possible, that the Plan reflects and acts upon these changing circumstances.

The Comprehensive Plan is reviewed and amended periodically, according to several review cycles:

- Periodic Urban Growth Area Review: On a periodic basis established by the Growth Management Act, the County and cities and towns are to review designated UGA boundaries, densities, and patterns of urban growth, and revise the boundaries and permitted densities as needed to accommodate the urban growth projected in Skagit County for the succeeding 20 years.
- Periodic Update: On a periodic basis established by the Growth Management Act, the Comprehensive Plan, the land-use/zoning map, and implementing development regulations are to be reviewed, and if needed, revised to ensure they comply with the Growth Management Act. This review incorporates new data, changes in law, or changes in local circumstances that come to light through early and continuous public participation.
- Annual Amendments: Incremental changes to the Comprehensive Plan may be necessary to address unforeseen circumstances, or to re-balance land-use designation criteria for a particular parcel or area of land. The Comprehensive Plan may only be amended once annually, except for exceptions allowed by the Growth Management Act.



13: Implementation and Monitoring

Comprehensive Plan Amendment Process

#### Preface

- 1 Contents
- 2 Land Use
- 3 Rural
- 4 Natural Resource
- 5 Environment
- 6 Shoreline
- 7 Housing
- 8 Transportation
- 9 Utilities
- 10 Capital Facilities
- 11 Economic

  Development
- 12 Climate and Resiliency
- 13 Implementation

Appendices

### Comprehensive Plan Amendment Process

### **General Requirements**

Amendments to the Comprehensive Plan must be supported by findings from monitoring of growth management and economic indicators, changes in law, omissions or errors, or declared emergency. Comprehensive Plan amendments may be initiated by the County or by other entities, organizations, or individuals according to the process and procedures specified in Skagit County Code.

The docketing cycle for these amendments is initiated by an official notice that specifies the requirements for public participation; submittal requirements; procedures for determining the docket of amendment proposals to be reviewed in a given amendment cycle; and the steps that will be taken to reach the final amendment decision.

Comprehensive Plan amendments will be considered no more frequently than once per year, except for the exceptions allowed by RCW 36.70A.130. The County may consider adopting amendments more frequently than once per year if a declared emergency exists. An emergency amendment may only be adopted if the Board of County Commissioners finds that the amendment is necessary to address an immediate situation of federal, state, countywide, or local concern, as opposed to a personal emergency on the part of the applicant or property owner, and if the situation cannot adequately be addressed by waiting until the annual comprehensive plan amendment process.

The boundaries separating the Urban Growth Area, Rural and Natural Resource Lands designations are intended to be long-term and unchanging. Amendments or changes to natural resource lands and critical area designations should be based on changes in law or local circumstances, errors in designation, or new information on natural resource lands or critical areas.

### Periodic Urban Growth Area Review

Urban Growth Areas (UGAs) include incorporated cities and towns, combined with whatever surrounding unincorporated area is necessary to accommodate urban growth projected to occur over 20 years. Skagit County and its cities and towns must periodically assess the respective Urban Growth Area boundaries and densities, and revise their comprehensive plans and



13: Implementation and Monitoring

Comprehensive Plar Amendment Process

#### Preface

- 1 Contents
- 2 Land Use
- 3 Rural
- 4 Natural Resource
- 5 Environment
- 6 Shoreline
- 7 Housing
- 8 Transportation
- 9 Utilities
- 10 Capital Facilities
- 11 Economic

  Development
- 12 Climate and Resiliency
- 13 Implementation

Appendices

development regulations as necessary to accommodate the urban growth projected to occur in Skagit County for the succeeding 20-year period.

Skagit County and the cities and towns periodically review and update a 20-year population and employment forecast. Timing of this update may be adjusted as necessary to best utilize U.S. Census and Washington State Office of Financial Management data, and for the convenience and benefit of other update cycles requiring such data.

Procedures, timelines, and fees for requesting an amendment to an Urban Growth Area are specified in Skagit County Code. Generally, Skagit County requires that:

- Proposals to amend an Urban Growth Area boundary may generally only be accepted every periodic update cycle. More frequent amendments to Urban Growth Areas may be requested by a city or town based on a list of exceptions in Skagit County Code.
- Urban Growth Area boundary amendments are due by the same deadline as all other annual Comprehensive Plan amendments, and may only be submitted by the jurisdiction (county, city, town or tribe) whose UGA is proposed to be modified.
- Applicants for Urban Growth Area boundary changes must demonstrate compliance and consistency with the Land Use Element requirements for designating Urban Growth Areas.

### Periodic GMA Update

The update of the Comprehensive Plan, map and development regulations is made official through legislative action of the Board of County Commissioners. However, the planning process leading up to the Board's action is ongoing – the next cycle beginning shortly after the last one ends.

Comprehensive Plan policies guide the establishment of more detailed facility plans, regulations, and programs, which may require updates and review according to timelines that may not always coincide with the GMA-required periodic update. Between each periodic update, new laws and policies, legal decisions, implementation measures, data and other information may raise the need to amend or update certain portions of the Comprehensive Plan, the land-use/zoning map, development regulations, or supporting plans and studies to maintain consistency and relevance.

Amendments that occur between the periodic updates, in effect, keep the Comprehensive Plan and development regulations continuously up to date. At the end of the periodic update cycle, these various amendments are reviewed and incorporated into the official action by the Board of County Commissioners to affirm that the Plan and regulations are updated. Any actions that may



13: Implementation and Monitoring

Comprehensive Plar Amendment Process

#### Preface

- 1 Contents
- 2 Land Use
- 3 Rural
- 4 Natural Resource Lands
- 5 Environment
- 6 Shoreline
- 7 Housing
- 8 Transportation
- 9 Utilities
- 10 Capital Facilities
- 11 Economic

  Development
- 12 Climate and Resiliency
- 13 Implementation
  Appendices

be further necessary, but cannot be completed by the end of the periodic update cycle, are identified in a work program for subsequent years.

The final year of a GMA-required periodic update cycle may be combined with the coinciding regular annual amendment cycle to ensure cumulative review, consistency and convenience. Flexible submittal requirements, suspension of application fees and other measures may be used during this periodic update year to encourage broad public participation. Such flexible requirements may not supersede State Environmental Policy Act (SEPA), Planning Commission and Board of County Commissioner public notification and other procedural requirements and deadlines. Depending on staffing and budget constraints, Skagit County may choose to not initiate other major planning projects or programs during this final year of the update cycle.

### Annual Comprehensive Plan Amendments

The Comprehensive Plan may be amended once annually (with exceptions as allowed by law) to ensure consistency with development regulations and supporting plans, such as community, facility and other functional plans. Amendments may also be necessary to address changes in local circumstances, and to rebalance existing land-use designation criteria for a specific parcel or group of parcels in light of new information.

### **General Amendment Process Requirements**

- Fees. The petitioner shall pay the application fees specified in an adopted fee schedule, unless waived by the Board of County Commissioners during a periodic update.
- Petition. The petitioner shall submit a written application, on forms provided by the County, containing appropriate amendatory language and, if applicable, a map showing the proposed change. The petitioner shall also address how the proposal is consistent with Comprehensive Plan policies or land-use designation criteria.
- Timing. Petitions shall be submitted by the date specified in the docketing announcement. Petitions received after the deadline will be processed with proposed amendments in the following year.
- Docketing for Further Consideration. According to procedures and timelines specified in Skagit County Code, the Department will evaluate each complete application to determine whether the proposal, if included in the annual docket for further consideration, would:
  - adversely affect the County's budget;



- 13: Implementation and Monitoring
- ♦ Community Plans

#### Preface

- 1 Contents
- 2 Land Use
- 3 Rural
- 4 Natural Resource Lands
- 5 Environment
- 6 Shoreline
- 7 Housing
- 8 Transportation
- 9 Utilities
- 10 Capital Facilities
- 11 Economic

  Development
- 12 Climate and Resiliency
- 13 Implementation

Appendices

321

- require additional amendments to policies or regulations;
- be more appropriately addressed as part of a separate work program;
- or not be approvable due to some legal or procedural flaw in the proposal.
- Following the Department's recommendation on these considerations, the Board of County Commissioners will conduct a public meeting or hearing to consider whether or not to include each proposal in the year's docket of proposed amendments. A decision by the Board to include or exclude an amendment from the annual docket is final, procedural only, and does not constitute a decision by the Board as to whether the amendment will ultimately be approved. Applicants whose proposals were not included in the docket are free to resubmit the same or modified proposal in a future year's amendment cycle.
- Environmental Review. If the Board approves for the docket the amendment proposal, the petitioner shall submit an environmental checklist, and fees as specified in an adopted fee schedule, within a time specified in Skagit County Code. After receipt of the environmental checklist, fees, and supporting documentation the County will issue an environmental threshold determination on the proposed amendment(s). If the threshold determination finds that there may be significant adverse environmental impacts, a Draft Environmental Impact Statement may be required.
- Process. Amendment docketing, processing, public and agency review and participation, notification, public hearings, and final actions shall be as specified in Skagit County Code, an in accordance with other local and state laws, and this Comprehensive Plan.

### **Community Plans**

### Relationship to the Comprehensive Plan

The Comprehensive Plan envisions a hands-on approach to how the Plan and its development regulations will be applied at the community scale. Community plans exemplify how the community vision statements, goals, objectives and policies of this Comprehensive Plan are applied to detailed and specific conditions. Community plans may indicate specific land use designations, appropriate densities, and the design standards that should apply in community planning areas. Preserving and building community character while ensuring an efficient and predictable development approval process is a central theme.



13: Implementation and Monitoring

♦ Community Plans

#### Preface

- 1 Contents
- 2 Land Use
- 3 Rural
- 4 Natural Resource Lands
- 5 Environment
- 6 Shoreline
- 7 Housing
- 8 Transportation
- 9 Utilities
- 10 Capital Facilities
- 11 Economic

  Development
- 12 Climate and Resiliency
- 13 Implementation

**Appendices** 

322

Subarea or community planning may be considered under the provisions of the Growth Management Act provided the community plan is consistent with the comprehensive plan (RCW 36.70A.080). During the development of the countywide comprehensive plan, many rural communities and residents expressed an interest in developing their own community plans. Policies within this element relate to administrative processes: initiation and development of community plans, and the relationship between each community development plan and the Comprehensive Plan.

Development of this element was guided in particular by the following GMA Planning Goal: "Encourage the involvement of citizens in the planning process and ensure coordination between communities and jurisdictions to reconcile conflicts."

### **Function of Community Plans**

The community planning process seeks to enhance community values and assure sensible growth and development. Community plans result from partnerships uniting the County, other jurisdictions, and citizens of a planning area. A community plan puts into action the general policies of the Comprehensive Plan at a much finer scale and level of detail. Community plans may address issues at the local level that are not covered in a general comprehensive plan. Patterns of land use, design, traffic circulation, and services expressed within the community plan are a function of local economic, social, physical health, safety and welfare issues of the people who live and work within the community planning area. Community plans also consider compatibility and consistency with surrounding land uses and jurisdictions. Community plans focus on enhancing individual communities in a manner that benefits the entire county. Citizens decide what they want to nurture and what they want to change at a level that they are knowledgeable about and comfortable relating to.

The Comprehensive Plan serves as an "umbrella" document and provides a foundation upon which community plans are developed. Community plans may vary considerably depending upon local issues, problems, and opportunities. They will generally include mapping, policy, and capital facilities amendments to the Comprehensive Plan.

## Consistency Between the Comprehensive Plan and Community Plans

Community plans must be consistent with the Comprehensive Plan, Growth Management Act, and other federal and state laws. They may explore areas where flexibility exists in the application



13: Implementation and Monitoring

♦ Community Plans

#### Preface

- 1 Contents
- 2 Land Use
- 3 Rural
- 4 Natural Resource Lands
- 5 Environment
- 6 Shoreline
- 7 Housing
- 8 Transportation
- 9 Utilities
- 10 Capital Facilities
- 11 Economic

  Development
- 12 Climate and Resiliency
- 13 Implementation

**Appendices** 

323

of Comprehensive Plan policies to a given community, or where the Comprehensive Plan is silent on an issue. Ensuring consistency requires analyzing proposed community plans against each policy of the Comprehensive Plan. If a proposed community plan or policy conflicts with the Comprehensive Plan, the proposed plan or policy is inconsistent. Modifications would need to be made to any such community plan, or to the Comprehensive Plan, through the amendment process described earlier in this element.

### **Completed Community Plans**

*Alger.* The Alger Community Plan was developed with the assistance of a Citizen Advisory Committee and extensive public outreach and was adopted in December 2008. Some of the plan recommendations are to:

- Maintain the rural character of the area with modest additions to the Rural Freeway Service and Rural Intermediate land use designations;
- Maintain and enhance the open space areas;
- Minimize the impact of large-scale special uses;
- Increase opportunities for small-scale businesses in the Alger Rural Village.

Bayview Ridge. The Bayview Ridge Subarea Plan, originally adopted in 2006, was most recently updated in November 2014. The 3,586-acre non-municipal Urban Growth Area is located approximately one mile west of the City of Burlington. The 2014 update to the plan, development regulations and land use designations expanded the area within the UGA available for industrial development; rezoned or removed land previously intended for new urban residential development; and adopted measures to ensure compatibility with continued development of the Skagit Regional Airport.

*Guemes Island*. The Guemes Island Subarea Plan, adopted in January 2011, contains recommendations to protect the sole-source aquifer, shoreline environs, open space and natural resource lands, and transportation, among other topics. Some of those recommendations are proposed for implementation through code as part of the 2016 periodic update to the comprehensive plan and development regulations.

Town of Hamilton. In 2008, Skagit County approved the Town of Hamilton Subarea Plan and an expansion of its Urban Growth, both important steps in the town's efforts to relocate itself out of the Skagit River floodway. The Hamilton UGA expansion provided the town with 48 acres outside of the floodway for the relocation of its old town commercial center and residential areas; added



13: Implementation and Monitoring

#### Preface

- 1 Contents
- 2 Land Use
- 3 Rural
- 4 Natural Resource Lands
- 5 Environment
- 6 Shoreline
- 7 Housing
- 8 Transportation
- 9 Utilities
- 10 Capital Facilities
- 11 Economic

  Development
- 12 Climate and Resiliency
- 13 Implementation

**Appendices** 

324

59 acres owned by Janicki Industries for construction of a high-tech manufacturing facility; and designated 157 acres to the northeast of the new UGA as "Hamilton Urban Reserve," indicating the town's long-term plans to expand into that area.

### Goals and Policies

### Plan Implementation

Goal 13A Create opportunities for citizens to participate in developing community plans at a local level that protect and conserve community character while ensuring consistency and compatibility with the comprehensive plan.

policy 13A-1.1 There are two fundamental steps in community planning: plan development and plan adoption.

- (a) The development of a community plan may be initiated by the County, by community groups in collaboration with the County, or by community groups or other entities working largely or entirely with their own resources. Groups that may initiate a community planning processes should consult with the County on timing, priorities, Comprehensive Plan policies and procedures, and other factors that may affect the development, consideration, and adoption of the proposed community plan.
  - (i) Skagit County is not obligated to provide financial support, staff support, or technical assistance to a community planning effort if the Board of County Commissioners has not determined it to be a priority per policy 12A-1.2 below.
- (b) Adoption of a community plan proposal shall follow the legislative procedures described earlier in this element. A community group that has initiated and completed a community plan per this policy may submit the plan to the County for consideration through the annual Comprehensive Plan amendment process.
- policy 13A-1.2 The County may initiate a community plan; provide assistance and guidance in the community planning process; or advance a community plan proposal through



13: Implementation and Monitoring

Goals and Policies
 Goals and Policies
 Goals
 G

### Preface

- 1 Contents
- 2 Land Use
- 3 Rural
- 4 Natural Resource Lands
- 5 Environment
- 6 Shoreline
- 7 Housing
- 8 Transportation
- 9 Utilities
- 10 Capital Facilities
- 11 Economic

  Development
- 12 Climate and Resiliency
- 13 Implementation

Appendices

325

the legislative process, according to an annual determination of priorities by the Board of County Commissioners. In establishing priorities the Board may consider numerous factors, including:

- (a) legislative mandates;
- (b) threats to public health and safety;
- (c) major environmental or economic threats or opportunities;
- (d) major development proposals;
- (e) community initiatives;
- (f) availability of staff and financial resources; and
- (g) the need to update an adopted community plan.
- Goal 13A-2 Provide for early and ongoing citizen involvement in the development of community plans.
- policy 13A-2.1 Establish citizen advisory committees (CACs), consistent with the County's public participation program, to make recommendations on land use designations, development and design standards, transportation improvements, capital facility improvements, densities, and other land use matters within the community planning area which are consistent with the policies of this Comprehensive Plan and development regulations.
- policy 13A-2.2 Design and conduct public outreach and communication procedures to inform citizens interested in community plans of proposed policy decisions and land use matters that would affect the community plan or planning area.
- Goal 13A-3 Use community plans to protect and conserve community character while maintaining consistency with the Comprehensive Plan.
- policy 13A-3.1 Community plans may identify design characteristics and design standards that, if adopted, will be used to review development and construction projects within the jurisdiction of the adopted community plan.



13: Implementation and Monitoring

### Preface

- 1 Contents
- 2 Land Use
- 3 Rural
- 4 Natural Resource Lands
- 5 Environment
- 6 Shoreline
- 7 Housing
- 8 Transportation
- 9 Utilities
- 10 Capital Facilities
- 11 Economic

  Development
- 12 Climate and Resiliency
- 13 Implementation

Appendices

326

- policy 13A-3.2 Common elements of a community planning process and the resulting plan include the following:
  - (a) Preparation of a community vision statement;
  - (b) Assessment of current adopted County Comprehensive Plan goals, policies and strategies and development code provisions as they apply to the subarea;
  - (c) Inventory, analysis, and mapping of current land uses, characteristics of the physical environment, and availability of utilities;
  - (d) Assessment of current community strengths, weaknesses, opportunities, and threats including special studies such as market- and traffic analyses;
  - (e) Development and evaluation of area-specific recommendations for problem solutions; and
  - (f) Continuous public outreach and communication throughout the process tailored to the size, demographics, and interests of the community.
- policy 13A-3.3 Community plans should develop a range of alternatives that are consistent with the Comprehensive Plan while protecting community property values; economic vitality; affordable housing; the natural and built environment; natural resource lands; historic buildings, districts, and sites; and, character of the community.
- policy 13A-3.4 Community plans should include findings of fact to accompany the adoption of the plan that either:
  - (a) demonstrate that community vision statements, goals and policies, and land use designations are consistent with this comprehensive plan, or
  - (b) identify inconsistencies between the Comprehensive Plan and the community plan which must be resolved by amending the Comprehensive Plan.
- Goal 13A-4 Implement and maintain an ongoing program of community planning to address the specific issues and concerns of Skagit County communities.



13: Implementation and Monitoring

### Preface

- 1 Contents
- 2 Land Use
- 3 Rural
- 4 Natural Resource Lands
- 5 Environment
- 6 Shoreline
- 7 Housing
- 8 Transportation
- 9 Utilities
- 10 Capital Facilities
- 11 Economic

  Development
- 12 Climate and Resiliency
- 13 Implementation

Appendices

327

policy 13A-4.1 The adopted Alger, Bayview Ridge, Guemes Island, and Hamilton Subarea Plans, which are part of this Comprehensive Plan, will help to guide growth and development within those subareas.



13: Implementation and

♦ Acronyms

### Preface

- 1 Contents
- 2 Land Use
- 3 Rural
- 4 Natural Resource Lands
- 5 Environment
- 6 Shoreline
- 7 Housing
- 8 Transportation
- 9 Utilities
- 10 Capital Facilities
- 11 Economic

  Development
- 12 Climate and Resiliency
- 13 Implementation

Appendices

328

## **Appendices**

## Appendix A Acronyms and Definitions

## Acronyms

ADT	average daily traffic
ВМР	best management practice
CAC	Citizen Advisory Committee
CAO	Critical Areas Ordinance
CEDS	Comprehensive Economic Development Strategy
CFP	Capital Facilities Plan
CIP	capital improvement program
CaRD	Conservation and Reserve Development
CCR	Conditions, Covenants, and/or Restrictions
CPP	Countywide Planning Policies
CWSP	Coordinated Water System Plan
DEIS	Draft Environmental Impact Statement (see also FEIS, DEIS, SEIS, DSEIS)
DNR	Department of Natural Resources (State of Washington)
DOE	Department of Ecology (State of Washington)
DSEIS	Draft Supplemental Environmental Impact Statement (see also FEIS, DEIS, SEIS, DSEIS
EDASC	Economic Development Association of Skagit County
EIS	Environmental Impact Statement (see also FEIS, DEIS, SEIS, DSEIS)
ELF	extremely low frequency
EMF	electric and magnetic fields or electromagnetic field
FEIS	Final Environmental Impact Statement (see also FEIS, DEIS, SEIS, DSEIS)

Federal Emergency Management Agency



2025-2045

13: Implementation and Monitoring

♦ Acronyms

### Preface

- 1 Contents
- 2 Land Use
- 3 Rural
- 4 Natural Resource Lands
- 5 Environment
- 6 Shoreline
- 7 Housing
- 8 Transportation
- 9 Utilities
- 10 Capital Facilities
- 11 Economic

  Development
- 12 Climate and Resiliency
- 13 Implementation

Appendices

329

FERC	Federal	Energy	Regulatory	Com	mission
------	---------	--------	------------	-----	---------

- **FGTS** freight goods transportation system
- **FPA** forest practice application
- **GMA** Growth Management Act
- **HCA** habitat conservation area
- **IVM** integrated vegetation management
- JOA joint operating agreement
- **LID** local improvement district
- **LOS** level of service
- MOU memorandum of understanding
- MPO Metropolitan Planning Organization
- MPR Master Planned Resort
- MRO Mineral Resource Overlay
- NRL Natural Resource Land
- **NWCAA** Northwest Clean Air Agency
  - **OFM** Office of Financial Management (State of Washington)
- **OHWM** ordinary high water mark
  - PCA Protected Critical Area
  - PDR purchase of development rights
  - **PFLG** private forest land grade
- PUD, Skagit Skagit Public Utility District
  - PUD planned unit development
  - **RCW** Revised Code of Washington
  - **RTPO** Regional Transportation Planning Organization
  - **SCC** Skagit County Code
  - **SCOG** Skagit Council of Governments
  - SEIS Supplemental Environmental Impact Statement (see also FEIS, DEIS, SEIS, DSEIS)
  - **SEPA** State Environmental Policy Act
  - SRS scientific resource site
  - **TDM** transportation demand management



2025-2045

13: Implementation and Monitoring

♥ Definitions ♥

### Preface

- 1 Contents
- 2 Land Use
- 3 Rural
- 4 Natural Resource Lands
- 5 Environment
- 6 Shoreline
- 7 Housing
- 8 Transportation
- 9 Utilities
- 10 Capital Facilities
- 11 Economic

  Development
- 12 Climate and Resiliency
- 13 Implementation

**Appendices** 

330

**TDR** transfer of development rights

TIP transportation improvement program

**UGA** Urban Growth Area

**USDA** United States Department of Agriculture

**WAC** Washington Administrative Code

**WSDOT** Washington State Department of Transportation

WUTC Washington Utilities and Transportation Commission

### **Definitions**

### Accessory

As applied to a use, building or structure, means customarily subordinate or incidental to, and located on the same lot with a principal use, building, or structure.

### Act

the Growth Management Act.

### **Adequate Public Facilities**

Facilities that have the capacity to serve development without decreasing levels of service below locally established minimums.

### Affordable Housing

Housing where the occupant is paying no more than 30 percent of gross income for gross housing costs, including utility costs. In the case of ownership housing, the purchase costs of a housing unit is equal to or less than three times a household's annual gross income.

### Agriculture

The use of land for commercial production of horticultural, viticultural, floricultural, dairy, apiary, vegetable, or animal products or of berries, grain, hay, straw, turf, seed, Christmas trees (not subject to the state excise tax on timber harvest), or livestock.

### Agricultural Advisory Board

A formally established board that reviews and monitors agricultural policies and programs, and advises the Skagit County Board of Commissioners, the Planning Commission, and the Planning and Development Services Department on issues regarding agriculture lands in Skagit County.



2025-2045

13: Implementation and Monitoring

♥ Definitions ♥

### Preface

- 1 Contents
- 2 Land Use
- 3 Rural
- 4 Natural Resource Lands
- 5 Environment
- 6 Shoreline
- 7 Housing
- 8 Transportation
- 9 Utilities
- 10 Capital Facilities
- 11 Economic

  Development
- 12 Climate and Resiliency
- 13 Implementation

**Appendices** 

### Agricultural Land

Land primarily devoted to the commercial production of horticultural, viticultural, floricultural, dairy, apiary, vegetable, or animal products or of berries, grain, hay, straw, turf, seed, Christmas trees not subject to the state excise tax on timber harvest, or livestock and that has long-term commercial significance for agricultural production.

### **Agricultural Support Services**

Any non-agricultural use which is directly related to agriculture and directly dependent upon agriculture for its existence. These support services generally exist off-site and within districts that are intended to facilitate the production, marketing and distribution of agricultural products. Agricultural support services are separate and distinct from Farm-based businesses (see Farm-Based Business).

### All Weather Road System

Roadway not normally subject to Winter Weight Restrictions.

### Americans with Disabilities Act of 1990 (ADA)

Ensures access for the disabled for publicly used facilities, employment, public transportation and public communication.

### **Annual Program**

This is similar to the six year program, except it covers only the projects that will be constructed within the next year (see Six Year Transportation Program).

### **Aquatic Resource Areas**

An area providing assets and functions that is of or related to water.

### Aquifers

Any geologic formation that will yield water to a well or other withdrawal works in sufficient quantity for beneficial use.

### **Aquifer Recharge Areas**

areas where an aquifer that is a source of drinking water is vulnerable to contamination that would affect the potability of the water.



2025-2045

13: Implementation and Monitoring

♥ Definitions ♥

### Preface

- 1 Contents
- 2 Land Use
- 3 Rural
- 4 Natural Resource Lands
- 5 Environment
- 6 Shoreline
- 7 Housing
- 8 Transportation
- 9 Utilities
- 10 Capital Facilities
- 11 Economic

  Development
- 12 Climate and Resiliency
- 13 Implementation

**Appendices** 

332

### Arterial roadways

A class of roadway serving major movements of traffic not served by freeways. Arterial roadways are functionally classed depending on the degree to which they serve through traffic movements versus access to land.

### **Available Public Facilities**

means that facilities or services are in place or that a financial commitment is in place to provide the facilities or services within a specified time. In the case of transportation, the specified time is six years from the time of development.

### Average Daily Traffic (ADT)/Annualized Average Daily Traffic (AADT)

Average Daily Traffic (ADT) is the average amount of traffic (average number of vehicles) crossing one location of a roadway within a 24 hour period. Annualized Average Daily Traffic (AADT) is a yearly average.

### Benchmarks

A strategic planning tool to measure policy outcomes across time and space.

### Best Management Practices (BMP)

Practices or structures designed to reduce the quantities of pollutants - such as sediment, nitrogen, phosphorus, and animal wastes - that are washed by rain and snow melt into nearby surface waters, such as lakes, creeks, streams, rivers, and estuaries.

### Buffer

An area contiguous with a critical area, natural resource land, or urban growth area that is required for the integrity, maintenance, function, and stability of the area or land.

### **Business Park**

A development providing for a mix of light industrial distribution and related commercial retail, office and service uses.

### Calibration

The procedure used to adjust travel models to simulate base year travel.

### Capacity

The maximum number of vehicles that can pass over a given section of a lane or roadway in one direction (or in both direction for a two- or three-lane facility) during a given time period under



13: Implementation and Monitoring

♥ Definitions ♥

### Preface

- 1 Contents
- 2 Land Use
- 3 Rural
- 4 Natural Resource Lands
- 5 Environment
- 6 Shoreline
- 7 Housing
- 8 Transportation
- 9 Utilities
- 10 Capital Facilities
- 11 Economic

  Development
- 12 Climate and Resiliency
- 13 Implementation

**Appendices** 

333

prevailing roadway and traffic conditions. It is the maximum rate of flow that has a reasonable expectation of occurring.

### Capital cost

Costs of building, improving, or acquiring long term assets or infrastructure such as purchase of land, construction of roadways, and acquisition of buildings. Distinguished from operating costs.

### Capital facilities

As a general definition, public structures, improvements, pieces of equipment or other major assets, including land, that have a useful life of at least 10 years. Capital facilities are provided by and for public purposes and services. For the purposes of the capital facilities element, capital facilities are surface water management, solid waste disposal, law and justice, general government, parks and recreation, airport, transportation, education, fire protection, sanitary sewer and public water supply systems.

### Capital Improvement Program (CIP)

A plan that matches the costs of capital improvements to anticipated revenue and a time line. CIPs are usually prepared for six or more years, updated annually, and coordinated with the comprehensive planning process.

### City

Generally refers to any city or town within Skagit County.

### Coastal High Hazard Area

The area subject to high velocity and/or volume of waters, including but not limited to storm surge or tsunamis. The area is designated on a Flood Insurance Rate Map as Zone V1-30.

### **Collector System**

In Rural Areas Principal Arterials, Minor Arterial Roads, Collector Roads, Local Roads. In Urbanized Areas Principal Arterials, Minor Arterial Streets, Collector Streets, and Local Streets. In Small Urban Areas Principal Arterials, Minor Arterial Streets, Collector Streets, and Local Streets.

### Commuter Rail

Rail service targeted for daily commuters traveling under 40 miles. The service tends to be frequent, at least every half-hour during rush periods, and stops are often spaced from 5 to 10 miles apart.



13: Implementation and Monitoring

♥ Definitions ♥

### Preface

- 1 Contents
- 2 Land Use
- 3 Rural
- 4 Natural Resource Lands
- 5 Environment
- 6 Shoreline
- 7 Housing
- 8 Transportation
- 9 Utilities
- 10 Capital Facilities
- 11 Economic

  Development
- 12 Climate and Resiliency
- 13 Implementation

**Appendices** 

334

### Compatible

Capable of existing together without discord or in a state of mutual tolerance.

### Comprehensive Land Use Plan, Comprehensive Plan, or Plan

The policies and proposals approved and recommended by the planning agency or initiated by the Board of County Commissioners (the Board) and approved by motion of the Board (a) as a beginning step in planning for the physical development of the county; (b) as the means for coordinating county programs and services; (c) as a source of reference to aid in developing, correlating and coordinating official regulations and controls, and; (d) as a means for promoting the general welfare. Such plan shall consist of the required elements set forth in RCW 36.70A.070 and may also include the optional elements set forth in RCW 36.70A.080 which shall serve as a policy guide for the subsequent public and private development and official controls so as to present all proposed developments in a balanced and orderly relationship to existing physical features and governmental functions.

### Comprehensive Plan Amendment

An amendment or change to the text or maps of the Comprehensive Plan.

### Concurrency

means that adequate public facilities are available when the impacts of development occur. This definition includes the two concepts of "adequate public facilities" and of "available public facilities" as defined above.

### **Concurrency Management System**

An financial and accounting system that keeps track of cumulative impacts of developments, impact fees, level of service on impacted roads, and timing for road improvements in order to ensure that the concurrency requirements of GMA are met.

### Conservation and Reserve Development (CaRD)

A technique of land division characterized by the placement of dwellings and accessory buildings in a pattern of development which reduces impervious surface area, lowers costs of development and maintenance and retains larger expanses of property available for agriculture, forestry, or continuity of ecological functions characteristic of the property to be developed.

### Contiguous development

Development of areas immediately adjacent to one another.



2025-2045

13: Implementation and Monitoring

♥ Definitions ♥

### Preface

- 1 Contents
- 2 Land Use
- 3 Rural
- 4 Natural Resource Lands
- 5 Environment
- 6 Shoreline
- 7 Housing
- 8 Transportation
- 9 Utilities
- 10 Capital Facilities
- 11 Economic

  Development
- 12 Climate and Resiliency
- 13 Implementation

**Appendices** 

## 335

### Coordination

Consultation and cooperation among jurisdictions.

### Countywide planning Policies

Written policy statements used solely for establishing a countywide framework from which county and city comprehensive plans are developed and adopted. (RCW 36.70.210)

### Covenants

Private restrictions placed on land regulating land use activities.

### Critical Areas

Areas of environmental sensitivity, which include the following areas and ecosystems (a) wetlands; (b) areas with a critical recharging effect on aquifers used for potable water; (c) fish and wildlife habitat conservation areas; (d) frequently flooded areas; and (e) geologically hazardous areas.

### **Critical Facilities**

Schools, hospitals, police, fire, emergency response installations, nursing homes, and installations which produce, use or store hazardous materials or hazardous waste.

### **Current Use Open Space Taxation**

Current Use Open Space Taxation Program includes properties utilized for agriculture, timber and open space uses as provided in RCW 84.34.

### Demand Management Strategies or Transportation Demand Management Strategies (TDM)

Strategies aimed at changing travel behavior rather than at expanding the transportation network to meet travel demand. Such strategies can include the promotion of work hour changes, ride-sharing options, parking policies, telecommuting.

### Density

The ratio between the number of families, individuals, housing units, or residential dwelling units per land surface area (usually acreage). Gross density means the total number of dwelling units divided by the total land area of the site or area, excluding nothing. Net density means the total number of dwelling units divided by the net area of the lot or site. The net area excludes roads, public open spaces, community facilities, and critical areas.



2025-2045

13: Implementation and Monitoring

♥ Definitions ♥

### Preface

- 1 Contents
- 2 Land Use
- 3 Rural
- 4 Natural Resource Lands
- 5 Environment
- 6 Shoreline
- 7 Housing
- 8 Transportation
- 9 Utilities
- 10 Capital Facilities
- 11 Economic

  Development
- 12 Climate and Resiliency
- 13 Implementation

**Appendices** 

336

### **Density Bonuses**

Where a proposed development is designed and constructed at a level of quality in excess of the minimum, additional development rights may be allowed in locations where added density can be accomplished while still providing appropriate protection to neighboring properties and the general public.

### Development

Any manmade change to improved or unimproved real estate, including but not limited to buildings or other structures, mining, dredging, filling, grading, paving, excavation, or drilling operations. Any action requiring a land use permit or approval regulated by Titles 14 and 15, SCC, including, but not limited to, subdivisions, binding site plans, site specific rezones, unclassified special use permits, variances, building permits, shoreline permits, or flood area development permits.

### **Development Code**

Skagit County Code (SCC) Titles 14 and 15.

### Development Regulation(s)

The controls placed on development or land use activities by a county or city, including, but not limited to, zoning ordinances, critical area ordinances, shoreline master programs, official controls, planned unit development ordinances, subdivision ordinances, and binding site plan ordinances together with any amendments thereto. A development regulation does not included a decision to approve a project permit application, as defined in RCW 36.70B.020, even though the decision may be expressed in a resolution or ordinance of the legislative body of the county or city.

### **Ecological Functions**

Those uses of land that are part of a larger related natural system. These functions include, but are not limited to, storm water detention; floodway/floodplain; drainway; sediment collection area; aquifer recharge area; fish and wildlife habitat conservation area; wind break; noise, sight, or dust barrier; shade; erosion control; waste disposal; and, maintenance of slope stability.

### **Erosion Hazard Areas**

Those areas containing soils which, according to the United States Department of Agriculture Soil conservation Service soil Classification System, may experience severe to very severe erosion.

### Essential public facilities

Facilities that are typically difficult to site, such as airports, state education facilities, and state or regional transportation facilities, state and local correctional facilities, solid waste handling facilities,



2025-2045

13: Implementation and Monitoring

♥ Definitions ♥

### Preface

- 1 Contents
- 2 Land Use
- 3 Rural
- 4 Natural Resource Lands
- 5 Environment
- 6 Shoreline
- 7 Housing
- 8 Transportation
- 9 Utilities
- 10 Capital Facilities
- 11 Economic

  Development
- 12 Climate and Resiliency
- 13 Implementation

**Appendices** 

337

and in-patient facilities including substance abuse facilities, mental health facilities and group homes. (RCW 36.70A.200)

### Extremely Low Income

Households whose income is less than 35% of the median income for the area, as determined by the Department of Housing and Urban Development (HUD).

### **Facilities**

The physical structure or structures in which a service is provided.

### Farm-Based Business

An on-farm commercial enterprise devoted to the direct marketing of unprocessed and/or value-added and soil-dependent agricultural products that are produced, processed, and sold on-site. Farm-based businesses are intended to supplement farm income, improve the efficiency of farming, and provide employment to farm family members. Farm-based businesses are separate and distinct from Agricultural support services (see Agriculture Support Services).

### Farm-Worker Housing

Permanent housing for seasonal and year around farm workers and their families.

### Freight and Goods Transportation System (FGTS)

A system of streets, roads, and highways formally designated by the State as current truck routes.

### Fish and Wildlife Habitat Conservation Areas

Fish and Wildlife Habitat Conservation Areas and their networks shall be classified as follows:

Areas with which endangered, threatened, and sensitive species have a primary association;

Habitats and species of local importance that have been designated by the County at the time of application;

All public and private tidelands suitable for shellfish harvest;

Kelp and eelgrass beds, herring and smelt spawning areas;

Naturally occurring ponds under twenty acres and their submerged aquatic beds that provide fish or wildlife habitat;

Waters of the state as defined by WAC 222-16;

Lakes, ponds, streams, and rivers planted with game fish by a governmental or tribal entity;



13: Implementation and Monitoring

♥ Definitions ♥

### Preface

- 1 Contents
- 2 Land Use
- 3 Rural
- 4 Natural Resource Lands
- 5 Environment
- 6 Shoreline
- 7 Housing
- 8 Transportation
- 9 Utilities
- 10 Capital Facilities
- 11 Economic

  Development
- 12 Climate and Resiliency
- 13 Implementation

**Appendices** 

338

Areas with which anadromous fish species have a primary association;

State Natural Area Preserves and Natural Resource Conservation Areas; and

Other aquatic resource areas.

### Fixed-route service

Transportation service operated over a set route on a regular schedule.

### Forest Resource Land

Forest Resource Lands are those lands that due to soils, climate, topography, parcel size, and location have long-term commercial significance for forestry.

### Frequently Flooded Areas

Lands in the floodplain subject to a one- percent or greater chance of flooding in any given year. These areas include, but are not limited to, streams, rivers, lakes, coastal areas, wetlands, and the like.

### **Functional Classification**

Functional Classification is the grouping of highways, roads, and streets that serve similar functions into distinct systems or classes. Functional Classification defines the primary role a road or street serves within the total existing or future highway network (see Collector System above).

### **Geologically Hazardous Areas**

Areas that, because of their susceptibility to erosion, sliding, earthquake, or other geological events, are not suited to the siting of commercial, residential, or industrial development consistent with public health or safety concerns.

### Goal

A goal is a direction setter. It is an ideal future end, condition, or state related to the public health, safety, or general welfare toward which planning and implementation measures are directed. A goal is a general expression of community values and, therefore, is abstract in nature. Consequently, a goal is generally not quantifiable, time-dependent, or suggestive of specific actions for its achievement.

### **Gross Density**

Gross density means the total number of dwelling units divided by the total land area of the site or area, excluding nothing.



13: Implementation and Monitoring

♥ Definitions ♥

### Preface

- 1 Contents
- 2 Land Use
- 3 Rural
- 4 Natural Resource Lands
- 5 Environment
- 6 Shoreline
- 7 Housing
- 8 Transportation
- 9 Utilities
- 10 Capital Facilities
- 11 Economic

  Development
- 12 Climate and Resiliency
- 13 Implementation

**Appendices** 

339

### Growth Management Act (GMA)

The Growth Management Act as codified in RCW Chapter 36.70A.

### Habitats of Local Importance

These include a seasonal range or habitat element with which a given species has a primary association, and which, if altered, may reduce the likelihood that the species will maintain and reproduce over the long-term. These might include areas of high relative density or species richness, breeding habitat, winter range, and movement corridors. These might also include habitats that are of limited availability or high vulnerability to alteration, such as cliffs, talus, and wetlands.

### Highway Heritage

An expansion of the scenic highways concept to include highways with scenic, cultural, historic, archeological and/ or other environmental resources.

### **Highway-Oriented Commercial Uses**

Food service, fuel and repair service for motorists, transient lodging.

### **Home Based Business**

Home based businesses are home occupations that remain incidental to the use of a residence for general dwelling purposes and are compatible with rural character. Different categories of home based businesses may be regulated.

### **Impact Fees**

Standard fees for development impacts on governmental facilities. Impact fees are often levied per housing unit and usually include transportation impacts.

### Implementation measure

Regulatory and non-regulatory measures used to carry out the plan.

### Infrastructure

Facilities and services needed to sustain land use activities. Infrastructure includes water, sewer, roads, parks, schools and other such public facilities.

### Joint Planning

Plans that address small geographic areas and focus on issues of local concern. Joint plans may be developed with other planning jurisdictions and communities for urban growth areas (UGAs), rural villages (RVs), and tribal community plans (Swinomish Tribal Community).



2025-2045

13: Implementation and Monitoring

♥ Definitions ♥

### Preface

- 1 Contents
- 2 Land Use
- 3 Rural
- 4 Natural Resource Lands
- 5 Environment
- 6 Shoreline
- 7 Housing
- 8 Transportation
- 9 Utilities
- 10 Capital Facilities
- 11 Economic

  Development
- 12 Climate and Resiliency
- 13 Implementation

**Appendices** 

340

### Land Conservation

The placement of dwellings and accessory buildings in a pattern of development which reduces impervious surface area, lowers costs of development and maintenance and retains larger expanses of property available for agriculture, forestry, or continuity of ecological functions characteristic of the property to development.

### Landslide Hazard Areas

Areas potentially subject to risk of mass movement due to a combination of geologic, topographic, and hydrologic factors.

### Level of Service

A measure of the amount of a public facility or service that is being or will be provided.

### Local Improvement District (LID)

A quasi-governmental organization formed by landowners to finance and construct a variety of physical infrastructure improvements beneficial to its members. A Road Improvement District is a specific type of LID that is formed to finance road improvements.

### Local road

A class of roadway with the primary function of providing access to abutting properties. Traffic control is usually limited with slow speeds and numerous driveways. This roadway class typically carries low traffic loads and is usually 1 to 2 lanes. They can be paved or gravel and don't often extend over much distance.

### Long-term Commercial Significance

Includes the growing capacity, productivity, and soil composition of the land for long-term commercial production, in consideration with the land's proximity to population areas, and the possibility of more intense uses of the land.

### Low-Income

Households whose income is between 51% and 80% of the median income for the area, as determined by the Department of Housing and Urban Development (HUD).

### Manufactured Housing

A manufactured building or major portion of a building designed for long-term residential use. It is designed and constructed for transportation to a site for installation and occupancy when connected to required utilities.



2025-2045

13: Implementation and Monitoring

♥ Definitions ♥

### Preface

- 1 Contents
- 2 Land Use
- 3 Rural
- 4 Natural Resource Lands
- 5 Environment
- 6 Shoreline
- 7 Housing
- 8 Transportation
- 9 Utilities
- 10 Capital Facilities
- 11 Economic

  Development
- 12 Climate and Resiliency
- 13 Implementation

**Appendices** 

341

### Metropolitan Planning Organization (MPO)

A federally mandated organization, in urbanized areas, responsible for planning, programming and coordination of federal highway and transit investments. The Skagit Council of Governments is the lead agency for the local MPO.

### Multi-modal

Two or more modes or methods of transportation.

### Middle Income

Households whose income is between 80% and 95% of the median income for the area, as determined by the Department of Housing and Urban Development (HUD).

### Mine Hazard Areas

Areas underlain by or affected by underground mine workings such as adits, tunnels, air shafts and those areas adjacent to steep slopes produced by open pit mining or quarrying, but excluding any areas where the mine workings have been properly stabilized and closed and made safe consistent with all applicable federal, state and local laws.

### Minerals

Clay, coal, gravel, industrial mineral, valuable metallic substances, sand, stone, and other similar solid materials or substances excavated from natural deposits on or in the earth for commercial, industrial, or construction use.

### Mineral Resource Lands

Lands containing mineral deposits, both active and inactive, that have known or potential long-term commercial significance for the extraction of minerals and which are in close, economic proximity to locations where the deposits are likely to be used.

### Mixed-Use

Typically, buildings with residential units above or beside a story or two of commercial spaces.

### Moderate Income

Households whose income is between 80% and 95% of the median income for the area, as determined by the Department of Housing and Urban Development (HUD).

### Multi-modal

Two or more modes or methods of transportation.



## Plan Plan

2025-2045

13: Implementation and Monitoring

♥ Definitions ♥

### Preface

- 1 Contents
- 2 Land Use
- 3 Rural
- 4 Natural Resource Lands
- 5 Environment
- 6 Shoreline
- 7 Housing
- 8 Transportation
- 9 Utilities
- 10 Capital Facilities
- 11 Economic

  Development
- 12 Climate and Resiliency
- 13 Implementation

**Appendices** 

342

### **Natural Resource Lands**

Lands designated on the official Skagit County Comprehensive Plan/Zoning Map as Agricultural (Ag-NRL), Industrial Forest (IF-NRL), Secondary Forest (SF-NRL), Mineral Resource Overlay (MRO-NRL), and Rural Resource (RRc-NRL) which have long-term commercial significance.

### Nonconformance or nonconforming

Any use, improvement or structure established in conformance with Skagit County rules and regulations in effect at the time of establishment that no longer conforms to the range of uses permitted in the site's current zone or to the current development standards of the Code due to changes in the Code or its application to the subject property.

### Non-Motorized Transportation

Bicycle, pedestrian and equestrian transportation modes.

### One-Hundred-Year Floodplain

Land within a community subject to a one (1) percent or greater chance of flooding in any given year. Designation on maps always includes the letters A or V.

### Open Space

Any land area, the preservation of which in its present use would conserve and enhance natural or scenic resources; or, protect streams or water supplies; or, promote conservation of soils, wetlands, beaches or tidal marshes; or, enhance the value to the public of abutting or neighboring parks, forests, wildlife preserves, nature reservations; or, sanctuaries or other open space; or, enhance recreation opportunities; or, preserve historic sites. Public Open Space are public owned lands that have been or will be set aside for open space and recreational use. Private Open Space are privately owned lands that have been or will be set aside by operation of the Critical Areas Ordinance, by voluntary conservation, or by land reserve easements. Current Use Open Space Taxation Program includes properties utilized for agriculture, timber, and open space uses as provided in RCW 84.34.

### Operating costs

Those recurring costs in a transportation system, such as salaries and wages, maintenance, energy, taxes, insurance, and supplies. Distinguished from capital cost.

### Objective

An objective is a specific end, condition, or state that is an intermediate step toward attaining a goal. It should be achievable and, when possible, measurable time-specific. An objective may only pertain



13: Implementation and

♥ Definitions ♥

### Preface

- 1 Contents
- 2 Land Use
- 3 Rural
- 4 Natural Resource Lands
- 5 Environment
- 6 Shoreline
- 7 Housing
- 8 Transportation
- 9 Utilities
- 10 Capital Facilities
- 11 Economic

  Development
- 12 Climate and Resiliency
- 13 Implementation

**Appendices** 

343

to one particular aspect of a goal or it may be one of several successive steps toward goal achievement. Consequently, there may be more than one objective for each goal.

### Pedestrian Friendly Development

Development designs that encourage walking be providing site amenities for pedestrians. Pedestrian friendly environments reduce auto dependence and may encourage the use of public transportation.

### Performance Standards

These provide criteria for testing the degree of hazard, environmental damage, or nuisance from land use activities creating smoke, dust, noise, glare, odor, erosion and sediment, runoff, liquid, solid, or airborne wastes, fumes or traffic.

### Policy

A policy is a specific statement that guides decision-making. It indicates a clear commitment of the local legislative body. A policy is based on a comprehensive plan's goals and objectives as well as the analysis of data. A policy is effectuated by implementation measures (such as zoning, land division, and environmental ordinances).

### **Private Open Space**

Private Open Space are privately owned lands that have been or will be set aside by operation of the Critical Areas Ordinance, by voluntary conservation, or by land reserve easements.

### **Public Facilities**

Include streets, roads, highways, sidewalks, street and road lighting systems, traffic signals, domestic water systems, storm and sanitary sewer systems, parks and recreational facilities, and schools.

### **Public Open Space**

Public owned lands that have been or will be set aside for open space and recreational use.

### **Public Services**

include fire protection and suppression, law enforcement, public health, education, recreation, environmental protection, and other governmental services.

### **Public transportation**

A wide variety of passenger transportation services available to the public including buses, ferries, rideshare, and rail transit.



13: Implementation and Monitoring

♥ Definitions ♥

### Preface

- 1 Contents
- 2 Land Use
- 3 Rural
- 4 Natural Resource Lands
- 5 Environment
- 6 Shoreline
- 7 Housing
- 8 Transportation
- 9 Utilities
- 10 Capital Facilities
- 11 Economic

  Development
- 12 Climate and Resiliency
- 13 Implementation

**Appendices** 

344

### Public water

Any system providing water intended for, or used for, human consumption or other domestic uses. It includes, but is not limited to... facilities where water is furnished to any community, or number of individuals, or is made available to the public for human consumption or domestic use, but excluding water systems serving one single family residence (RCW 70.116.030).

### Regional Transportation Planning Organization (RTPO)

A State authorized organization of local governments responsible for transportation planning, growth management compliance, and the development and adoption of regional transportation plans. The Skagit Council of Governments is the lead agency for the Skagit RTPO.

### Roadway

An open, generally public way for the passage of vehicles, persons, and animals. Limits include the outside edge of sidewalks, curbs and gutters, or side ditches.

### Rural Character

The patterns of land use and development established by a county in the rural element of its comprehensive plan:

- (a) In which open space, the natural landscape, and vegetation predominate over the built environment;
- (b) That foster traditional rural lifestyles, rural-based economies, and opportunities to both live and work in rural areas;
- (c) That provide visual landscapes that are traditionally found in rural areas and communities;
- (d) That are compatible with the use of the land by wildlife and for fish and wildlife habitat;
- (e) That reduce the inappropriate conversion of undeveloped land into sprawling, low-density development;
- (f) That generally do not require the extension of urban governmental services; and
- (g) That are consistent with the protection of natural surface water flows and groundwater and surface water recharge and discharge areas.

### **Rural Development**

Development outside the urban growth area and outside agricultural, forest, and mineral resource lands designated pursuant to RCW 36.70A.170. Rural development can consist of a variety of uses and residential densities, including clustered residential development, at levels that are consistent



13: Implementation and Monitoring

♥ Definitions ♥

### Preface

- 1 Contents
- 2 Land Use
- 3 Rural
- 4 Natural Resource Lands
- 5 Environment
- 6 Shoreline
- 7 Housing
- 8 Transportation
- 9 Utilities
- 10 Capital Facilities
- 11 Economic

  Development
- 12 Climate and Resiliency
- 13 Implementation

**Appendices** 

345

with the preservation of rural character and the requirements of the rural element. Rural development does not refer to agriculture or forestry activities that may be conducted in rural areas.

### **Rural Government Services**

Rural Government Services, or "rural services," include those public services and public facilities historically and typically delivered at an intensity usually found in rural areas, and may include domestic water systems, fire and police protection services, transportation and public transit services, and other public utilities associated with rural development and normally not associated with urban areas. Rural services do not include storm or sanitary sewers, except as otherwise authorized by RCW 36.70A.110(4).

### **Rural Lands**

All lands which are not within an urban growth area and are not designated as natural resource lands having long term commercial significance for production of agricultural products, timber, or the extraction of minerals.

### Rural Village

Predominantly residential unincorporated rural communities or centers supported by limited commercial and compatible industrial, and community services which typically include a post office, church, elementary school, fire hall, grocery store, service station, tavern, restaurant, or other small retail business catering to local rural needs. Compact development within designated boundaries distinguishes a village from surrounding undeveloped land.

### Sanitary Sewer Systems

all facilities, including approved on-site disposal facilities, used in the collection, transmission, storage, treatment of discharge of any waterborne waste, whether domestic in origin or a combination of domestic, commercial or industrial waste.

### Scenic Highways

A Washington State designation for highways that have particular scenic characteristics. This designation was originally initiated to control billboards.

### Scenic Resources

Includes, among other things, the historical pattern of land use (including logging and farming activities).



13: Implementation and Monitoring

♥ Definitions ♥

### Preface

- 1 Contents
- 2 Land Use
- 3 Rural
- 4 Natural Resource Lands
- 5 Environment
- 6 Shoreline
- 7 Housing
- 8 Transportation
- 9 Utilities
- 10 Capital Facilities
- 11 Economic

  Development
- 12 Climate and Resiliency
- 13 Implementation

Appendices

346

### Seismic Hazard Areas

areas subject to severe risk of damage as a result of earthquake induced ground shaking, slope failure, settlement, or soil liquefaction.

### **Sensitive Species**

A species native to the State of Washington, that is vulnerable or declining and is likely to become endangered or threatened in a significant portion of its range within the State without cooperative management or the removal of threats as designated by WAC 232-12-011.

### **Shoreline Master Program**

A program first adopted in 1976 to promote the public health, safety and general welfare by providing long range, comprehensive policies and effective, reasonable regulations for development and use of Skagit County shorelines.

### Six-Year Transportation Improvement Program

A plan that shows road and other transportation projects planned for the next six years. Both cities and counties are required to update the six-year program each year.

### Sole Source Aquifer

Sole Source Aquifer is an EPA definition. It defines those areas where more than 50 percent of the drinking water is obtained from the groundwater.

### Species of Local Importance

Those species that may not be endangered, threatened or sensitive from a statewide perspective, but are of local concern due to their population status, sensitivity to habitat manipulation, or other educational, cultural or historic attributes.

### **Special Needs Populations**

Populations with special needs in Skagit County include the mentally ill, with chemical dependency, developmentally disabled, persons with drug and/or alcohol addiction, victims of domestic violence, youth, the elderly and farmworkers.

### Suburban

Blending or characterized by the blending of the urban and the rural. A land use development pattern that is dispersed as opposed to decentralized.



13: Implementation and Monitoring

♥ Definitions ♥

### Preface

- 1 Contents
- 2 Land Use
- 3 Rural
- 4 Natural Resource Lands
- 5 Environment
- 6 Shoreline
- 7 Housing
- 8 Transportation
- 9 Utilities
- 10 Capital Facilities
- 11 Economic

  Development
- 12 Climate and Resiliency
- 13 Implementation

**Appendices** 

347

### Sub-Area Planning/Community Planning

Subarea plans, also called community plans, are more detailed plans for smaller geographic areas within the County. Community plans focus on local issues, problems and opportunities, and may address land use, economic, social and other issues of local concern, at a finer level of detail than in the general policies of the Comprehensive Plan.

### Transfer of Development Rights (TDR)

The transfer of the right to develop or build, expressed in dwelling units per acre, either on land within one zoning district under contiguous ownership, or from land in one zoning district to land in another district where such density/development is permitted.

### Transit

A general term applied to passenger rail and bus service available for the use by the public and generally operated on fixed routes with fixed schedules.

### Transportation Demand Management (TDM)

Methods or strategies aimed at changing travel behavior by reducing the demand for single occupancy vehicle travel rather than by expanding transportation facilities to meet travel demand. The strategies can include such things as expanding transit of ride-sharing options, changing parking policies, promoting work hour changes, and providing for telecommuting.

### Transportation Improvement Program (TIP)

A plan or schedule showing specific expenditures for transportation capital projects over a specific time period, often for six years.

### **Transportation Facilities**

includes capital facilities related to air, water or land transportation.

### **Transportation Level of Service Standards**

A measure that describes the operational condition of the travel stream and acceptable adequacy requirements. Such standards may be expressed in terms such as speed and travel time, freedom to maneuver, traffic interruptions, comfort, convenience, geographic accessibility, and safety.

### Transportation System Management (TSM)

The use of inexpensive capital expenditures and other methods to increase the efficiency and capacity of the transportation system. TSM strategies include such things as intersection



2025-2045

13: Implementation and Monitoring

♥ Definitions ♥

### Preface

- 1 Contents
- 2 Land Use
- 3 Rural
- 4 Natural Resource Lands
- 5 Environment
- 6 Shoreline
- 7 Housing
- 8 Transportation
- 9 Utilities
- 10 Capital Facilities
- 11 Economic

  Development
- 12 Climate and Resiliency
- 13 Implementation

**Appendices** 

348

signalization, synchronization of traffic signals, the provision of left turn lanes, and the designation of one way streets.

### Trip

A one-direction movement, which begins at the origin at the start time, ends at the destination at the arrival time, and is conducted for a specific purpose.

### Trip generation

A general term describing the analysis and application of the relationships between the trip makers, the urban area, and the trip making.

### **Urban Density**

Density equal to or higher than four dwelling units per one acre.

### **Urban Governmental Services**

include those governmental services historically and typically delivered by cities, and include storm and sanitary sewer systems, domestic water systems, street cleaning services, fire and police protection services, public transit services, and other public utilities associated with urban areas and normally not associated with rural areas.

### **Urban Growth**

refers to growth (commercial, industrial, and residential) that makes intensive use of land for the location of buildings, structures, and impermeable surfaces to such a degree as to be incompatible with the primary use of such land for the production of food, other agricultural products, or fiber, or the extraction of mineral resources, rural uses, rural development, and natural resource lands designated pursuant to RCW 36.70A.170. A pattern of more intensive rural development, as provided in RCW 36.70A.070(5)(d), is not urban growth. When allowed to spread over wide areas, urban growth typically requires urban governmental services. "Characterized by urban growth" refers to land having urban growth located on it, or to land located in relationship to an area with urban growth on it as to be appropriate for urban growth.

### **Urban Growth Area**

An area designated by the County pursuant to RCW 36.70A.110 within which most new growth is planned for and encouraged to locate. Urban Growth Areas include incorporated cities and towns (municipalities) along with any unincorporated area designated for future urban growth and annexation into the municipality's corporate limits. Urban Growth Areas also may be non-municipal, such as the Bayview Ridge UGA and the Swinomish UGA. Regulatory control of land within



13: Implementation and Monitoring

♥ Definitions ♥

### Preface

- 1 Contents
- 2 Land Use
- 3 Rural
- 4 Natural Resource Lands
- 5 Environment
- 6 Shoreline
- 7 Housing
- 8 Transportation
- 9 Utilities
- 10 Capital Facilities
- 11 Economic

  Development
- 12 Climate and Resiliency
- 13 Implementation

**Appendices** 

349

unincorporated Urban Growth Areas remains with the County until annexed into a city. The land and development controls within unincorporated Urban Growth Areas, however, may be subject to joint county/city or tribal interlocal planning agreements and concurrency.

### **Urban Sprawl**

Urban sprawl manifests it self in one or more of the following patterns (a) Leapfrog development which bypasses vacant parcels located closer to the urban area that are suitable for development and instead locates away from existing urban areas; (b) strip development which allows commercial, retail, and multi-family residential developments to locate in a linear pattern along both sides of a major arterial; and (c) large expanses of low density, single-family dwelling development.

### Use

The specific purpose for which land or a building is designated, arranged, intended, or for which it is or may be occupied or maintained.

### **Utilities or Public Utilities**

enterprises or facilities serving the public by means of an integrated system of collection, transmission, distribution, and processing facilities through more or less permanent physical connections between the plant of the serving entity and the premises of the customer. Included are systems for the delivery of natural gas, electricity, and telecommunications services.

### Visioning

A process of citizen involvement to determine values and ideals for the future of a community and to transform those values and ideals into manageable and feasible community goals.

### Volcanic Hazard Areas

Areas subject to pyroclastic flows, lava flows, and inundation by debris flows, mudflows, or related flooding resulting from volcanic activity.

### Voluntary Stewardship Program

An alternative to traditional GMA for protecting critical areas in areas of agricultural activity, codified at RCW 36.70A.700-760.

### Wetland or Wetlands

areas that are inundated or saturated by surface water or ground water at a frequency and duration sufficient to support, a prevalence of vegetation typically adapted for life in saturated soil conditions. Wetlands generally include swamps, marshes, bogs, and similar areas. Wetlands do not include



13: Implementation and Monitoring

♥ Definitions ♥

### Preface

- 1 Contents
- 2 Land Use
- 3 Rural
- 4 Natural Resource Lands
- 5 Environment
- 6 Shoreline
- 7 Housing
- 8 Transportation
- 9 Utilities
- 10 Capital Facilities
- 11 Economic

  Development
- 12 Climate and Resiliency
- 13 Implementation

Appendices

those artificial wetlands intentionally created from non-wetland sites, including, but not limited to irrigation and drainage ditches, grass-lined swales, canals, detention facilities, wastewater treatment facilities, farm ponds, and landscape amenities, or those wetlands created after July 1, 1990, that were unintentionally created as a result of the construction of a road, street, or highway. Wetlands may include those artificial wetlands intentionally created from non-wetland areas created to mitigate conversion of wetlands.

### Zone and Zoning District

A legislatively defined and enacted policy, including standards, a detailed map and other criteria, all of which control and define areas of physical development of the county or any part thereof or any detail thereof and which are classified by the zoning ordinance as available for certain uses and unavailable for certain other uses.

### Zoning

The demarcation of an area by ordinance (text and map) into zones and the establishment of regulations to govern the uses within those zones (commercial, industrial, residential) and the location, bulk, height, shape and coverage of structures within each zone.

350



2025-2045

### 13: Implementation and Monitoring

Referenced/ Related
Skagit County
Documents

### Preface

- 1 Contents
- 2 Land Use
- 3 Rural
- 4 Natural Resource
- 5 Environment
- 6 Shoreline
- 7 Housing
- 8 Transportation
- 9 Utilities
- 10 Capital Facilities
- 11 Economic

  Development
- 12 Climate and Resiliency
- 13 Implementation

**Appendices** 

## Appendix B

## Historical Context and Comprehensive Planning Background

## Referenced/ Related Skagit County Documents

The following documents were used in the development and implementation of the Comprehensive Plan, but are not part of the Comprehensive Plan:

- Housing Needs Assessment, March 1993
- Low Income Needs Assessment, Community Action of Skagit County, 2017
- Community Needs Assessment, Community Action of Skagit County, 2024
- Coordinated Water System Plan Regional Supplement, 2000
- Skagit County Population, Housing and Employment Growth Allocations Methodology,
   2023
- Transportation Systems Plan/ Programs
- Skagit Transit Transit Development Plan, 2024-2029
- Comprehensive Solid Waste Management Plan, 2017
- Countywide Planning Policies, 2024
- Growth Projections, July 2014; Updated, September 2015
- Growth Projections Summary of Methods and Results, July 2014
- Skagit Countywide UGA Open Space Concept Plan, September 2009
- Comprehensive Parks and Recreation Plan, 2022
- Guemes Island Ferry 14-year Capital Plan, 2024-2037
- Guemes Island Ferry Operations and Service Study Plan, 2021
- Road Segment and Intersection Concurrency Report, 2023
- 6-year TIP, 2024-2029
- County Road Inventory, 2020
- Private Road Inventory, 2020
- Skagit County Housing Action Plan, 2017
- Comprehensive Economic Development Strategy (CEDS) 2024-2029



## Plan

2025-2045

13: Implementation and Monitoring

Linking the Past to the Present ♥

### Preface

- 1 Contents
- 2 Land Use
- 3 Rural
- 4 Natural Resource Lands
- 5 Environment
- 6 Shoreline
- 7 Housing
- 8 Transportation
- 9 Utilities
- 10 Capital Facilities
- 11 Economic

  Development
- 12 Climate and Resiliency
- 13 Implementation

**Appendices** 

352

## Linking the Past to the Present

The Skagit Valley was inhabited for thousands of years before the arrival of settlers in the 19th Century. The cession of tribal lands through the Point Elliot Treaty of January 22, 1855 greatly changed traditional Native Americans' ways and beliefs. Land titles and surveys were alien ideas to the customs of Native Americans, but were basic to the farmers settling in the valley. A fern-covered prairie on March's Point seems to have been the site of the first white settlement. By 1870, other new settlements were located elsewhere in the Flats, although there was still very little development. Construction of dikes enabled the growth of farming on the rich delta land. By 1890 railroads were instrumental in supporting the farming, logging, and mining industries, featuring a line from Portland, Oregon, to Anacortes. During the 1890s, two north-south lines were completed through the county, connecting it with Seattle and Vancouver. By 1901, the east-west line was extended from Hamilton through Concrete and into Rockport.

The Skagit River has played an important role in the history of Skagit County. Tribal settlements were located near salt water and along the rivers. For new settlers in the logging business, the Skagit provided the means to transport timber, although logjams hindered activity until 1889. By 1890, most of the land next to water had been logged off, and operations moved further inland using animals and machines to transport timber.

The River and Sound also furnished an abundance of resources. Salmon provided an important food source for the early tribal peoples. Commercial fishing by new settlers began in the 1890s with the building of fish-processing plants and by 1900, clams and oysters were also being canned. By the turn of the century, however, over-fishing had reduced available stocks and experiments with fish hatcheries sought to supplement dwindling fish runs. Over the next thirty years, canneries continued to be productive in Anacortes. When the commercial fishing industry declined, other marine industries emerged, such as boat-building and recreational boating. Today, the Anacortes and La Conner marinas are among the largest in the State of Washington. Skagit County separated from Whatcom in 1883. In 1884, La Conner was established as the temporary county seat with its established port and considerable population. The county's first newspaper, the Skagit News, garnered sufficient support to make Mount Vernon as the county seat and a vote later in 1884 confirmed the change.

## Comprehensive Planning Timeline

Following is an overview of Skagit County's comprehensive planning between 1965 and the adoption of its first comprehensive plan under the Growth Management Act (GMA):

March 1965 Skagit County adopts its first Comprehensive Plan.

**September 1968** Comprehensive Plan is amended.



13: Implementation and Monitoring

Substitution Comprehensive Comprehensive Planning Timeline Substitution

### Preface

- 1 Contents
- 2 Land Use
- 3 Rural
- 4 Natural Resource Lands
- 5 Environment
- 6 Shoreline
- 7 Housing
- 8 Transportation
- 9 Utilities
- 10 Capital Facilities
- 11 Economic

  Development
- 12 Climate and Resiliency
- 13 Implementation

Appendices

353

1970 - 1980	Sphere-of-Influence agreement passed. County/city cooperative efforts define lands surrounding city limits.
1973	Resource Management begins with adoption of large tract zoning requirements for agriculture lands.
December 1973	North Central District Plan is adopted.
September 1974	Northwest District Plan is adopted.
August 1975	Islands District Plan is adopted.
1976	First forestry large tract requirements are passed.
1979	Five acre rural zoning district is adopted.
July 1979	Southwest and South Central District Plans are adopted.
April 1981	Resolution 8854 is passed enabling Joint Sphere of Influence agreements with cities.
June 1981	Amendment to Resolution 8854 is passed.
June 1981	Resolution 9312 is passed adopting Joint Sphere of Influence areas.
May 1982	Eastern District Plan is adopted.
1987	Ordinance No. 11158 established a Memorandum of Understanding to initiate joint comprehensive planning with Swinomish Tribe.
February 1990	Board of County Commissioners direct Skagit County Department of Planning and Community Development to review and recommend changes to district policies, including the recommendation of county-wide Comprehensive Plan policies.
1990	Formal establishment of environmental review SEPA co-lead status in the interim urban growth areas.
April 1990	Growth Management Act passes House and Senate.
June 1990	Growth Management Act planning team established.
July 1990	Growth Management Act of 1990 formally adopted.
September 1990	Vision for the Future, Vol. I published. Beginning of educational media campaign encouraging citizen participation in the Comprehensive Plan updating process. Thirty thousand (30,000) tabloid copies carried by Skagit Valley newspapers.
October 1990 - March 1991	Comprehensive Plan Policy Review and Update. Twenty-six community-wide meetings generated approximately 1,500 community values, statements and proposed policies.
April 1991	A Vision for the Future, Vol. II published. Contained County's GMA Progress Report and update on watershed and shoreline plans, wetlands, natural resource

areas, interim urban growth areas, and building permit information.



13: Implementation and Monitoring

Substitution Comprehensive Comprehensive Planning Timeline Substitution

### Preface

- 1 Contents
- 2 Land Use
- 3 Rural
- 4 Natural Resource Lands
- 5 Environment
- 6 Shoreline
- 7 Housing
- 8 Transportation
- 9 Utilities
- 10 Capital Facilities
- 11 Economic

  Development
- 12 Climate and Resiliency
- 13 Implementation

Appendices

354

July 1991	Passage of Re-engrossed House Bill 1025 requiring that policies be compatible with both city and County Comprehensive Plans.
October 1991	Public Hearing on proposed Draft Comprehensive Plan Policies.
October 1991	Planning Commission holds six policy study sessions over six months with
March 1992	County and city staff to review public comment and recommendations for changes to existing Comprehensive Plan policies as proposed on October 14, 1991 in draft form.
March 1992	Second Draft Comprehensive Plan County-wide Regional Policy document sent to all interested parties, 1,500 participants on the GMA mailing list, and outside agencies for review and comment.
April 1992	Public Hearing to take formal public testimony regarding proposed countywide Regional Comprehensive Plan policies.
April 1992	Citizen Participation Newsletter mailed. Provided an update on GMA and comprehensive planning policy development and discussed upcoming citizen participation opportunities.
July 1992	Adoption of the Skagit County Countywide Planning Policies by County and cities.
September 1992	Informational Update Public Meetings (September 21, 23 and 30th). To discuss the development of and encourage citizen participation in the Housing, Forestry, Rural, Utilities, and Mineral Elements for Skagit County's Comprehensive Plan. Citizen Advisory Committee (CAC) application forms made available through media and meetings.
October 1992	Citizen Participation Newsletter mailed throughout Skagit County informing readers of the Board of County Commissioner's appointments to the Skagit County Comprehensive Plan Element Citizen Advisory Committees.
October 1992	Citizen Advisory Committee Orientation meeting held.
October 1992 - August 1993	Ongoing Citizen Advisory Committee meetings for the Rural, Housing, Forestry, Agriculture, Utilities and Mineral elements.
December 1992	In the winter of 1992, county-city discussions began relating to the establishment of Interim Growth Areas.
July 1993	Adopting Temporary Interim Zoning for Unincorporated Skagit County which established 5 acre minimum lot sizes for multi-family residential, residential, residential reserve and rural intermediate zoning districts.
September 1993	Citizen Participation Newsletter mailed. Information on upcoming citizen participation opportunities. Update on County activities on urban growth areas, land use designations, CAC activities, additional comprehensive plan elements

and the environmental review process on proposed Comprehensive Plan.



### 13: Implementation and Monitoring

ComprehensivePlanning Timeline

### Preface

- 1 Contents
- 2 Land Use
- 3 Rural
- 4 Natural Resource Lands
- 5 Environment
- 6 Shoreline
- 7 Housing
- 8 Transportation
- 9 Utilities
- 10 Capital Facilities
- 11 Economic Development
- 12 Climate and Resiliency
- 13 Implementation

Appendices

355

September 1993	Growth Management Act and State Environment Policy Act (SEPA) Comprehensive Plan informational meetings held in Concrete, Fidalgo Island and Mount Vernon.
October 1993	Passage of Ordinance 15038 adopting Interim Urban Growth Areas.
November 1993	Citizen Advisory Committee Open House for community review of proposed comprehensive plan element policies on rural, forestry, minerals, housing and agriculture.
December 1993	Planning Commission study session on proposed Comprehensive Plan Policies.
1994	County ordinance recognizes Swinomish Tribal Community, the Upper Skagit, and the Sauk-Suiattle Tribes as sovereign governments which created a government to government relationship.
January 1994	A Vision for the Future, Vol. III published. Forty-five thousand (45,000) copies included in all newspapers within Skagit County. Provided an overview of the Draft Environmental Impact Statement (DEIS), a programmatic, non-project approach used to address the impacts of anticipated population increases in Skagit County consistent with Growth Management Act requirements. Department invites comments on the alternatives presented in the DEIS. Timeline outlined additional opportunities for public comment during the comprehensive plan adoption process.
January 1994	Draft Environmental Impact Statement (DEIS) is published.
January 1994	Planning Commission Study Session on Land Use Designation Element held.
January 1994	Planning Commission Study Session on Draft Environmental Impact Statement (DEIS).
January 1994	Planning Commission Public Hearing on Draft Land Use Element and DEIS.
February 1994	Planning Commission Study Session on review of Citizen Advisory Committee (CAC) draft Natural Resource Conservation Element.
February 1994	Planning Commission Public Hearing on Natural Resource Conservation Element.
March 1994	Adoption of Ordinance 15280 amending Ordinance 15038 regarding Interim UGAs.
March 1994	Planning Commission Study Session to review Public Hearing public comments and staff report.
March 1994	Planning Commission Public Hearing on Planning Commission proposed Natural Resource Conservation Element (Agriculture, Forestry and Minerals).
April 1994	Planning Commission Study Session for deliberations and recommendations on Agriculture, Forest and Mineral elements.
April 1994	Planning Commission Study Session to review Citizen Advisory Committee's Draft Urban Growth Areas, Rural and Housing Elements



2025-2045

Planning Timeline∜

### Preface

- 1 Contents
- 2 Land Use
- 3 Rural
- 4 Natural Resource Lands
- 5 Environment
- 6 Shoreline
- 7 Housing
- 8 Transportation
- 9 Utilities
- 10 Capital Facilities
- 11 Economic Development
- 12 Climate and Resiliency
- 13 Implementation

Appendices

April 1994	Planning Commission Public Hearing on Urban Growth Area, Rural and Housing Elements.
April 1994	Planning Commission Study Session to review Citizen Advisory Committee Draft Utility and Transportation Elements.
April 1994	Planning Commission Public Hearing on Citizen Advisory Committee Draft Capita Facilities, Utilities and Transportation Elements.
May 1994	Planning Commission Study Session to deliberate on public comments and testimony on UGA draft element policies and CAC proposed Rural and Housing policies.
May 1994	Passage of Ordinance 15372 extending Temporary Interim Zoning Regulations.
May 1994	Planning Commission Study Session on review of public comments and staff report.
May 1994	Planning Commission Public Hearing on Utility and Transportation Elements.
May 1994	Planning Commission Study Session on deliberations and recommendations on Forest Resource Element.
May 1994	Planning Commission Study Session to consider and begin deliberations on Capital Facilities Element.
May 1994	Planning Commission Study Session to review and deliberate on proposed Mineral Element.
June 1994	Planning Commission Study Session to review and deliberate on proposed Capita Facilities Element.
June 1994	Planning Commission Study Session for deliberations and recommendations on proposed Mineral Element.
June 1994	Publication of Final Environmental Impact Statement for the Land Use Element.
June 1994	Copies of the policies of the Natural Resource Conservation Element, Rural, UGA Housing, Transportation, and Utilities Element available for comment.
June 1994	Planning Commission Study Session on UGA policy document.
June 1994	Citizen Participation Newsletter mailed. Informed public of upcoming dates on the Comprehensive Plan proposed element policy documents.
June 1994	Passage of Ordinance No. 15432 authorizing the collection of impact fees.



### 13: Implementation and Monitoring

Comprehensive
Planning Timeline

#### Preface

- 1 Contents
- 2 Land Use
- 3 Rural
- 4 Natural Resource Lands
- 5 Environment
- 6 Shoreline
- 7 Housing
- 8 Transportation
- 9 Utilities
- 10 Capital Facilities
- 11 Economic

  Development
- 12 Climate and Resiliency
- 13 Implementation

**Appendices** 

357

July 1994 A Vision for the Future, Vol. IV published. Forty-eight thousand (48,000) copies included in all Skagit County newspapers. Tabloid presented information on the proposed Land Use Element, plan concept, objectives and designations; the Environmental Impact Statement for the proposed Land Use Element; a summary of land use actions which are part of proposal, maps of proposed Urban Growth Areas and Rural Villages; and the Executive Summary of the Skagit County Planning Commission Proposed Comprehensive Plan Element Policy document. Invited public and agency comments on the Final Environmental Impact Statement.

July 1994 Planning Commission Study Session to discuss the process and timeline for reviewing public comments and written correspondence on proposed Comprehensive Plan Elements.

July 1994 Public Hearings on July 11 and 12 on the Final Environmental Impact Statement for the Land Use Element and the Planning Commission Proposed Comprehensive Plan Element Policy Document.

August 1994 All written correspondence on the Final Environmental Impact Statement for the Land Use Element of Skagit County's Comprehensive Plan and the Skagit County Planning Commission Proposed Comprehensive Plan Element Policy document are made available to the Planning Commission and public. Materials photocopied included all letters received during the extended comment period of June 17, 1994 through July 29, 1994.

August 1994 All exhibits submitted at the Skagit County Planning Commission Public Hearings on July 11 and 12, 1994 on the Final Environmental Impact Statement for the Land Use Element for Skagit County's Comprehensive Plan and Skagit County Planning Commission Proposed comprehensive Plan Element Policy Document made available to Planning Commission and public.

**August 1994** Planning Commission Study Sessions on the Economic and Utility elements and on Urban Growth Areas.

**September 1994** Planning Commission Study Sessions on Urban Growth Areas, and the Rural and Forestry Elements.

October 1994 Publication of the Skagit County Planning Commission Revised Comprehensive Plan Element Policy Document and Revised Land Use Element.

**October 1994** Planning Commission Study Sessions on the Rural, Transportation, and Land Use Elements.

November 1994 Planning Commission Study Sessions on the Land Use Element.

**December 1994** Planning Commission Study Sessions on Rural Villages.

January 1995 Planning Commission Study Session on Land Use Element, Goal B.

**January 1995** Planning Commission Study Session on Environment and Capital Facilities Elements.



### 13: Implementation and Monitoring

Substitution Comprehensive Planning Timeline Substitution

### Preface

- 1 Contents
- 2 Land Use
- 3 Rural
- 4 Natural Resource Lands
- 5 Environment
- 6 Shoreline
- 7 Housing
- 8 Transportation
- 9 Utilities
- 10 Capital Facilities
- 11 Economic Development
- 12 Climate and Resiliency
- 13 Implementation

Appendices

358

January 1995	Public Hearing on Environment, Economic Development and Capital Facilities Elements.
January 1995	Planning Commission Study Session to review public comments and written correspondence on Environment, Economic Development and Capital Facilities Elements.
February 1995	Planning Commission Study Sessions on the Environment, Capital Facilities and Economic Elements.
March 1995	Planning Commission Study Sessions on draft elements of the Comprehensive Plan.
April 1995	Planning Commission Study Sessions to review draft Comprehensive Plan and Final Environmental Impact Statement (FEIS) on Skagit County's Comprehensive Plan and Land Use Element.
May 1995	Review of the draft Planning Commission Review Copy of the Comprehensive Plan, Map Portfolio and Addendum to the Final EIS.
May 1995	Release of above documents for a 30 day comment period.
May 1995	Determination of Non-Significance and adoption of existing environmental documents (to consider draft elements of the Comprehensive Plan on Natural Resource Conservation)
May 1995	Notice of Availability on the Addendum to the FEIS for the Land Use Element of the Comprehensive Plan
July 1995	Planning Commission Study Session to review and discuss Skagit County's 6 year Transportation Improvement Plan
August – December 1995	Planning Commission reviews Public Comments of draft Comprehensive Plan
November 1995	Board of Commissioners' adoption of Revised IUGAs, moving boundaries to existing city limits.
December 1995	Planning Commission completes review of draft Comprehensive Plan
February 1996	Critical Areas Ordinance before Planning Commission
February - April 1996	Planning Commission review of Critical Areas Ordinance
April 1996	Draft Critical Areas Ordinance
May 1996	Board of County Commissioner public hearing on draft CAO
May 1966	Critical Areas Ordinance adopted
May 1996	Addendum to EIS issued on Skagit County classification and designation of



13: Implementation and Monitoring

ComprehensivePlanning Timeline

#### Preface

- 1 Contents
- 2 Land Use
- 3 Rural
- 4 Natural Resource Lands
- 5 Environment
- 6 Shoreline
- 7 Housing
- 8 Transportation
- 9 Utilities
- 10 Capital Facilities
- 11 Economic

  Development
- 12 Climate and Resiliency
- 13 Implementation

**Appendices** 

Natural Resource Lands Planning Commission reviews public comments on Natural Resource Lands. June-July 1996 deliberates and forwards recommendation Planning Commission holds public hearing and recommends approval of July 1996 Countywide planning policies Board of County Commissioners holds public hearing on draft Natural Resource August 1996 Lands Ordinance and map August 1996 Board of County Commissioners approves amendments to Countywide Planning **Policies August-October** Interlocal Agreements re: Urban Growth Areas executed between County and 1996 cities of Anacortes, Burlington, Mount Vernon, Sedro-Woolley, and La Conner September 1996 Natural Resource Lands Ordinance adopted November 1996 Draft 1996 Comprehensive Plan and Draft Supplemental Environmental Impact Statement made available for public review and comment December 1996 Planning Commission public hearing on Draft 1996 Comprehensive Plan and Draft Supplemental Environmental Impact. January – March Planning Commission conducts twice a week study sessions to review public 1997 comment on the Draft Plan and DSEIS. March 1997 Planning Commission forwards recommendation on Comprehensive Plan to Board of County Commissioners. April 1997 In early April 1997, the Board of County Commissioners after review of the Planning Commission's recommendation identified several issues that warranted further public debate and remanded the draft Plan back to the Planning Commission for additional public review and comment. Later in April 1997, the Planning Commission conducted a public hearing on the draft Plan, reviewed public comment and written correspondence, deliberated and forwarded a revised Plan to the Board of County Commissioners for review and action. May 1997 In May 1997, the county issued the FSEIS on the draft Plan. On May 19, 1997 the

Board of County Commissioners reviewed the Planning Commission's

16550 initially adopting this Comprehensive Plan.

recommended draft Plan, deliberated, made revisions and passed Ordinance No.

June 1996 Board of County Commissioners and Planning Commission hold public hearing on

359



- 13: Implementation and Monitoring
- ♥ Visioning Process

### Preface

- 1 Contents
- 2 Land Use
- 3 Rural
- 4 Natural Resource Lands
- 5 Environment
- 6 Shoreline
- 7 Housing
- 8 Transportation
- 9 Utilities
- 10 Capital Facilities
- 11 Economic

  Development
- 12 Climate and Resiliency
- 13 Implementation

**Appendices** 

360

## **Visioning Process**

From the fall of 1990 through the spring of 1991, citizens worked at home and at public workshops to voice their visions for the future. Participants across the county said they wanted to preserve high quality of life, strive for government efficiency, support economic opportunities, increase housing choices, ensure that transportation facilities and services are available to serve the development at time of occupancy and use (concurrency), provide for an efficient land use pattern, preserve rural, resource, and ecologically fragile areas for future generations, respect property rights, and maintain opportunities for citizen participation and involvement throughout Skagit County's planning process.

### Historical Public Involvement

From the start of the GMA era, the County embraced the GMA requirement for "early and continuous" public involvement. This included a wide-ranging visioning process, creation of citizens' advisory committees for the key plan elements, newsletters and media articles, videotapes, and presentations and briefings to community and interest groups. A detailed list of major public involvement activities leading to adoption of the 1997 Comprehensive Plan may be found in Appendix B.

Since the Plan was first adopted, the County has used the Planning Commission as the primary focus for public outreach and communication. This is true in the 2016 Comprehensive Plan Update process as well, where the Board of County Commissioners instructed the Planning & Development Services department to work directly with the Planning Commission in developing the 2016 Update proposal, ensuring that the Planning Commission had the opportunity to vet major elements of the proposal before releasing the completed draft for formal public review and comment.

Community planning processes for Bayview Ridge, South Fidalgo Island, Alger, and Hamilton involved appointed advisory committees, as did the Envision Skagit 2060 50-year visioning process. The County has recognized the Guemes Island Planning Advisory Committee (GIPAC) as the community-based representative for subarea planning for Guemes Island. Natural resource advice is provided in part by the Agricultural Advisory Board and the Forest Advisory Board. Other advisory committees have worked on such issues as mineral resource lands, Master Planned Resorts, and the Shoreline Master Program update.

As time goes on, the County employs a wide range of outreach procedures such as open houses, community meetings, social media, and the Skagit County website to reach the community. For the 2016 update, the Board of County Commissioners established a scope of work that focused on making required updates and completing the update on time. The plan elements receiving the most attention—Transportation, Housing, and Rural—were discussed at workshops



### 13: Implementation and Monitoring

Scitizen Advisory
Committees in the
Development of the
1997 Plan

### Preface

- 1 Contents
- 2 Land Use
- 3 Rural
- 4 Natural Resource Lands
- 5 Environment
- 6 Shoreline
- 7 Housing
- 8 Transportation
- 9 Utilities
- 10 Capital Facilities
- 11 Economic

  Development
- 12 Climate and Resiliency
- 13 Implementation

**Appendices** 

with the Planning Commission in the spring of 2015. Four additional community outreach meetings were held in 2015 in Concrete, Fidalgo Island, Edison, and Big Lake. The County released the 2016 Update proposal for public review and comment in March 2016 and the Planning Commission held hearings in April 2016.

# Citizen Advisory Committees in the Development of the 1997 Plan

# Natural Resource Conservation

### Agricultural

Andy Anderson, Earl Angevine, Cheryl Bishop, Allen Bush, Serena Campbell, Chuck Dynes, Carolyn Kelly, Roger Knutzen, Jim Koetje, Don Kruse, Carl Loeb, Danny Miller, Joe Von Moos, Marvin Omdal, Lyle Wesen, Don Wick, Chip Wiles (Staff: Rob Knable, Kraig Olason)

### Forestry

Greg Arris, Donna Butler, Dave Chamberlain, Jim Chu, Don Van Etten, Jim Harris, James Karcher, Paul Kreigel, Doyle McClure, Ken Osborn, Tim Raschko, George Shelton, Gerald Steel, Keith Wyman, (Staff: Jim Cahill)

### Mineral

Garth Anderson, Doug Argo, Mike Crawford, Doug Dillenberger, Mark Hitchcock, Kenny Portis, Dick Threet, Rick Van Pelt, Shirley Viscalla (Staff: Pat Bunting)

### Rural

Mike Adkinson, Gary Arentzen, Dr. Herbert Goldston, Dean Hayes, Sr., Willard Hendrickson, Gary Jones, Susan Meyer, Carol Oglesbee, Louis Requa, Ed Stauffer, Paul Taylor, Andrea Xaver (Staff: Gary Christensen)

### Housing

Kathleen Brown, Susan Corsden, Cecelia Johnson, Al Jongsma, Brian McGuiness, Judy Montoya, Geneal Posey-Fox, Stephen Story, José Viscalla, Mike Youngquist (Staff: Edwyna Fong)

### Utilities

Peter Avondo, Martin Corin, Gary Dickinson, Jerry Kaufman, Marianne Kooiman, Jim Loop,



13: Implementation and Monitoring

Servision Skagit 2060: looking forward 50 years

#### Preface

- 1 Contents
- 2 Land Use
- 3 Rural
- 4 Natural Resource Lands
- 5 Environment
- 6 Shoreline
- 7 Housing
- 8 Transportation
- 9 Utilities
- 10 Capital Facilities
- 11 Economic

  Development
- 12 Climate and Resiliency
- 13 Implementation

Appendices

362

Kelley Molstad, Linda Storbakken, Craig Swenter, John Weiss (Staff: Pat Bunting)

### Transportation

Bob Boudinot, Bill Carlisle, Robert Eakins, James Falk, Dale Fisher, Harland Forrest, Steve Hood, Donald Hoye, Chuck McConnell, Bruce Wells (Staff: Jim Cahill)

### Economic

Ruth Aven, Peter Avondo, Dan Davis, Don Fero, Dave Hedlin, Stewart Jones, Patsy Martin, Kelley Molstad, Danielle Mullen, Ian Munce, Harry Ota, Pat Pearce, John Piazza, Don Slocum, Bill Taylor, Bob Vozar, Don Wick, Bert Williamson (Consultant: Eric Hovee, Staff: Edwyna Fong)

### Environment

Dave Chamberlain, John Day, Woody Deryckx, Lorna Ellestad, Elsa Gruber, Ranger Kidwell-Ross, Anita Klein, Roger Knutzen, Bobbi Krebs-McMullen, George McFadden, Brian McGuiness, Ian Munce, Allan Olson, Bill Reinard, Jim Scott, Paul Taylor, Don Van Etten, Don Wick, Margaret Yeoman, Nancy Paine-Donovan (Facilitator: Claire S. Reiner, Staff: Gary Christensen, Oscar Graham, Edwyna Fong)

### **Environment Technical Advisory Committee**

Jon Aarstad, Jim Beaster, Martha Bray, Dave Brookings, Kurt Buchanan, Jim Chu, Mike Davison, Terry Doran, David Fredrick, Noel Gilbrough, Jerry Heller, Carolyn Kelly, Steve Nissley, Terry Nyman, Bill Paleck, Britt Pfaff, Zoë Pfahl, Ann Remsburg, Alice Schisel, Brad Spangler, Art Stendal, Terry Stevens, Gary Voorman, Larry Wasserman

# Envision Skagit 2060: looking forward 50 years

Many of these same themes were reinforced by a planning and visioning process the County undertook between 2009 and 2012 called Envision Skagit 2060. Envision Skagit was a collaborative process intended to identify long-term opportunities and challenges facing residents and communities in Skagit County over the next 50 years. The process received assistance from numerous local partner organizations and was funded with two federal grants and local in-kind contributions from participating organizations;

Skagit County launched the project with the help of a Steering Committee consisting of 18 community leaders representing cities, towns, tribes, and the Port of Skagit, conservation organizations and agencies and the farm and forestry sectors, and Skagit Valley College. The



13: Implementation and Monitoring

Envision Skagit 2060: looking forward 50 years \$\\$

### Preface

- 1 Contents
- 2 Land Use
- 3 Rural
- 4 Natural Resource
- 5 Environment
- 6 Shoreline
- 7 Housing
- 8 Transportation
- 9 Utilities
- 10 Capital Facilities
- 11 Economic

  Development
- 12 Climate and Resiliency
- 13 Implementation

**Appendices** 

363

project also drew on the knowledge of four Technical Committees consisting of experts in the fields of agriculture, forestry, ecology, economic development and growth management;

The project made extensive use of a 12-member Citizen Committee consisting of a broad cross-section of Skagit County residents selected from an applicant pool by the Board of County Commissioners and the Mayors of Anacortes, Burlington, La Conner, Mount Vernon and Sedro-Woolley acting as the GMA Steering Committee;

The Envision Skagit Citizen Committee worked between September 2010 and June 2011 to develop its recommendations. The Citizen Committee engaged in extensive information gathering and public outreach activities during that time, meeting with dozens of local elected officials and business and community leaders, making site visits throughout the county, and sponsoring more than a dozen community visioning sessions and open houses in communities throughout the county.

The Envision Skagit Citizen Committee's Final Report and Recommendations were released in October 2011. The recommendations emphasize the following key goals and policies consistent with the existing Comprehensive Plan:

- Encourage the majority of new population growth in cities and towns, which have the infrastructure and financial resources to provide urban services.
- Protect and sustain Skagit County's Natural Resource Lands and industries, and its environmental resources and open spaces, which contribute significantly to the County's economy and unique quality of life.
- Support rural communities and economies, maintain rural character, and discourage urban sprawl into rural lands.
- Address the housing and transportation needs of the current and future populations through sound regional planning; and
- Maintain a strong economy by ensuring adequate land for current and future industrial development at Bayview Ridge.

The Committee's recommendations regarding Bayview Ridge and protecting industrial land for the future were instrumental in generating support for the countywide industrial lands inventory and for significant policy changes at Bayview Ridge, which downplayed future residential development in favor of a stronger focus on industrial development. Amendments to the Bayview Ridge Subarea Plan made by the County in 2013 and 2014 increased the amount of land available for development in the Bayview Ridge-Light Industrial zone by nearly 300 acres.



13: Implementation and Monitoring

Servision Skagit 2060: looking forward 50 years

### Preface

- 1 Contents
- 2 Land Use
- 3 Rural
- 4 Natural Resource Lands
- 5 Environment
- 6 Shoreline
- 7 Housing
- 8 Transportation
- 9 Utilities
- 10 Capital Facilities
- 11 Economic

  Development
- 12 Climate and Resiliency
- 13 Implementation

**Appendices** 

The State of Washington recognized Envision Skagit with a 2012 Governor's Smart Communities Award for Excellence in Comprehensive Planning. The Board of County Commissioners in February 2013 acknowledged the contributions to the project of more than 50 community leaders and a much larger number of members of the general public.

At that ceremony, the Board noted that the Envision Skagit recommendations reinforce key goals, themes, and policies contained in the current Skagit County Comprehensive Plan, which has evolved through more than 50 years of community planning in Skagit County and has involved countless Skagit County residents serving on the Planning Commission and citizen advisory committees and otherwise contributing to the development of the plan.



# Comprehensive Plan

2025-2045

13: Implementation and Monitoring

♦ Contents

### Preface

- 1 Contents
- 2 Land Use
- 3 Rural
- 4 Natural Resource Lands
- 5 Environment
- 6 Shoreline
- 7 Housing
- 8 Transportation
- 9 Utilities
- 10 Capital Facilities
- 11 Economic

  Development
- 12 Climate and Resiliency
- 13 Implementation

Appendices

365

# Appendix C Transportation Element Technical Appendix

# Contents

Introduction	355
Transportation System Inventory	356
Streets, Roads + Highways	356
Non-Motorized Transportation	375
Transit	380
Water + Air	385
Freight	395
Rail	396
Adopted Level of Service Standards (LOS)	400
Arterials	400
Intersections	408
Skagit County Ferry	408
Transit	408
Actions to Meet LOS Standards	409
Travel Forecast	410
Travel Demand Model	410
Land Use Forecasts	410
Travel Forecasts	414
Forecasts for Other Modes	414
State and Local System Needs	416
Baseline Assumptions	416
Baseline Capacity Needs	416
Bridges	418
Non-motorized Transportation Needs	418



# Comprehensive Plan

2025-2045

13: Implementation and Monitoring

♥ Exhibit List ♥

### Preface

- 1 Contents
- 2 Land Use
- 3 Rural
- 4 Natural Resource Lands
- 5 Environment
- 6 Shoreline
- 7 Housing
- 8 Transportation
- 9 Utilities
- 10 Capital Facilities
- 11 Economic

  Development
- 12 Climate and Resiliency
- 13 Implementation

Appendices

366

Ferry Needs	418
Transit Needs	418
20-year Project List (2016-2036)	419
Non-Motorized Transportation	427
Transportation Demand Management (TDM) Strategies	440
Skagit County Ferry	440
Ridesharing Programs	444
Other Programs	446
Financing Plan	447
County Financing Plan	447
Funding and Finance Plan	459
Intergovernmental Coordination	465
Legislation	465
RTPO Structure and Process	466
Regional Transportation Planning	466
Referenced Plans	469
Maps	470
Exhibit List	
Exhibit 1. County Road Miles by Functional Classification	213
Exhibit 2. County Public Road Miles by ADT Range by Functional Class	
Exhibit 3. 2014 and 2036 Forecasted Traffic Volumes (2014-2036)	
Exhibit 4: Skagit County Future Transportation Revenues, 2022 to 2036 (2015\$)	
Exhibit 1. Federal Functional Classification	
Exhibit 2. Miles of County Public Roads by Federal Functional Class	
Exhibit 3. Miles of State Highways by Federal Functional Class	361
Exhibit 4. County Road Miles by Functional Classification	
Exhibit 5. Road Miles by Average Daily Traffic (ADT)	368
Exhibit 6. County Public Road Miles by ADT Range by Functional Class	369



# Comprehensive Plan 2025-2045

13: Implementation and Monitoring

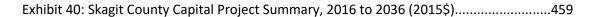
### Preface

- 1 Contents
- 2 Land Use
- 3 Rural
- 4 Natural Resource Lands
- 5 Environment
- 6 Shoreline
- 7 Housing
- 8 Transportation
- 9 Utilities
- 10 Capital Facilities
- 11 Economic Development
- 12 Climate and Resiliency
- 13 Implementation

Appendices

367

Exhibit 7. County Public Road Miles by ADT Range by Functional Class	370
Exhibit 8. Percent VMT by Functional Class	371
Exhibit 9. County Public Roads Pavement Type by Federal Functional Class	372
Exhibit 10. Pavement Type (in Miles)	373
Exhibit 11. Means of Transportation to Work	376
Exhibit 12. Skagit Transit Fixed Route Passenger Boardings	381
Exhibit 13. Skagit Transit Commuter Routes Passenger Boardings	382
Exhibit 14. M/V Guemes Physical Characteristics	386
Exhibit 15. Total Vehicle Ridership by Month 2006-2013	389
Exhibit 16. Total Passenger Ridership by Month 2006-2013	390
Exhibit 17. Freight Volumes by FGTS Class	396
Exhibit 18. Northern Santa Fe Railroad Tracks in Skagit County	397
Exhibit 19. State Ferry LOS Standards	102
Exhibit 20. 1960-2040 Population Growth	112
Exhibit 21. Initial Population Growth and Distribution Allocation	113
Exhibit 22. Initial Employment Growth and Distribution Allocation4	114
Exhibit 23. 2014 and 2036 Forecasted Traffic Volumes	117
Exhibit 24. Project Locations	120
Exhibit 26. 20-year Transportation Capital Projects, 2016-364	120
Exhibit 27. Capital Project Cost Summary4	126
Exhibit 28. Skagit County Park and Ride Lots	145
Exhibit 29: Skagit County Transportation Historical Revenues, 2005 to 2014 (YOE\$)	148
Exhibit 30: Historical and Future Property Tax Revenue, 2005 to 2036	149
Exhibit 31: Historical and Future Revenues from Other Local Sources, 2005 to 2036	150
Exhibit 32: Historical and Future Revenues from State Fuel Tax Distributions, 2005 to 2036	3451
Exhibit 33: Historical and Future Revenues from Other State Funds, 2005 to 2036	152
Exhibit 34: Historical and Future Revenues from Federal Sources, 2005 to 2036	153
Exhibit 35: Historical and Future Revenues from Ferry Tolls, 2005 to 2036	154
Exhibit 36: Skagit County Transportation Historical Expenditures, 2005 to 2014 (YOE\$)4	155
Exhibit 37. 20-year Transportation Programs and Capital Projects	158
Exhibit 39: Skagit County Revenues Available for Capital Projects under Desired Future Sta Maintenance and Operations, 2016 to 2036 (2015\$)	ite





# Comprehensive Plan

2025-2045

13: Implementation and Monitoring

♥ Exhibit List ♥

### Preface

- 1 Contents
- 2 Land Use
- 3 Rural
- 4 Natural Resource Lands
- 5 Environment
- 6 Shoreline
- 7 Housing
- 8 Transportation
- 9 Utilities
- 10 Capital Facilities
- 11 Economic
  Development
- 12 Climate and Resiliency
- 13 Implementation

Appendices

368



13: Implementation and Monitoring

♦ Exhibit List ♦

### Preface

- 1 Contents
- 2 Land Use
- 3 Rural
- 4 Natural Resource Lands
- 5 Environment
- 6 Shoreline
- 7 Housing
- 8 Transportation
- 9 Utilities
- 10 Capital Facilities
- 11 Economic

  Development
- 12 Climate and Resiliency
- 13 Implementation

**Appendices** 

# 1.0 Introduction

Transportation is an important issue that affects people's daily life and influences the local, regional and state economy, the overall quality of life, and the environment. Other factors, such as land use and development patterns, influence the overall design, funding, and efficiency of the transportation system. A safe, efficient, and cost effective transportation system is an important issue for Skagit County. The periodic Comprehensive Plan Update is an opportunity to analyze the existing system, identify needs, develop funding and strategies for implementation, and establish policies that meet the desires and needs of the County.

The Transportation Element Technical Appendix for Skagit County's 2016 Comprehensive Plan Update addresses several of the GMA requirements for transportation planning including:

- System Inventory
- Level of Service (LOS) Standards
- Travel Forecast
- State and Local System Needs
- Transportation Improvement Program and Financing Plan
- Non-motorized Transportation



13: Implementation and Monitoring

♥ Exhibit List ♥

#### Preface

- 1 Contents
- 2 Land Use
- 3 Rural
- 4 Natural Resource Lands
- 5 Environment
- 6 Shoreline
- 7 Housing
- 8 Transportation
- 9 Utilities
- 10 Capital Facilities
- 11 Economic

  Development
- 12 Climate and Resiliency
- 13 Implementation

**Appendices** 

370

# 2.0 Transportation System Inventory

The starting point for the development of a transportation systems plan is to inventory and summarize the usage of the transportation facilities, services, and programs. Some discussion is made below on all types of transportation in the County. Much more detail is presented for those facilities, services, and programs that are under the jurisdiction and responsibility of the County (i.e. County road system and Guemes Island Ferry).

# 2.1 Streets, Roads + Highways

The most important component of the overall transportation system in Skagit County is the network of streets, roads and highways that traverse the County. This network, under the jurisdiction of various governmental entities, functions as one interconnecting transportation system. This network is used primarily to accommodate auto and truck traffic, as well as transit and non-motorized modes, in the movement of people and goods within and through Skagit County.

### Jurisdictional Breakdown

The jurisdiction over the surface transportation system of Skagit County is divided among several different agencies. All state highways and Interstate 5 (I-5) are under the jurisdiction of Washington State Department of Transportation (WSDOT). City streets are under the jurisdiction of the eight different cities or towns in the County. There are also private roads, forest service roads, and roads under Indian tribal jurisdiction (Swinomish, Upper Skagit, and Sauk tribes). The largest amount of surface mileage belongs to the County road system under the jurisdiction of Skagit County. Each of these various jurisdictions has the responsibility to maintain and improve their own streets, roads and highways, and each generally will have its own set of road standards or something similar.

Map 1 show the overall street, road, and highway inventory in Skagit County. The state and interstate highways (shown in shades of green) provide the backbone for the overall system. The County road network (shown in red) provides for both access and the movement of goods and services. The major city streets are shown in black.

I-5 is the central north/south link in Skagit County, with SR-9, SR-11 (Chuckanut Drive) and SR-530 (Rockport to Snohomish County) also providing north/south connections. In the east/west direction, SR-20 is the central link crossing through six of the eight cities and towns of Skagit County. Other east/west highways making shorter connections are SR-536 (Memorial Highway),



13: Implementation and Monitoring

♥ Exhibit List ♥

#### Preface

- 1 Contents
- 2 Land Use
- 3 Rural
- 4 Natural Resource Lands
- 5 Environment
- 6 Shoreline
- 7 Housing
- 8 Transportation
- 9 Utilities
- 10 Capital Facilities
- 11 Economic

  Development
- 12 Climate and Resiliency
- 13 Implementation

**Appendices** 

371

SR-538 (College Way), and SR-534 connecting Conway and Lake McMurray. While the state and federal highway system provides a basic structure for the surface transportation system in Skagit County, it is the extensive nature of the county road system itself that truly fills out the overall interconnecting County-wide network.

The County maintains an inventory of mileage figures for streets, roads and highways in Skagit County were by federal functional classification (FFC). Approximately 800 miles of publicly owned and maintained County roads and 275 miles of private roads currently exist in the County. Of the 800 miles of public roads in the County approximately 108 miles are classified as urban. Exhibit 7 identifies the miles of road by functional class and the total number of county owned roads.

### **Federal Functional Classifications**

Travelers are not concerned with which jurisdiction owns and operates the transportation system when making travel choices. What is important from both a traveler's viewpoint and a systems planning viewpoint is how the various streets, roads and highways actually function in carrying traffic. Since 1976, the Federal Highway Administration has required local jurisdictions to functionally classify streets, roads, and highways to be eligible for funding programs. The State of Washington also has similar requirements. The federal functional classification of local streets and County roads has become a planning tool locally as well. Road standards and other local programs are structured around this functional classification.

The U.S. Department of Transportation updated the Federal Functional Class (FCC) system in 2013. However, Skagit County utilizes the system in place before 2013 based on WA State Law. Exhibit 6 identifies the current FFC system used by Skagit County.

Exhibit 6. Federal Functional Classification

FCC Description	FCC Code				
Rural					
Rural Interstate	01				
Rural Other Principal Arterial	02				
Rural Minor Arterial	06				
Rural Major Collection	07				
Rural Minor Collector	08				
Rural Local Access	09				



13: Implementation and Monitoring

♥ Exhibit List ♥

#### Preface

- 1 Contents
- 2 Land Use
- 3 Rural
- 4 Natural Resource Lands
- 5 Environment
- 6 Shoreline
- 7 Housing
- 8 Transportation
- 9 Utilities
- 10 Capital Facilities
- 11 Economic

  Development
- 12 Climate and Resiliency
- 13 Implementation

**Appendices** 

372

FCC Description	FCC Code
Urban	
Urban Interstate	11
Urban Other Freeways/Expressways	12
Urban Other Principal Arterial	14
Urban Minor Arterial	16
Urban Collector	17
Urban Minor Collector	18
Urban Local Access	19

Source: WSDOT, 2015; BERK, 2015

The federal government's functional classification system divides each County into "urban" and "rural" designations, and has a classification scheme to categorize all the streets, roads, and highways within each. Cities within "urban areas" over 5,000 in population are required by the federal government to functionally classify their streets based on the urban classifications. Streets in the smaller cities and towns are included in the rural functional classification system that covers all areas outside of "urban areas". All but one of the rural classifications have an equivalent classification in the urban system.

In Skagit County there are four incorporated cities of greater than 5,000 in population which have designated "urban areas." These cities are Mount Vernon, Burlington, Sedro-Woolley and Anacortes. Because these "urban areas" sometimes extend beyond the city limit boundaries, a small portion of the County road system lies within the "urban areas" and the affected roads are given urban classifications. There are four other cities and towns that are less than 5,000 in population and not considered urban in the FCC system, but that are considered urban under the Skagit County Comprehensive Plan and State Growth Management Act: Concrete, La Conner, Lyman and Hamilton.

The FHWA and WSDOT review the Functional Classification System in conjunction with RTPO/MPO's who receive input from the County. This Map is updated and maintained by WSDOT on an ongoing basis throughout the year incorporating any changes as needed. This interactive map can be viewed online at

http://www.wsdot.wa.gov/mapsdata/travel/hpms/functionalclass.htm

Within the transportation system, the roads, highways, and, in some cases, city and town streets are categorized into a hierarchy of classifications for the purpose of channelizing traffic



13: Implementation and Monitoring

♥ Exhibit List ♥

#### Preface

- 1 Contents
- 2 Land Use
- 3 Rural
- 4 Natural Resource Lands
- 5 Environment
- 6 Shoreline
- 7 Housing
- 8 Transportation
- 9 Utilities
- 10 Capital Facilities
- 11 Economic

  Development
- 12 Climate and Resiliency
- 13 Implementation

Appendices

373

throughout the County. The classifications are further divided between urban and rural designations. Long trips would tend to be channelized onto the highest classified facilities, while short trips may simply take the most direct route to the destination. Looking at it in another way, the highest classifications focus on mobility (efficiently getting from one location to another) while the lowest focus on access to property. The middle classifications provide both mobility and access. Since the system works as an interconnecting network, it is probable that an individual trip could involve the use of several facilities with various classifications.

There are different factors that come into play in the designation of an appropriate classification for a specific road or highway. The most important is the nature of the traffic that is served. For instance, a sizable portion of the traffic on SR-20 west of I-5 has an origin or destination outside the County. Thus, it should receive a high classification. Some of the other factors that come into play are the physical qualities of the existing facility, traffic level, and spacing (distance between parallel roads of the same classification). There are also parameters as to the percentage of the total county system that should fall under each classification. Based on the Federal Functional Classifications listed on page 5 above, each classification is described below:

The FCC system is divided into the following functional classifications including urban and rural designations for each classification:

Interstates (01, 11). Per FHWA guidance, "Interstates are the highest classification of Arterials and were designed and constructed with mobility and long-distance travel in mind." Designated Interstate Highways. I-5 is the only designated Interstate in Skagit County. Within the Mount Vernon, Burlington, and Sedro-Woolley Urbanized Area it is considered an Urban Interstate and outside of this it is considered a Rural Interstate.

**Urban Other Freeways/Expressways (12).** Other Freeways/Expressways are described as follows by FHWA: "the roads in this classification have directional travel lanes are usually separated by some type of physical barrier, and their access and egress points are limited to on- and off-ramp locations or a very limited number of at-grade intersections." Skagit County managed roads do not have any freeways or expressways. Based on State functional classification maps, portions of SR 20 are considered Other Freeways/Expressways, generally at Farm to Market Road and westward towards Anacortes, though some stretches are also considered Other Principal Arterial.

Other Principal Arterial (02, 14). Other Principal Arterials "serve major centers of metropolitan areas, provide a high degree of mobility and can also provide mobility through rural areas. Unlike their access-controlled counterparts, abutting land uses can be served directly." From WSDOT's Functional Classification Map it can be seen principal arterials in Skagit County include most portions of SR-20 west and east of I-5, Riverside Drive, S Burlington Boulevard, Anderson Road,



13: Implementation and Monitoring

♥ Exhibit List ♥

### Preface

- 1 Contents
- 2 Land Use
- 3 Rural
- 4 Natural Resource Lands
- 5 Environment
- 6 Shoreline
- 7 Housing
- 8 Transportation
- 9 Utilities
- 10 Capital Facilities
- 11 Economic

  Development
- 12 Climate and Resiliency
- 13 Implementation

Appendices

374

and South La Venture Road. Within the area managed by Skagit County Public Works, 0.5 roads are considered Principal Arterials

Minor Arterial (06, 16). Based on Federal Functional Class descriptions: "Minor Arterials provide service for trips of moderate length, serve geographic areas that are smaller than their higher Arterial counterparts and offer connectivity to the higher Arterial system. In an urban context, they interconnect and augment the higher Arterial system, provide intra-community continuity and may carry local bus routes." Spacing also comes into play in the designation of minor arterials. The main minor arterials in Skagit County are SR-20 east of SR 9 and roads in and around the Airport such as Peterson Road, Josh Wilson Road, Avon Allen Road and portions of Farm to Market Road, both of which provide inter-county connections. March's Point Road is classified as an urban minor arterial. (It is within the Anacortes "urban area.") The oil refineries and deepwater port activities there provide the traffic generation to justify this high classification.

Major/Urban Collectors (07, 17). The heart of the County road system is comprised of the two collector classifications, major and minor. The major collectors serve various traffic generators not served by arterials and link these generators to cities, towns and arterial routes. "Generally, Major Collector routes are longer in length; have lower connecting driveway densities; have higher speed limits; are spaced at greater intervals; have higher annual average traffic volumes; and may have more travel lanes than their Minor Collector counterparts." Some of the important major collectors are SR 9, Cook Road, Fir Island Road, Best/Farm to Market Road, La Conner-Whitney Road, Rosario Road, McLean Road, Bow Hill Road, and Avon Allen/Ershig Road. Many of the Major Collectors are in the agricultural area of the county. It is interesting to note that two of the state routes, SR-534 and SR-9 are classified as major collectors rather than the higher classifications because of their traffic level and function.

Minor Collectors (08, 18). The minor collectors complete the interconnecting network in the County by linking local roads, other small communities, and the rural hinterland to the road and highway system of the County. Examples of minor collectors are Beaver Marsh Road, Calhoun Road, Lake Cavanaugh Road, and Samish Island Road.

**Locals (09, 197)**. All other county roads not classified at a higher level are called "local" roads, "local access" roads, or simply "locals". Their primary purpose is to provide access to adjacent land. Local Roads "are not intended for use in long distance travel, except at the origin or destination end of the trip, due to their provision of direct access to abutting land."

As you move up the list of classifications, the traffic volumes and speeds increase. Typically, a local access road has a low volume and a posted speed of 25 MPH to 35 MPH. On the other end, a major collector has a high number of vehicles traveling the road and is posted from 35 MPH to



13: Implementation and Monitoring

♥ Exhibit List ♥

### Preface

- 1 Contents
- 2 Land Use
- 3 Rural
- 4 Natural Resource Lands
- 5 Environment
- 6 Shoreline
- 7 Housing
- 8 Transportation
- 9 Utilities
- 10 Capital Facilities
- 11 Economic

  Development
- 12 Climate and Resiliency
- 13 Implementation

Appendices

375

50 MPH. The functional classification of a road is often used to determine eligibility for certain types of state and federal funding.

Within the County public road system, exclusive of private roads and those managed by WSDOT and the cities, out of about 800 total road miles there are about 157 miles of rural major collectors, about 153 miles of rural minor collectors, about 374 miles of rural local roads, and about 108 miles of several urban classifications. This information is depicted in Exhibit 7 and Exhibit 9.

Exhibit 7. Miles of County Public Roads by Federal Functional Class

Federal Functional Class	Miles
Rural Minor Arterial	9.4
Rural Major Collector	156.6
Rural Minor Collector	153.1
Rural Local Access	373.6
Urban Other Principal Arterial	0.5
Urban Minor Arterial	17.6
Urban Collector	13.9
Urban Minor Collector	5.0
Urban Local Access	71.4
Total	801.1

Source: Skagit County, 2015. \*Note: difference due to rounding.

Exhibit 8. Miles of State Highways by Federal Functional Class

Hwy	Functional Class	Miles
I-5	Interstate	24.97
SR-9	Minor arterial & major collector	29.15
SR-11	Major collector	14.11
SR-20	Other freeway & other principal minor arterial	74.59
SR-20	Minor arterial	11.94
SR-20 Spur	Other freeway & other principal arterial	7.78
SR-530	Major collector	14.96



# Comprehensive Plan

2025-2045

13: Implementation and Monitoring

♥ Exhibit List ♥

### Preface

- 1 Contents
- 2 Land Use
- 3 Rural
- 4 Natural Resource Lands
- 5 Environment
- 6 Shoreline
- 7 Housing
- 8 Transportation
- 9 Utilities
- 10 Capital Facilities
- 11 Economic

  Development
- 12 Climate and Resiliency
- 13 Implementation

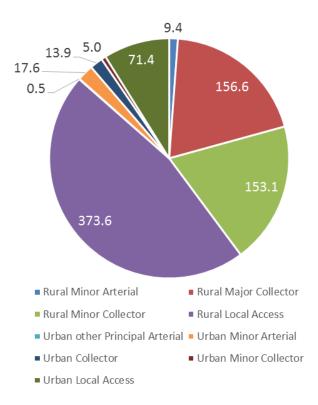
**Appendices** 

376

Hwy	Functional Class	Miles
SR-534	Major collector	5.08
SR-536	Minor arterial	5.38
SR-538	Minor arterial	3.67
	Total	191.63

Source: WSDOT, 2015

Exhibit 9. County Road Miles by Functional Classification



Source: Skagit County, 2015

# **Trucking & Freight Routes**

The Washington Department of Transportation (WSDOT), with the assistance of the Association of Washington Cities (AWC) and the County Road Administration Board (CRAB) classifies roadways, freight railroads and waterways within Washington as the State's Freight and Goods Transportation System (FGTS). The classifications are updated periodically and the most recent



13: Implementation and Monitoring

♥ Exhibit List ♥

#### Preface

- 1 Contents
- 2 Land Use
- 3 Rural
- 4 Natural Resource Lands
- 5 Environment
- 6 Shoreline
- 7 Housing
- 8 Transportation
- 9 Utilities
- 10 Capital Facilities
- 11 Economic

  Development
- 12 Climate and Resiliency
- 13 Implementation

**Appendices** 

377

FGTS report was completed in early 2016. The CRAB is required to develop and maintain a County Freight and Goods System (CFGS) to provide consistent data for designation and classification of the FGTS. The FGTS system for Skagit County and its cities is shown on Map 2.

The WSDOT FGTS designation has three major objectives:

- To identify critical roadway segments for freight and goods movement in the State of Washington.
- To identify which of these critical segments have not been constructed and maintained to standards which are compatible with this role (i.e. "all-weather road").
- To estimate the costs of bringing segments up to a reasonable standard for freight and goods movement, and maintain them at this standard over the next 20 years.

The FGTS designations are based on estimates of annual gross tonnage hauled.

- T-1 more than 10 million tons per year
- T-2 4 million to 10 million tons per year
- T-3 300,000 to 4 million tons per year
- T-4 100,000 to 300,000 tons per year
- T-5 at least 20,000 tons in 60 days and less than 100,000 tons per year

For rural Skagit County, the facilities with the highest FGTS designations include the entire length of I-5 (Tier 1), and SR-20 from I-5 to Anacortes (Tier 2 to Anacortes, Tier 3 for the SR20 Spur from Commercial Ave. to the Ferry Terminal). SR-20 from Burlington to Anacortes carries an estimated 10,000,000 annual tonnage and is considered Tier 2. Cook Road from I-5 to Sedro-Woolley is designated as Tier 2. The majority of Skagit County's FGTS designations are within the range of 3,000,000 to 34,000,000 tons per year. The remaining state highways in the County along with a number of County roads are included in the T-4 classification- in the FGTS system. In the cities, the streets receiving FGTS designation tend to be those with the highest functional classifications.

# Scenic Roads & Highways

There are a number of reasons why Skagit County is ripe for the development of a program to help preserve the County's scenic roads and highways. First, Skagit County is less developed than some other counties in Western Washington. Most of the County's natural scenic resources still remain intact. Second, with the mountains on the eastern side, the agricultural fields in the flats, and the islands and the Puget Sound to the western side, the County's road and highway system



13: Implementation and Monitoring

♥ Exhibit List ♥

### Preface

- 1 Contents
- 2 Land Use
- 3 Rural
- 4 Natural Resource Lands
- 5 Environment
- 6 Shoreline
- 7 Housing
- 8 Transportation
- 9 Utilities
- 10 Capital Facilities
- 11 Economic

  Development
- 12 Climate and Resiliency
- 13 Implementation

Appendices

378

traverses some of the most scenic areas in the State. Third, there is a desire by local citizens to try to preserve the rural character of Skagit County. An important aspect of this is the preservation of scenic roads and highways.

There are several programs at the State and Federal level that are currently involved in the preservation of scenic roads and highways. Working in conjunction with these programs would give Skagit County a place to begin in the development of its own program to preserve scenic roads and highways. The current State and Federal programs are reviewed below.

## Washington Scenic and Recreational Highways Program

WSDOT has now combined the Scenic and Recreational Highways Program, the Highway Heritage Program, and local management of the federal Scenic Byways Program (discussed below) into a single Heritage Corridors Program for the State of Washington. One of the approaches of this program is to downplay jurisdictional divisions and focus on the scenic transportation corridors in a comprehensive or unified way. In some cases, the highway or road jurisdiction could change along the corridor, so the involvement of multiple jurisdictions is critical.

Scenic and Recreational Highways were originally designated in the State of Washington in 1967 in response to a desire for the removal of billboards along State highways. In 1991 new formal designation criteria were developed, and in 1993 the Scenic Highway designation list was updated.

There were two highway links in Skagit County on the original list. They are: 1) SR-20 in the eastern part of the County from about three miles east of Sedro- Woolley to the eastern County line, and 2) SR-20 on Fidalgo Island from Sharpe's Corner to Deception Pass. The 1993 additions to the list include: the remainder of SR-20 from Sharpe's Corner to east of Sedro-Woolley; the entire length of SR-9; and Chuckanut Dr/SR-11 from I-5 to the Whatcom County line.

SR20 is now part of the "Cascade Loop" Scenic and Recreational Highway that includes the Whidbey Island Scenic Byway, the North Cascades Scenic Highway, and the Stevens Pass Greenway National Scenic Byway.

I-5 in Skagit County was also recently designated the State's first and only Agricultural Scenic Corridor. Signage identifying the scenic corridor designation was installed in January of 2012. Agricultural Scenic Corridors are those that "showcase the state's historic agricultural areas and promote the maintenance and enhancement of agricultural areas" (RCW 47.39.010). The full description of the designation in the law is: "State route number 5, beginning at the junction with Starbird Road in Snohomish county, thence northerly to the junction with Bow Hill Road in Skagit



13: Implementation and Monitoring

♥ Exhibit List ♥

### Preface

- 1 Contents
- 2 Land Use
- 3 Rural
- 4 Natural Resource Lands
- 5 Environment
- 6 Shoreline
- 7 Housing
- 8 Transportation
- 9 Utilities
- 10 Capital Facilities
- 11 Economic

  Development
- 12 Climate and Resiliency
- 13 Implementation

**Appendices** 

379

county, to be designated as an agricultural scenic corridor with appropriate signage" (RCW 47.39.020(4)).

# **County Road System**

The Skagit County public road system is comprised of over 800 miles of paved and graveled roads that have been established by the Board of County Commissioners as County roads. These roads lie outside of incorporated city boundaries and are the responsibility of the County to build and maintain. In this section, various aspects of the County road system are presented. The tables, figures and appendices displayed here come from a combination of sources, primarily from the County's Roadway Inventory system, Mobility, which houses both the Pavement Management System and the County Roadlog – this is the County's roadway inventory management system. Mobility is an online system provided to Skagit County by Washington State's County Road Administration Board (CRAB). As the information is entered on a continuing basis throughout the year(s), some minor discrepancies are found and corrected in the data, such as road mileage and pavement type. Since County road mileage changes over time, temporal differences often explain the discrepancies.

Detailed listings of all road segments from the Roadlog and from the Pavement Management System are available upon request from Skagit County Public Works.

## **Road Information Systems**

Skagit County has several programs that monitor and maintain road related information in support of its responsibilities for the County road system. These programs all incorporate computerized databases and some include additional analytical tools. Together, these can be referred to as road information systems.

In discussing the road related databases, the first one that needs mentioning is the Mobility. It not only includes the official Roadlog along with various other road inventories, but also includes the database component of broader information programs like the Pavement Management System which monitor and forecasts pavement conditions and the Maintenance Management System (MMS) that tracks road maintenance activities.

## **Mobility**

The most comprehensive County road database is called Mobility. This system was developed and is supported by the County Road Administration Board (CRAB). The System is divided into various inventories including a detailed Roadlog, reference points, traffic collisions, pavements, signs, guardrails, culverts, striping, signals, and street lighting. This system allows for very quick access



13: Implementation and Monitoring

♥ Exhibit List ♥

### Preface

- 1 Contents
- 2 Land Use
- 3 Rural
- 4 Natural Resource Lands
- 5 Environment
- 6 Shoreline
- 7 Housing
- 8 Transportation
- 9 Utilities
- 10 Capital Facilities
- 11 Economic

  Development
- 12 Climate and Resiliency
- 13 Implementation

**Appendices** 

380

to any information in Mobility for any specific road location. It also provides a relatively easy method for creating summary reports on the information contained therein.

The Roadlog is the most important of the inventories of Mobility. It divides every road in the County into individual segments, generally less than one mile in length. The database contains a detailed record for each road segment, including such items as street name, milepost, length, functional class, average daily traffic, and vehicle miles of travel or VMT. The Roadlog in Mobility is the official state road listing for Skagit County and is used to help determine the County's motor vehicle fuel tax allocation.

## **Pavement Management System**

Skagit County has established a program to continuously evaluate and rate the condition of the pavement on all paved roads in unincorporated Skagit County. The rating methodology, the sampling program, the database in which the rating results are kept, and the forecasting capabilities are referred to as the Pavement Management System. Skagit County's Pavement Management System is a component of Mobility.

Like the Roadlog, the Pavement Management System is a road segment based system. The pavement condition of each segment is periodically field checked and rated on several qualities. Several ratings are merged into one "pavement condition rating." The pavement condition rating is an important factor in deciding which roads and road segments are to be scheduled for maintenance or improvement projects.

In addition to the pavement condition rating, there are several other useful data items contained in the PAVEMENT MANAGEMENT SYSTEM database. The data in this system includes road name, milepost, cross streets, segment length, functional class, pavement width, shoulder width, shoulder type, year, pavement type, and year rated.

## **Traffic Count Program**

The Transportation Programs section of the Public Works Department has developed a detailed traffic counts program that monitors the traffic levels on County roads. In this program counts are typically taken for three-day periods in order to establish both daily and hourly variations in traffic. Selected roads are counted monthly throughout the year using a seven-day count period in order for seasonal factors to be developed. Using these seasonal factors, counts can be taken in any week of the year and be converted into accurate estimates of yearly traffic for specific roads or areas, and is commonly known as Average Annual Daily Traffic (AADT).



13: Implementation and Monitoring

♥ Exhibit List ♥

#### Preface

- 1 Contents
- 2 Land Use
- 3 Rural
- 4 Natural Resource Lands
- 5 Environment
- 6 Shoreline
- 7 Housing
- 8 Transportation
- 9 Utilities
- 10 Capital Facilities
- 11 Economic

  Development
- 12 Climate and Resiliency
- 13 Implementation

**Appendices** 

381

The traffic count program has become an excellent tool for monitoring various aspects of traffic on the County road system. Skagit County is currently performing counts for the cities of Anacortes, Burlington, Mount Vernon, and Sedro-Woolley. Once the data is compiled it is sent to the RTPO/MPO to be entered into the regional traffic model, the model being housed and maintained at SCOG.

### **Maintenance Management Program**

A major responsibility of the Public Works Department is to maintain all the County roads. In support of this responsibility, the Department has the Maintenance Management System, a computerized database that monitors all maintenance activities. This system includes inventories of road features, pavement, ditches, and other road related items that impact maintenance activities. It keeps track of staff resources allocated, equipment usage, and material needs based on specific maintenance activities accomplished. The Maintenance Management Program is used as a tool for maintenance activity programming and for budgeting.

### **Service Requests**

In conjunction with both the County's road maintenance program and the traffic safety program, the County has a formalized system to handle road related service requests from the public. Each time information is received from the public that there is a specific problem or need that requires attention, a service request initiated and is then processed in a systematic way. For minor requests that can be easily accommodated, the request is simply carried out right away. For more extensive requests, the requesting citizen is kept up on the request's status through the process. After staff has been assigned to handle the request, the citizen is contacted by staff to discuss the problem, its resolution, and scheduling. Once the request is carried out, the citizen is informed of the final disposition of the request. A customer service feedback form is then sent to the citizen for comments on the quality of the County's service in this matter.

### **Traffic Level**

The County road system is versatile in the types of traffic it accommodates as discussed in the functional classification section. Consequently, there are a great variety of traffic levels seen on the various roads in the system. A good measure for traffic level is the average daily traffic (ADT) on each road segment.

Out of the 800 miles of Skagit County roads, approximately 47% are roads with ADT of under 250 vehicles per day. On the upper end, only 72 miles or 9% of County roadways have ADT levels of 2,000 or higher, and only 8 miles or 1% of County roads have ADT levels of 5,000 plus. A breakdown of road mileage by traffic level is shown in Exhibit 10.



13: Implementation and Monitoring

♦ Exhibit List ♦

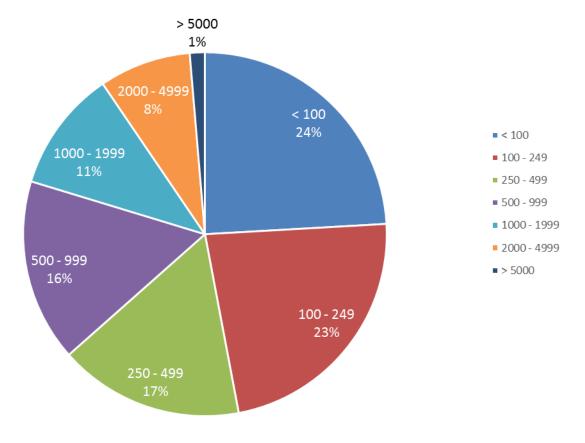
### Preface

- 1 Contents
- 2 Land Use
- 3 Rural
- 4 Natural Resource Lands
- 5 Environment
- 6 Shoreline
- 7 Housing
- 8 Transportation
- 9 Utilities
- 10 Capital Facilities
- 11 Economic

  Development
- 12 Climate and Resiliency
- 13 Implementation

Appendices

Exhibit 10. Road Miles by Average Daily Traffic (ADT)



Source: Skagit County, 2015

More interesting than a simple breakdown of the road system traffic level is an additional breakdown by functional classification. Exhibit 11 clearly shows how the functional classification system works with respect to traffic level. For local access roads, the greatest number of roadway miles fall into the under 100 and the 100-249 ADT groups, and most of the road miles are on roads with under 500 ADT. Moving up the classification scale, minor collectors have the most road mileage in the 500-999 ADT group, while major rural collectors have the most mileage in the 1,000-1,999. Virtually all of the roads with 2,000 or more ADT are major collectors. All of the information in Exhibit 11 is shown in tabular form in Exhibit 12.



# Comprehensive Plan 2025-2045

13: Implementation and Monitoring

♥ Exhibit List ♥

### Preface

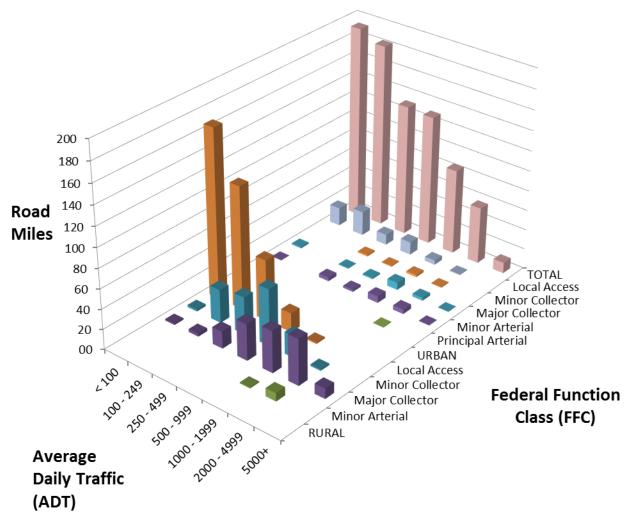
- 1 Contents
- 2 Land Use
- 3 Rural
- 4 Natural Resource Lands
- 5 Environment
- 6 Shoreline
- 7 Housing
- 8 Transportation
- 9 Utilities
- 10 Capital Facilities
- 11 Economic

  Development
- 12 Climate and Resiliency
- 13 Implementation

Appendices

383

Exhibit 11. County Public Road Miles by ADT Range by Functional Class



Source: Skagit County, 2015



13: Implementation and Monitoring

♥ Exhibit List ♥

### Preface

- 1 Contents
- 2 Land Use
- 3 Rural
- 4 Natural Resource Lands
- 5 Environment
- 6 Shoreline
- 7 Housing
- 8 Transportation
- 9 Utilities
- 10 Capital Facilities
- 11 Economic

  Development
- 12 Climate and Resiliency
- 13 Implementation

**Appendices** 

38/

Exhibit 12. County Public Road Miles by ADT Range by Functional Class

Functional Class	< 100	100-249	250-499	500-999	1000-1999	2000-4999	5000+	Totals
Rural								
Minor Rural Arterial (06)	0	0	0	0	1.1	8.3	0	9.4
Major Rural Collector (07)	1.5	3.1	17.2	36.6	41.7	46.2	10.3	156.6
Minor Rural Collector (08)	2.2	33.3	37.3	56.9	22.0	1.5	0	153.2
Local Rural Access (09)	169.1	122.9	61.0	19.1	1.5	0	0	373.6
Urban								
Principal Urban Arterial (14)	0	0	0	0	0	0.5	0	0.5
Minor Urban Arterial (16)	0.3	0	3.7	2.2	6.6	4.6	0.2	17.6
Major Urban Collector (17)	1.4	0	0.7	1.4	7.2	2.9	0.2	13.8
Minor Urban Collector (18)	0	0	1.5	0.8	2.1	0.6	0	5.0
Local Access Urban (19)	18.5	24.3	10.4	13.0	4.3	0.8	0	71.3
Total	193.00	183.60	131.80	130.00	86.50	65.40	10.70	801.00

Source: Skagit County, 2015

The breakdown of the County Road System by functional classification showed that local access roads account for over half of the road mileage. Looking at the road system from a traffic level perspective tracking Vehicle Miles Traveled (VMT) on the system, the local access roads appear to take on much less importance while the major collectors take on increased importance. Local roads account for only about 15% of the daily VMT (ADT X road length) on the road system while the major collectors account for nearly 59% of total VMT. (See Exhibit 13.) Minor collectors account for 17%, and urban roads account for 14% of daily VMT.



13: Implementation and Monitoring

♥ Exhibit List ♥

#### Preface

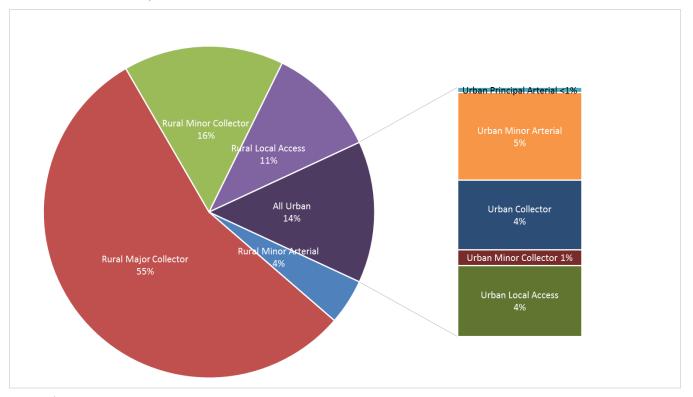
- 1 Contents
- 2 Land Use
- 3 Rural
- 4 Natural Resource Lands
- 5 Environment
- 6 Shoreline
- 7 Housing
- 8 Transportation
- 9 Utilities
- 10 Capital Facilities
- 11 Economic

  Development
- 12 Climate and Resiliency
- 13 Implementation

**Appendices** 

385

Exhibit 13. Percent VMT by Functional Class



Source: Skagit County, 2015

Neither average daily traffic nor daily VMT data shows the whole picture of traffic on the County Road System because there is a relatively strong seasonal component in many parts of the County. The seasonal trend in Skagit County is generally for the traffic to be the lowest in the winter months and the highest in the summer months.

The seasons of the year have a systematic effect on traffic flow in Skagit County. Traffic volumes are typically below average in January and above average in August each year. Due to the seasonal effect on traffic volumes, traffic engineers must apply a seasonal adjustment factor when summarizing annual traffic data. The seasonal factor adjusts the days of short-term traffic monitoring to the year as a whole.

### **Pavement Characteristics**

There are four road surface treatment types used on the County road system: bituminous surface treatment (BST), also known as chip seal; asphalt concrete pavement (ACP), or simply asphalt; Portland cement concrete (PCC), or simply concrete; and gravel, abbreviated in the database as



13: Implementation and Monitoring

♦ Exhibit List ♦

### Preface

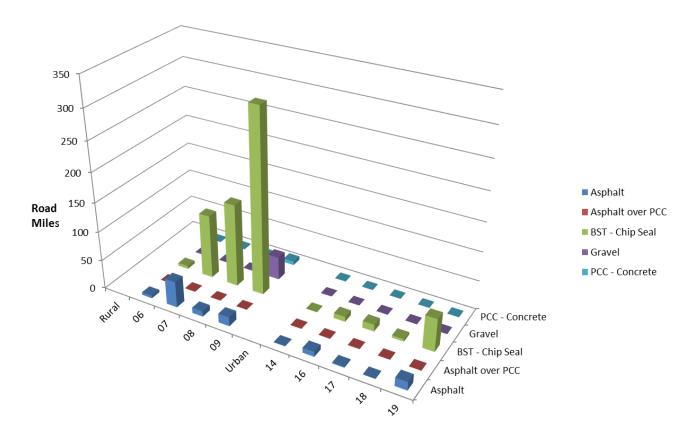
- 1 Contents
- 2 Land Use
- 3 Rural
- 4 Natural Resource Lands
- 5 Environment
- 6 Shoreline
- 7 Housing
- 8 Transportation
- 9 Utilities
- 10 Capital Facilities
- 11 Economic

  Development
- 12 Climate and Resiliency
- 13 Implementation

Appendices

GRV. The chip seal surface treatment is where the surface is oiled, chip rock is spread, and the combination is allowed to set and harden with the help of the normal traffic on the road. See Exhibit 14 and Exhibit 15.

Exhibit 14. County Public Roads Pavement Type by Federal Functional Class



Source: Skagit County, 2015



13: Implementation and Monitoring

♥ Exhibit List ♥

#### Preface

- 1 Contents
- 2 Land Use
- 3 Rural
- 4 Natural Resource Lands
- 5 Environment
- 6 Shoreline
- 7 Housing
- 8 Transportation
- 9 Utilities
- 10 Capital Facilities
- 11 Economic

  Development
- 12 Climate and Resiliency
- 13 Implementation

**Appendices** 

387

Exhibit 15. Pavement Type (in Miles)

Туре	Miles
Gravel	40.2
BST – Chip Seal	649.5
Asphalt	101.6
Concrete	9.7
Total	801.0

Source: Skagit County, 2015

Chip seal is by far the most common surface treatment for County roads. Of the 800 total County road miles, 650 or more than 81 percent are paved with chip seal. The next highest is asphalt with 101 miles of road surface. About 40 road miles have a gravel surface. Only about 9.7 County road miles have a concrete surface.

Exhibit 14 provides a summary of pavement type by functional class. While the major collectors are fairly evenly split between asphalt and chip seal surfaces (73 miles to 99 miles), the vast majority of minor collectors are chip seal (169 miles to 11 for asphalt). Concrete and gravel make up a very small portion of these classified roads. The pavement surface for local roads is similar to that of the minor collectors with chip seal being the dominant surface type. Virtually all gravel roads in the County are local roads. See Figure 2-5 for a graphic depiction of pavement type by functional class.

# **County Bridges**

In conjunction with its jurisdiction over the County road system, the County is also responsible for providing and maintaining the various bridges on County roads. Currently there are 110 highway bridges. Skagit County has 45 bridges that are at least 50 years old. Of those 45 bridges, 8 are 70 years or older and 2 are over 80 years old, built in 1930.

The largest bridge is the Rainbow Bridge with its 500-foot span across the Swinomish Channel. Some of the other large bridges include the Dalles Bridge and the Government Bridge along Concrete Sauk Valley Road, with spans of 300 and 225 feet respectively; the Skagit River Bridge on Cascade River Road at Marblemount, with a 280-foot span; and, the South Fork Bridge on Fir Island Road, with a 186 foot span. Fifty-four of the County's bridges have a span over 50 feet, thirteen of them over 100 feet. Six County bridges have a span under 20 feet. The greatest width of any County bridge is 37.2 feet.



13: Implementation and Monitoring

♥ Exhibit List ♥

#### Preface

- 1 Contents
- 2 Land Use
- 3 Rural
- 4 Natural Resource Lands
- 5 Environment
- 6 Shoreline
- 7 Housing
- 8 Transportation
- 9 Utilities
- 10 Capital Facilities
- 11 Economic

  Development
- 12 Climate and Resiliency
- 13 Implementation

Appendices

Annually the County prepares a bridge report in compliance with WAC 136-20-060. This report summarizes Skagit County's bridge inspection program, focusing on the Engineer's recommendations as to replacement, rehabilitation, repair, and load restrictions on the County's deficient bridges and identifies possible projects that may be included on the County's six-year transportation improvement program. The County also inspects several City bridges upon request. As time allows the Parks Department pedestrian bridges are inspected. The most recent report prepared in 2014, shows:

- Construction of the Davis Slough Bridge on South Skagit Highway was completed.
- Federal funding was increased to replace the BNSF Railroad Overpass on Old Hwy 99; design is in progress.
- Currently, Skagit County has 6 structurally deficient bridges:
  - BNSF Railroad Overpass: Deck, Superstructure, Substructure Rated Poor
  - Anacortes Ferry Dock: Superstructure Rated Poor
  - Guemes Island Ferry Dock sufficiency rating: Superstructure Rated Poor
  - Friday Creek Bridge: Deck Rated Poor
  - Thomas Creek Bridge: Deck Rated Poor
  - Samish River Bridge: Deck Rated Serious

Three of the six structurally deficient bridges have funding allocated to have them repaired or replaced.

Currently, Skagit County has 15 functionally obsolete bridges. Functional obsolescence is assessed by comparing the existing design of each bridge to current standards. A bridge can be categorized functionally obsolete a number of different ways, including: substandard bridge widths, low vertical clearance that can lead to repeated damage from over height trucks, load-carrying capacity, or flood potential.

The other local agency bridges inspected are all in good condition. The Town of Concrete's bridge, Baker River Bridge, is listed as Functionally Obsolete and is load restricted at 10 to 28 Tons depending on axle layout.



13: Implementation and Monitoring

♥ Exhibit List ♥

#### Preface

- 1 Contents
- 2 Land Use
- 3 Rural
- 4 Natural Resource Lands
- 5 Environment
- 6 Shoreline
- 7 Housing
- 8 Transportation
- 9 Utilities
- 10 Capital Facilities
- 11 Economic

  Development
- 12 Climate and Resiliency
- 13 Implementation

**Appendices** 

389

# 2.2 Non-Motorized Transportation

The two modes of travel which have traditionally been considered as non-motorized transportation are bicycle and pedestrian travel. Sometimes equestrian travel is included as well. These modes represent important travel options, but the planning for and development of facilities to accommodate them has generally not been a priority in the past. Future transportation decisions in Skagit County should include consideration for the accommodation of non-motorized travel needs.

# Non-motorized Transportation Use

With respect to bicycling, national, university, and municipal studies show that there are essentially three or four types of bicyclists based on experience or frequency or types of facilities used:

- National Studies on Experience: 1) children and inexperienced riders; 2) casual adult riders; and, 3) experienced riders. While children and inexperienced riders tend to ride close to home and casual adult riders tend to do off-street travel and recreational riding, experienced adult-riders are comfortable riding in vehicular traffic and tend to gravitate to the quickest, most direct routes to their destination. While only about 20% of the riders fit into this experienced group, they account for close to 80% of the total miles traveled on bicycles.
- A McGill University Study of 2,000 cyclists identified: dedicated cyclists (motivated by speed, predictability and flexibility that bike trips offer), path-using cyclists (fitness and recreation using continuous path), fair-weather utilitarians (ride in good weather), and leisure cyclists (prefer bike paths and ride for pleasure and avoid traffic).
- Portland and Ashland Oregon studies found four categories: the strong and the fearless, the enthused and the confident, the interested but concerned (afraid of automobiles), and nonriders.

Detailed information on pedestrian activities in Skagit County does not currently exist. However, according to the 2008 North Sound Travel Survey, walking accounted for 5.8% of all trips within Skagit County. The Skagit Council of Governments (SCOG) also performed the first non-motorized transportation counts in the fall of 2014 at key locations. SCOG performed bicycle and pedestrian counts at key locations for three days from September 30th through October 2, 2014 from 7-9am and again from 4-6pm. The counts do not address overall mode share for pedestrians and bicyclists, but indicate pedestrian and bicycle activity at specific locations. In total 473 bicyclists



13: Implementation and Monitoring

♥ Exhibit List ♥

#### Preface

- 1 Contents
- 2 Land Use
- 3 Rural
- 4 Natural Resource Lands
- 5 Environment
- 6 Shoreline
- 7 Housing
- 8 Transportation
- 9 Utilities
- 10 Capital Facilities
- 11 Economic

  Development
- 12 Climate and Resiliency
- 13 Implementation

Appendices

390

and 1,657 pedestrians were observed. Additional pedestrian and bicycle counts are planned. While the counts do not provide data on County-wide non-motorized travel, they do provide a snapshot of non-motorized travel at the selected locations.

For travel to work, SCOG analysis found walking and bicycling constitute 3.1% of the total trips, while the vast majority of people commute by car, truck or van (90%).

Exhibit 16. Means of Transportation to Work



- Car, truck, or van (90%)
- Public transportation (excluding taxicab) (1.0%)
- Walked (2.4%)
- Bicycle (0.7%)
- Taxicab, motorcycle, or other means (1.3%)
- Worked at home (4.7%)

Source: US Census Bureau, American Community Survey, 2009-13

### **Current Facilities**

Presently, the primary facilities that accommodate non-motorized uses in the unincorporated County are the County roads. Many roads lack adequate shoulder widths making them dangerous for pedestrian use. The same holds true for bicycle use on roads without adequate paved shoulders.

There are a few facilities in the County either built for or specifically designated for non-motorized transportation usage. One is the Padilla Bay Trail. Both bicyclists and walkers can use



13: Implementation and Monitoring

♥ Exhibit List ♥

#### Preface

- 1 Contents
- 2 Land Use
- 3 Rural
- 4 Natural Resource Lands
- 5 Environment
- 6 Shoreline
- 7 Housing
- 8 Transportation
- 9 Utilities
- 10 Capital Facilities
- 11 Economic

  Development
- 12 Climate and Resiliency
- 13 Implementation

**Appendices** 

391

it, but it functions primarily as a recreational trail. The limited inventory of signed on-road bikeways in Skagit County includes portions of the following:

- Bayview-Edison Road
- La Conner- Whitney Road
- McLean Road
- West Big Lake Boulevard

The Skagit County Bike Map (Map 3) is an informational map for the public that identifies existing on and off-street bike routes in the County including regional bike routes. The map classifies routes based on shoulder width and traffic volumes. Major bike routes include the Coast to Salish Route, the Coast to Cascades Route, the Coast Millennium Route, and the Cascade Trail. The existing system of bike routes provides major connections east to west and north to south with links to adjacent counties (Skagit County, 2015).

The Skagit County Walking Trails Map (Map 4) is another informational map for the public that identifies existing walking and trail opportunities in Skagit County and provides basic information for users to locate and use them. The map also highlights trail systems in Anacortes, Burlington, Mount Vernon and at the Port of Skagit (Skagit Council of Governments, 2008).

The County has invested in two unused railroad corridors that provide opportunities for the development of some major non-motorized facilities in the County. One includes parts of an abandoned Burlington Northern Railroad (BNRR) line running north-south along SR-9 between Snohomish County and Sedro-Woolley. It is to be called the Centennial Trail and when completed, will link up to the Centennial Trail in Snohomish County. Construction for the Centennial Trail between Big Rock and Clear Lake is scheduled in 2016-17. Currently a ½ mile section of the trail is open for public use in Skagit County. The other includes a 23-mile stretch of an unused BNRR line between Sedro-Woolley and Concrete which is under a rail banking agreement. (Through rail banking, the right of way is retained, intact, by one jurisdiction. The railroad then retains the right to reacquire the line for rail use in the future.) The Cascade Trail is located on this railroad corridor.

# **Skagit County Non-motorized Transportation Plan**

The Skagit County Non-Motorized Transportation Plan was adopted as Chapter X (10) of the County's Transportation Systems Plan by the Board of County Commissioners in 2004 (Ordinance O20040009), following several years of work. The non-motorized plan is a key component of the



13: Implementation and Monitoring

♥ Exhibit List ♥

#### Preface

- 1 Contents
- 2 Land Use
- 3 Rural
- 4 Natural Resource Lands
- 5 Environment
- 6 Shoreline
- 7 Housing
- 8 Transportation
- 9 Utilities
- 10 Capital Facilities
- 11 Economic

  Development
- 12 Climate and Resiliency
- 13 Implementation

**Appendices** 

transportation element of the Skagit County Comprehensive Plan. Non-motorized plans are essential in the development of programs and funding for a variety of public facilities, including Federal funding support for sidewalks, access to transit activities, trails and road improvement projects. Facilities and issues that involve travel by bicycle, on foot, and to a lesser extent on horseback are addressed and a number of key recommendations are made. The overall long-term goal is to achieve a safe, convenient, cost-efficient and countywide non-motorized transportation system. The Non-motorized Transportation Plan meets policy and legislation direction from the Washington Growth Management Act and the Skagit County Comprehensive Plan, and is consistent with policies adopted by SCOG and the Washington State Department of Transportation.

## **Relationship to Other Plans**

### Skagit County Parks and Recreation Plan

In 2013 Skagit County adopted an updated Parks and Recreation Plan. It was based on a public outreach program of surveys and meetings. In 2011, 353 online survey responses revealed a strong interest in trails:

Nearly all (93%) of the respondents reported their household had used a park facility in the past 12 months. The most popular activities respondents reported household members spending time on were trails in natural areas, trails near where people lived, access to shorelines, and visiting wetlands / viewing wildlife. \*\*\*

When asked what the top four priorities are, respondents reported that trails were the top priority in terms of the uses ... "wilderness trails-non motorized" (1st), followed by "trails near where I live" (2nd), Preservation of natural open space (3rd), and "Shoreline Access" (4th).

When respondents were asked to ranks the most needed facilities, trails, open space and shoreline access were the top priorities.

As a result of public input and an analysis of levels of service, the parks and recreation plan has identified trails among the highest priority projects:



- 13: Implementation and Monitoring
- ♥ Exhibit List ♥

### Preface

- 1 Contents
- 2 Land Use
- 3 Rural
- 4 Natural Resource Lands
- 5 Environment
- 6 Shoreline
- 7 Housing
- 8 Transportation
- 9 Utilities
- 10 Capital Facilities
- 11 Economic

  Development
- 12 Climate and Resiliency
- 13 Implementation

**Appendices** 

393

### Level 1:

- Northern State Recreation Area Trails Plan
- Centennial Trail
- Sares Bluff Trail
   Development
- Clear Lake Improvements
- Skagit Valley Playfields Improvements
- Similk Bay Shoreline Access
- Other Trail
   Development and/or acquisitions

### Level 2:

- Howard Miller Steelhead Park Improvements
- Indoor Recreation Center (gym)
- Evergreen Trail
- Bayview Community
   Park Development
- Northern State Recreation Area Development
- Proposed Shooting/Training Range
- Big Rock Access and Parking
- Other Open Space Development and/or acquisitions
- Other Lake Park
   Development and/or acquisitions

### Level 3:

- Lake Shannon Trail
- Lake Shannon Park Development
- Pressentin Park
   Improvements
- Northern State
   Recreation Area Ball
   Fields
- Grandy Lake Development
- Nichols Bar
   Development
- Sauk Park Development
- Conway Park
   Renovation
- Rexville Overlook
   Development
- Skagit River Interpretive Center at HMSP

### Skagit Regional Transportation Plan

The existing Skagit and Island Metropolitan and Regional Transportation Plan (M/RTP) was completed in 2010 and is currently being updated. The updated plan is anticipated to be adopted in the spring of 2016 before the 2016 Skagit County Comprehensive Plan is adopted. However, with the dissolution of the Skagit-Island RTPO effective July 22, 2015, the updated plan will focus only on the Skagit County region. The multi-modal transportation plan provides a strategic framework for the Skagit region's existing and future transportation needs. A major purpose of the plan is to facilitate cooperation among jurisdictions to identify the highest priority transportation projects along with regional funding and implementation during the 25 year planning period (SCOG, 2010). Non-motorized travel will be a component of the transportation element, and will include a pedestrian and bicycle component that includes collaborative efforts



13: Implementation and Monitoring

♥ Exhibit List ♥

### Preface

- 1 Contents
- 2 Land Use
- 3 Rural
- 4 Natural Resource Lands
- 5 Environment
- 6 Shoreline
- 7 Housing
- 8 Transportation
- 9 Utilities
- 10 Capital Facilities
- 11 Economic

  Development
- 12 Climate and Resiliency
- 13 Implementation

**Appendices** 

394

to identify and designate planned improvements for pedestrians and bicycle facilities and corridors that address and encourage enhanced community access and promote healthy lifestyles (RCW 36.70A.070(6)(a)(vii)).

# 2.3 Transit

There are several types of transit services currently available in Skagit County. On the public side, these can be classified as: 1) general public transit; and 2) Paratransit service for the elderly and handicapped. Both of these services are provided by Skagit Transit, Skagit County's only public transit system. There are also private transit companies providing bus service in Skagit County.

### **General Public Transit**

Skagit Transit was established under RCW 36.57A. The authority was established in 1993 when voters approved a 0.2% local sales tax (\$0.002 per \$1) to support transit service in the Mount Vernon and Burlington areas. Since initial voter approval in 1993, the Public Transit Benefit Area (PTBA), or service area, has expanded to include Anacortes, La Conner, Sedro-Woolley, Lyman, Hamilton, and Concrete. Voters in unincorporated South Fidalgo Island, Shelter Bay, Burlington Country Club, North and Northwest Skagit County, and Big Lake have also been annexed into the PTBA after successful voter initiatives to expand Skagit Transit's service area. In November 2008, voters approved an additional 0.2% sales tax to support transit service in the PTBA. Currently Skagit Transit is supported by a 0.4% sales tax. This equates to \$0.04 for every \$10 spent within the PTBA. Fares as well as capital and operating grants also support the expense of the transit system.

Skagit Transit's fixed route service includes local routes, commuter routes, and flex routes. In 2014, the number of all fixed route passenger boardings (local, commuter, and flex) increased by 10.7% from 2013. See Exhibit 17. Fixed route service is offered along a pattern of streets or routes, operating on a set schedule of pulses from Skagit Station, Chuckanut Park and Ride, March's Point Park and Ride, and other designated transfer locations including Skagit Valley College, 10th Street and Q Avenue in Anacortes, and the Food Pavilion in Sedro-Woolley.

In 2014 there were 19 fixed routes, including 11 local routes, two commuter routes and six flex routes covering 322 miles of streets, roads, and highways. Local fixed routes operated between 5 and 7 days per week. Commuter routes operate between 5 and 6 days per week. Flex routes operate between 2 and 5 days per week (Skagit Transit, 2015).



13: Implementation and Monitoring

♥ Exhibit List ♥

### Preface

- 1 Contents
- 2 Land Use
- 3 Rural
- 4 Natural Resource Lands
- 5 Environment
- 6 Shoreline
- 7 Housing
- 8 Transportation
- 9 Utilities
- 10 Capital Facilities
- 11 Economic

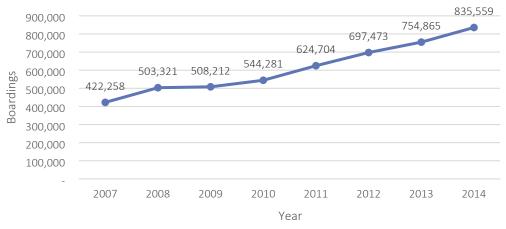
  Development
- 12 Climate and Resiliency
- 13 Implementation

**Appendices** 

395

Exhibit 17. Skagit Transit Fixed Route Passenger Boardings





Source: Skagit Transit, Transit Development Plan, 2015

Commuter Routes - Commuter routes are a special category of fixed route service, and have increased over time flattening out in the last few years; see Exhibit 18. In 2014, Skagit Transit operated two commuter bus routes, the 80X making express trips between Mount Vernon and Bellingham and the 90X making express trips between Mount Vernon and Everett. Commuter bus schedules feature longer stretches of closed-door service and limited stops. Commuter routes also feature peak commute hour scheduling. Whatcom Transit Administration (WTA) and Skagit Transit jointly operate the 80X. In 2014, Island Transit operated commuter bus service from Whidbey and Camano Islands to Mount Vernon and Everett.



13: Implementation and Monitoring

♥ Exhibit List ♥

### Preface

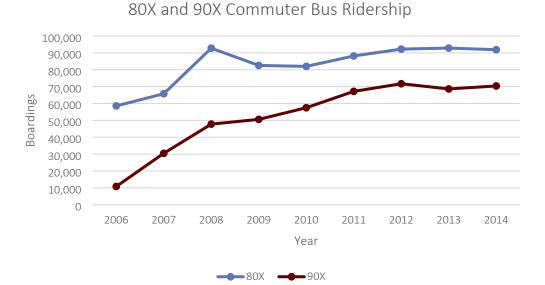
- 1 Contents
- 2 Land Use
- 3 Rural
- 4 Natural Resource Lands
- 5 Environment
- 6 Shoreline
- 7 Housing
- 8 Transportation
- 9 Utilities
- 10 Capital Facilities
- 11 Economic

  Development
- 12 Climate and Resiliency
- 13 Implementation

**Appendices** 

396

Exhibit 18. Skagit Transit Commuter Routes Passenger Boardings



Source: Skagit Transit, Transit System Development Plan, 2015

Flex Routes - Flex routes are another special category of fixed route service. Flex routes operate on a scheduled route designed to travel up to ¾ mile off the main route to pick-up ADA transit clients. Skagit Transit currently has six flex routes. These routes provide transit service to areas of the PTBA not currently serviced by local fixed route buses. Non-ADA passengers are picked up and transported to urban centers and transit hubs. ADA clients are provided curb to curb service or transferred to another ADA transit vehicle. Four of Skagit Transit's Flex Routes began service in September of 2013 (Skagit Transit, 2015)

**Paratransit** (previously referred to as Dial-A-Ride) - provides specialized transportation comparable with Skagit Transit's fixed-route bus service. In 2014, ADA transit boardings increased by 4% from 2013 following a decrease in ridership between 2012 and 2013. This is largely due to the work of Skagit Transit's Travel Trainer who works with ADA clients so that they can begin using fixed route service.

ADA transit is a pre-scheduled service designed for people who are unable to get to the nearest bus stop or use a fixed-route bus. ADA transit is for individuals whose conditions and/or disabilities prevent them from using Skagit Transit's fixed-route buses. To become an ADA transit client, passengers go through an eligibility application and approval process. Curb-to-curb service is provided to most ADA clients within the PTBA service area. ADA transit service is a demand



13: Implementation and Monitoring

♥ Exhibit List ♥

#### Preface

- 1 Contents
- 2 Land Use
- 3 Rural
- 4 Natural Resource Lands
- 5 Environment
- 6 Shoreline
- 7 Housing
- 8 Transportation
- 9 Utilities
- 10 Capital Facilities
- 11 Economic

  Development
- 12 Climate and Resiliency
- 13 Implementation

**Appendices** 

397

response, next-day service. Users are required to call a dispatcher in advance of the trip and inform Skagit Transit of the origin, destination, and time of the trip. It is a shared ride service and clients may be required to remain onboard while other passengers are picked up and dropped off on the way to the rider's destination. ADA transit service operates during the same hours as the fixed routes line it compliments.

Vanpool Program - The Vanpool Program is a service that allows people with long commutes to share the drive to work with others making the same or similar trip. In 2013, vanpool passenger trips increased by 5.7% from 2012 and in 2014 ridership increased by 2% from 2013. Skagit Transit currently has 50 vanpool groups. A vanpool group consists of 5 to 15 individuals with a driver provided from within the vanpool group. Vanpool groups must either start or end their trip in Skagit County. Groups pay a monthly fee and a per-mile charge. Skagit Transit maintains the van and provides fuel and insurance. In 2014, the cumulative sum of the distances ridden by each vanpool passenger totaled 5,770,073 miles.

Major Transit Stations, Transfer Terminals, Park and Ride Lots, and Destinations - Skagit Transit provides services to the following public transportation facilities:

- Skagit Station, Mount Vernon
- Washington State Ferry Terminal & Guemes Island Ferry Terminal, Anacortes
- Alger Park and Ride, Alger
- Chuckanut Park and Ride, Burlington
- March's Point Park and Ride, Anacortes
- South Mount Vernon Park and Ride, Mount Vernon
- Lincoln Creek Park and Ride, Bellingham
- Bellingham Station, Bellingham
- Everett Station, Everett

Skagit Transit provides connections to the following public transportation providers:

- AMTRAK trains Skagit Station
- Greyhound Bus Skagit Station
- Washington State Ferry, Anacortes
- Skagit County Guemes Ferry, Anacortes



13: Implementation and Monitoring

♥ Exhibit List ♥

### Preface

- 1 Contents
- 2 Land Use
- 3 Rural
- 4 Natural Resource Lands
- 5 Environment
- 6 Shoreline
- 7 Housing
- 8 Transportation
- 9 Utilities
- 10 Capital Facilities
- 11 Economic

  Development
- 12 Climate and Resiliency
- 13 Implementation

**Appendices** 

398

- Island Transit Skagit Station & March's Point Park & Ride, Anacortes
- Whatcom Transportation Authority Skagit Station & Bellingham Station
- Everett Transit Everett Station
- Community Transit Everett Station
- Sound Transit Sounder Train/Bus Everett Station

Skagit Transit provides services convenient to most of the public schools within their service area including Skagit Valley College's Mount Vernon Campus. Service is also provided to the hospitals in Anacortes, Mount Vernon and Sedro-Woolley as well as to important government centers such as the Skagit County Courthouse and city and town halls.

Through their partnership and joint operating projects with Island Transit and Whatcom Transit Authority, Skagit Transit service connections are provided to Western Washington University in Bellingham and the University of Washington in Seattle.

Skagit Station is a multi-modal transportation facility owned and operated by Skagit Transit. Skagit Transit leases space to AMTRAK and Greyhound and has plans to lease a deli/concessions area.

### **Private Transit**

Greyhound provides intercity, interstate, and international bus service to Mount Vernon along the I-5 corridor. The Bellair Airporter Shuttle provides 11 round trips from Blaine to Sea-Tac /Seattle Convention Center, and Anacortes –San Juan Islands every day.

### **Relationship to Other Plans**

Skagit Transit Development Plan 2015-2020, http://www.skagittransit.org/assets/1/7/2015-2019\_TDP\_Report.pdf. The following overview is provided in the Transit Development Plan:

Skagit Transit's Six-Year Transit Development Plan (TDP) identifies how the agency will meet state and local long-range priorities for public transportation through capital improvements, operating changes, and other programs. It also addresses how such programs will be funded. The Plan conforms to the State's transportation system policy goals (RCW 47.04.280) and supports local comprehensive planning and economic objectives within Skagit County. State transportation system policy goals are:

Economic vitality. To promote and develop transportation systems that stimulate, support, and enhance the movement of people and goods to ensure a prosperous economy;



13: Implementation and Monitoring

♥ Exhibit List ♥

#### Preface

- 1 Contents
- 2 Land Use
- 3 Rural
- 4 Natural Resource Lands
- 5 Environment
- 6 Shoreline
- 7 Housing
- 8 Transportation
- 9 Utilities
- 10 Capital Facilities
- 11 Economic

  Development
- 12 Climate and Resiliency
- 13 Implementation

**Appendices** 

399

Preservation. To maintain, preserve, and extend the life and utility of prior investments in transportation systems and services;

Safety. To provide for and improve the safety and security of transportation customers and the transportation system;

Mobility. To improve the predictable movement of goods and people throughout Washington state;

Environment. To enhance Washington's quality of life through transportation investments that promote energy conservation, enhance healthy communities, and protect the environment; and

Stewardship. To continuously improve the quality, effectiveness, and efficiency of the transportation system (Skagit Transit, 2015).

Island & Skagit counties coordinated Public Transit – Human Services Transportation Plan Update http://scog.net/transportation/hstp/. The following is an excerpt from the Human Services Transportation Plan:

This plan, called the Skagit-Island Human Services Transportation Plan (HSTP), was developed by engaging special needs populations in conversations about their needs, documenting existing services, identifying needs and highlighting service gaps. Based on this information, this plan then defines regional priorities and recommends projects for state and federal grant funding.

Addressing both federal and state HSTP requirements, this plan was developed using best practices identified in the statewide HSTP. This includes "listening sessions" at events and other locations with concentrated special needs populations, identification of special needs populations through census data, and prioritization of projects using an objective and transparent methodology (SCOG, 2014).

## 2.4 Water + Air

## **County Ferry Service**

In the State of Washington, there are four counties that own and operate their own ferry system. One of the four is Skagit County, which operates a ferry between Anacortes and Guemes Island. Additional details on the Skagit County ferry can be found in the most current version of the *14-year Ferry Capital Improvement Plan*.



13: Implementation and Monitoring

♥ Exhibit List ♥

#### Preface

- 1 Contents
- 2 Land Use
- 3 Rural
- 4 Natural Resource Lands
- 5 Environment
- 6 Shoreline
- 7 Housing
- 8 Transportation
- 9 Utilities
- 10 Capital Facilities
- 11 Economic

  Development
- 12 Climate and Resiliency
- 13 Implementation

**Appendices** 

400

### **Operation System Equipment and Facilities Inventory**

The Skagit County ferry operating system equipment and facilities are functionally categorized as: ferry vessel, structures, parking and auto staging facilities, ferry service, and ferry operations. Most of the operating system facilities were built in the 1979-1980 time period to accommodate the M/V Guemes.

The 2014 value of the facilities, and vessel, after depreciation is estimated to be \$13,551,771. The total current replacement costs for these facilities, and the vessel, is estimated to be \$25,236,678 in 2015 dollars.

### **Ferry Vessel**

The current ferry, the M/V Guemes, was built in 1979 and has served Skagit County and the residents of Guemes Island for 36 years. The ferry operates seven days a week, 365 days a year between Anacortes and Guemes Island. Skagit County has operated the ferry since the early 1960's when it was purchased from a private operator. The vehicle and passenger ferry, M/V Guemes, is a U.S. Coast Guard inspected vessel and is rated for 3 crew, 99 passengers and 22 vehicles. Vessel characteristics are listed in Exhibit 19. The M/V Guemes requires three crew members to staff each regularly scheduled crossing of Guemes Channel; a Captain and two Deckhands. A round-trip crossing of the three-quarter-mile channel normally takes 20-25 minutes.

Exhibit 19. M/V Guemes Physical Characteristics

Length	124 ft
Beam	52 ft
Gross Tonnage	91 tons
Displacement	298 tons
Vehicle Capacity	22 cars
Passengers	99 persons
Crew	3 staff

Source: Skagit County, 2015

### Ferry System Structures and Parking

The ferry system structures include docks, transfer spans and machinery, dolphins, wingwalls, and terminal buildings on both sides of Guemes Channel. The County also owns and maintains three parking lots and loading approach facilities.



13: Implementation and Monitoring

♥ Exhibit List ♥

#### Preface

- 1 Contents
- 2 Land Use
- 3 Rural
- 4 Natural Resource Lands
- 5 Environment
- 6 Shoreline
- 7 Housing
- 8 Transportation
- 9 Utilities
- 10 Capital Facilities
- 11 Economic

  Development
- 12 Climate and Resiliency
- 13 Implementation

**Appendices** 

401

The current dock facilities were built in 1980 when the M/V Guemes was put into service. The bridge mechanical, electrical, and hydraulic systems have been well maintained over the years keeping the bridges operational. However, the mechanical and electrical systems were upgraded in 2014.

The dock structures had minimal maintenance until 2010; as a result, they were in need of major work. In 2010, the two remaining creosote dolphins at the Guemes Island landing were replaced with steel pilings. In the same year, the wing walls at the Anacortes and Guemes Island landings were replaced. A dock rehabilitation project took place in the spring of 2011. This project included the replacement of girders on the approach spans on both the Anacortes and Guemes Island ferry docks. The remaining five creosote dolphins at the Anacortes landing were replaced with steel pilings in 2014. Skagit County will also replace creosote sections of the Anacortes breakwater in 2016.

### **Ferry Service**

The ferry system operates seven days a week, 365 days a year. Resolution R20120140, signed by the Board of Skagit County Commissioners on April 30, 2012, establishes the hours of operation for the ferry and rescinds R20080556. Resolution R20120140 also establishes the effective non-peak and peak season dates.

The ferry operates Monday through Thursday, 6:30 a.m. to 8:30 p.m., Friday and Saturday, 6:30 a.m. to 11:00 p.m., and Sunday, 8:00 a.m. to 8:00 p.m. during the non-peak season (October 1 through May 19). During the peak season (May 20 through September 30), the hours of operation are the same except that, on Sundays, the ferry operates from 8:00 a.m. to 10:00 p.m.

During the non-peak season, the ferry makes 159 round-trip scheduled crossings per week; the scheduled crossings increase to 165 round-trip crossings per week during the peak season. The sailing schedule allows for extra runs to be made to accommodate heave traffic volumes, but only during certain times. For example, the ferry may make one extra trip, when overloaded at 11:15 a.m. or when there is an hour or more between runs. However, there will be no extra trips at 6:45 p.m. The sailing schedule also allows for hazardous materials runs on Wednesdays at 9:15 a.m. to Guemes, and 2:00 p.m. from Guemes; during these no runs, no other vehicles may be onboard. The sailing schedule is subject to change with or without notice. Times when the sailing schedule may change with notice would be for a holiday sailing schedule to go into effect. Times when the sailing schedule may change without notice might be for an emergency, where fire or EMS vehicles need immediate priority crossings.

The most current ferry sailing schedule can be found at www.skagitcounty.net/ferry.



13: Implementation and Monitoring

♦ Exhibit List ♦

#### Preface

- 1 Contents
- 2 Land Use
- 3 Rural
- 4 Natural Resource Lands
- 5 Environment
- 6 Shoreline
- 7 Housing
- 8 Transportation
- 9 Utilities
- 10 Capital Facilities
- 11 Economic

  Development
- 12 Climate and Resiliency
- 13 Implementation

Appendices

402

### **Ferry Ridership Statistics**

The Skagit County ferry system is relatively small considering it runs only one vessel with a 22-vehicle and 99-passenger capacity. The primary users of the ferry system are the permanent and part-time residents of Guemes Island who rely on the ferry as their link to the mainland. The residential development and population on Guemes Island have both increased over the past 36 years and the ferry system has experienced growth as a direct result. However, total vehicle and passenger ridership between 2006 and 2012 shows decline in the fall, whereas, in winter, spring, and summer months vehicle ridership has stayed relatively flat. Based on the ferry replacement plan prepared in 2013, vehicle ridership showed relatively little growth since the mid-1990s. However, according to the ferry replacement plan prepared by the Elliot Bay Design Group, the population will increase approximately 24% by the end of 2033. Additionally, in 2013, 42 percent of ferry runs were at capacity. The Elliot Bay Design Group report recommends a four-car capacity increase, but the County has not yet determined if this capacity increase is practical.



 13: Implementation and Monitoring

#### Preface

- 1 Contents
- 2 Land Use
- 3 Rural
- 4 Natural Resource Lands
- 5 Environment
- 6 Shoreline
- 7 Housing
- 8 Transportation
- 9 Utilities
- 10 Capital Facilities
- 11 Economic Development
- 12 Climate and Resiliency
- 13 Implementation

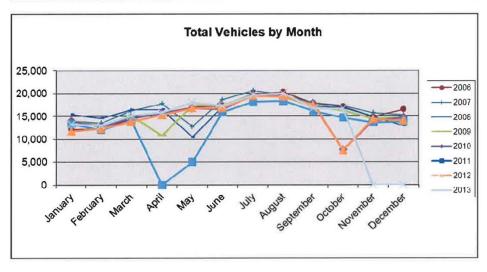
Appendices

403

Exhibit 20. Total Vehicle Ridership by Month 2006-2013

## TOTAL VEHICLE RIDERSHIP BY MONTH JANUARY, 2006 – OCTOBER, 2013

	2006	2007	2008	2009	2010	2011	2012	2013
January	12,177	14,074	15,450	14,022	13,971	13,241	11,746	13,260
February	12,289	13,511	14,609	12,968	12,802	12,037	12,307	12,925
March	14,458	16,245	16,422	15,034	14,699	14,048	13,857	15,176
April	15,725	17,734	16,464	10,794	15,639	0	15,255	15,796
May	17,021	12,738	10,421	17,381	16,763	5,010	16,796	18,015
June	17,354	18,625	17,118	17,372	16,529	15,885	16,830	17,256
July	19,853	20,579	19,507	19,630	19,569	18,092	19,419	19,649
August	20,292	19,714	19,768	19,142	19,349	18,346	19,350	20,035
September	17,867	17,949	17,221	17,128	17,720	16,171	17,475	16,674
October	17,126	17,293	16,823	16,260	7,636	14,710	7,600	16,703
November	14,870	15,760	14,956	14,413	14,020	13,617	14,347	
December	16,494	15,275	12,884	14,708	14,702	13,845	14,060	
Total	195,526	199,497	191,643	188,852	183,399	155,002	179,042	165,489



Source: Ferry Division 2013 Draft Operations Status Report, November 2013, Skagit County Public Works. The vehicle ridership in April 2011 shows zero due to the Ferry Dock Rehabilitation Project, during which time all vehicle traffic was eliminated until May 21, 2011.



13: Implementation and Monitoring

♦ Exhibit List ♦

### Preface

- 1 Contents
- 2 Land Use
- 3 Rural
- 4 Natural Resource Lands
- 5 Environment
- 6 Shoreline
- 7 Housing
- 8 Transportation
- 9 Utilities
- 10 Capital Facilities
- 11 Economic

  Development
- 12 Climate and Resiliency
- 13 Implementation

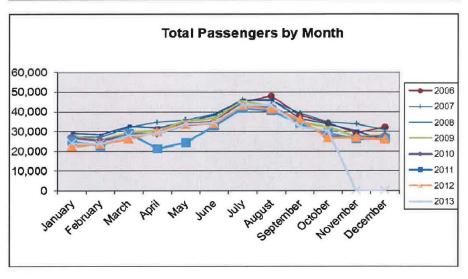
Appendices

404

Exhibit 21. Total Passenger Ridership by Month 2006-2013

# TOTAL PASSENGER RIDERSHIP BY MONTH JANUARY, 2006 – OCTOBER, 2013

	2006	2007	2008	2009	2010	2011	2012	2013
January	24,448	27,348	29,183	27,793	27,005	25,123	22,334	24,040
February	23,716	27,220	28,410	25,588	25,287	22,625	23,634	23,832
March	28,803	32,067	32,837	29,506	28,616	29,100	26,223	28,080
April	30,962	34,802	32,029	30,727	29,104	21,256	30,011	29,062
May	34,345	35,957	34,785	35,332	33,597	24,483	33,663	33,852
June	35,189	38,727	38,283	36,583	34,054	32,838	34,109	34,482
July	45,010	45,963	46,021	45,404	42,968	41,778	43,082	43,504
August	47,966	45,603	46,285	42,773	42,251	40,483	41,512	43,297
September	38,271	39,294	36,742	34,745	35,603	34,169	36,190	32,501
October	34,195	34,735	33,783	32,173	27,341	29,275	26,752	30,402
November	29,194	33,793	30,317	27,328	26,897	26,209	27,001	
December	32,094	30,917	25,404	28,239	27,694	26,363	25,954	
Total	404,193	426,426	414,079	396,191	380,417	353,702	370,465	323,052



Source: Ferry Division 2013 Draft Operations Status Report, November 2013, Skagit County Public Works

### **Relationship to Other Plans**

Skagit County Public Works maintains several planning documents related to the ferry system. These plans are frequently updated, including some on an annual basis, and provide the most current and detailed information regarding the ferry facilities, operations and financing. These plans are available to the public on the County's website, at www.skagitcounty.net/ferry, and are summarized below.



13: Implementation and Monitoring

♥ Exhibit List ♥

#### Preface

- 1 Contents
- 2 Land Use
- 3 Rural
- 4 Natural Resource Lands
- 5 Environment
- 6 Shoreline
- 7 Housing
- 8 Transportation
- 9 Utilities
- 10 Capital Facilities
- 11 Economic

  Development
- 12 Climate and Resiliency
- 13 Implementation

Appendices

405

Ferry Division Operations Status Report This report is prepared annually, and is intended to be an operational summary for the Skagit County ferry system. The guidelines for the preparation and presentation of the report are established by Resolution R20100050, amended by R20110382. The Operations Status Report is prepared by the Public Works Department with collaboration from staff, the Ferry Committee and the public. The draft report is generally presented at the fall Ferry Operations Public Forum with a presentation to the Board of Skagit County Commissioners prior to the end of each calendar year.

### Fourteen-Year Ferry Capital Improvement Plan

The following is an excerpt from the Fourteen-year Capital Improvement Plan:

The fourteen-year program is a general guide for the effective, efficient and continuing operation of the Skagit County ferry system. This program will assist the County Engineer and Ferry Division management in planning for capital projects that pertain to replacement, maintenance and improvements for the Skagit County ferry system. This program serves as a guide for long range planning, thus does not require strict adherence. As events unfold, future plans will change as the needs of the ferry system and the available financing become clearer. The Board of Skagit County Commissioners, with advice from the County Engineer, will ultimately decide capital improvement based on priority and available funds. The capital projects listed here are the result of input from various county departments, governmental agencies, citizen groups, and approximately fifty years of operating and maintaining the ferry system, while complying with applicable state law. Enacted in 1975, Revised Code of Washington (RCW) 36.54.015 states: The legislative authority of every county operating ferries shall prepare, with the advice and assistance of the county engineer, a fourteen-year long range capital improvement plan embracing all major elements of the ferry system. Such plan shall include a listing of each major element of the system showing its estimated current value, its estimated replacement cost and its amortization period.

### Ferry Fare Revenue Target Report

This financial report is prepared for submittal to the Skagit County Board of Commissioners pursuant to Skagit County Resolution R20100050, amended by Resolution R20110382, which establishes the Skagit County ferry fare revenue target methodology. This report is generally prepared by the Skagit County Public Works Department in the beginning of each year and presented at the spring Ferry Operations Public Forum. The revenue target report is then presented to the Board of Skagit County Commissioners prior to April 30.



13: Implementation and Monitoring

♥ Exhibit List ♥

#### Preface

- 1 Contents
- 2 Land Use
- 3 Rural
- 4 Natural Resource Lands
- 5 Environment
- 6 Shoreline
- 7 Housing
- 8 Transportation
- 9 Utilities
- 10 Capital Facilities
- 11 Economic

  Development
- 12 Climate and Resiliency
- 13 Implementation

**Appendices** 

406

### **State Ferry Service**

The Washington State Department of Transportation (WSDOT) Marine Division provides ferry service to the San Juan Islands and to Vancouver Island in British Columbia (Sidney, B.C.) through its terminal facility in Anacortes. In addition to this service being the transportation lifeline for the residents of the San Juan Islands, it also serves the needs of vacationers and recreational visitors to the area.

In 2014, Washington State ferry service from Anacortes accommodated 2,023,281 total riders, including 941,812 vehicle and drivers and 1,091,469 passengers (both vehicle passengers and foot passengers). Of the total riders, 1,911,264 were traveling to and from destinations in the San Juan Islands and the remaining 122,017 were traveling to and from Sidney, British Columbia. On an average about, 5,545 riders use the system daily, with about 2,500 being vehicle and drivers and about 3,000 passengers. Historic data shows that August is the month with the highest ridership while January is usually the month with the lowest. August ridership is generally about triple that in January.

### Relationship to Other Plans

### WSDOT Ferries Division Final Long-Range Plan (2009)

The following is an excerpt from the plan describing the plan's purpose:

The goal of this Plan is to provide information about the needs of ferry customers, establish new operational and pricing strategies to meet those needs, and identify vessel and terminal operations and capital requirements. The Plan horizon covers 22 years, 2009-2030 (fiscal years 2010-2031), to meet federal planning requirements and to be consistent with regional efforts. The first 16 years of this Plan correspond to the legislature's 16-year financial planning period. This Plan is based on: 2007 legislative direction; a draft plan developed and presented for public review and comment in December 2008; a revised plan in January 2009 that incorporated the public comments, and an extensive review by the Governor's Office and the Legislature leading up to and during the 2009 session (WSDOT, 2009).

## Ports, Intermodal & Multimodal

Ports and other intermodal and multimodal facilities are a part of the overall transportation system that are often ignored in local transportation studies and plans because they are not generally under the jurisdiction of local government. Yet they represent transportation components that are integral to the functioning of the local and regional economy. In Skagit



13: Implementation and Monitoring

♥ Exhibit List ♥

#### Preface

- 1 Contents
- 2 Land Use
- 3 Rural
- 4 Natural Resource Lands
- 5 Environment
- 6 Shoreline
- 7 Housing
- 8 Transportation
- 9 Utilities
- 10 Capital Facilities
- 11 Economic

  Development
- 12 Climate and Resiliency
- 13 Implementation

Appendices

County, this importance has been recognized by all the jurisdictions and entities represented in the Skagit Sub-Regional Transportation Planning Organization.

#### **Marine Ports**

The marine ports in Skagit County function as important intermodal transportation centers as well as important centers for economic and recreational activity. Fifteen commercial piers, wharfs, and docks are located in the Anacortes area along Guemes Channel, along Swinomish Channel, on the west shore of Fidalgo Bay, and at March's Point.

### Port of Anacortes Marine Terminal

The Port of Anacortes marine terminal facilities and services include a natural deep-water port with two piers and a wharf. Currently a port tenant, Dakota Creek Industries, Inc. operates a major shipbuilding and repair facility and has the primary use of Pier 1. The Curtis Wharf is a working wharf for commercial boats and ships providing periodic moorage for a variety of vessel types including the US Navy, tenants staging project cargoes, and short term project assembly (Port of Skagit, 2015). Pier 2 is used primarily for exporting dry bulk cargoes along with some short term moorage for barges and other vessels.

### March's Point

The two petroleum refineries at March's Point, Shell Puget Sound Refinery and Tesoro, both have deep water terminals which can accommodate ocean going oil tankers. At this location, crude oil, refined petroleum products, and byproducts from the refinery process are transported in and out by ship, rail, and truck. Pipelines to the refinery facilities provide for the transport of oil products as well. The Tesoro refinery employs 360 full time employees and has a crude oil capacity of 120,000 barrels per day (bpd) (Tesoro, 2015). The Shell Refinery processes as much as 145,000 bpd. The shell refinery is the area's largest employer and taxpayer in Skagit County (Shell, 2015).

### Other Marine Terminal Facilities

Other marine terminal facilities in Skagit County include the Dakota Creek Shipyard; the City of Anacortes's barge dock, boat launch, and boat ramp on Fidalgo Bay; Dunlop Towing's log-rafting facility in Swinomish Village; and the Swinomish Tribe's Industrial District pier at the north end of Swinomish Channel. The Swinomish channel generated \$86.2 million in business revenue during 2013 according to a 2014 Economic Study by the Port of Skagit. The channel also directly supports 499 jobs with an income of \$21 million while the combined activity on the channel generates 1,048 jobs with a total income of \$49.4 million (Port of Skagit, 2014).



13: Implementation and Monitoring

♥ Exhibit List ♥

#### Preface

- 1 Contents
- 2 Land Use
- 3 Rural
- 4 Natural Resource Lands
- 5 Environment
- 6 Shoreline
- 7 Housing
- 8 Transportation
- 9 Utilities
- 10 Capital Facilities
- 11 Economic

  Development
- 12 Climate and Resiliency
- 13 Implementation

**Appendices** 

408

#### Marinas & Boat Harbors

There are 14 marinas and boat harbors in Skagit County. The City of Anacortes is the location for three of the five largest. The La Conner area is the location of the other two.

The Cap Sante Boat Haven, owned and operated by the Port of Anacortes, is located on the east side of Anacortes on Fidalgo Bay. With 950 boat slips, it accommodates a large group of commercial fishing vessels as well as well as recreational boating and is one of the largest marinas in the state. The marina has space for 150-200 boats for guests (Port of Anacortes, 2015). Anacortes Marina, also on the west side of Fidalgo Bay is privately owned as are the marina facilities at Flounder Bay on the western side of Anacortes with 466 rental slips. The Flounder Bay facilities include the Skyline Marina, the Flounder Bay Yacht Club, Condominium # 18, and individual residential moorages.

Another large marina in Skagit County is the La Conner Marina. Owned and operated by the Port of Skagit County, it accommodates recreational boating on both sides of Fidalgo Island through the Swinomish Channel. It also accommodates large tourist vessels, especially during the Tulip Festival. Also in the immediate area is the privately owned marina at Shelter Bay. The marina has 366 covered moorage slips, 131 open slips, and 2,400 lineal feet of dock space for overnight moorage (Port of Skagit, 2015).

### **Airports**

There are three municipal airports in Skagit County, the Anacortes Airport, the Skagit Regional Airport, and the Concrete Airport.

### A. Skagit Regional Airport

The Skagit Regional Airport is operated by the Port of Skagit County and is adjacent to the Bayview Business & Industrial Park west of Burlington. The airport is used for general aviation and has runways of 5,475 feet and 3,000 feet in length which can accommodate all aircraft with 30 passenger capacity or less. It also provides a charter service, primarily for passengers in route to the San Juan Islands. In 2012, there were approximately 60,000 take-offs and landings, with approximately 1,400 being air cargo operations. The vast majority of activity at the airport is general aviation. In 2012 there were 150 aircraft based at Skagit Regional Airport (Port of Skagit, 2015). The County's 2014 Bayview Subarea Plan addresses land use compatibility with the Skagit Municipal Airport.

### B. Anacortes Airport

The Anacortes Airport is a general aviation airport operated by the Port of Anacortes with a 3,018-foot runway serving Bellingham and the San Juan Islands. Numerous charter flights originate from the airport serving SeaTac Airport and Boeing Field (business travelers), and the



13: Implementation and Monitoring

♥ Exhibit List ♥

#### Preface

- 1 Contents
- 2 Land Use
- 3 Rural
- 4 Natural Resource Lands
- 5 Environment
- 6 Shoreline
- 7 Housing
- 8 Transportation
- 9 Utilities
- 10 Capital Facilities
- 11 Economic

  Development
- 12 Climate and Resiliency
- 13 Implementation

**Appendices** 

409

San Juan Islands (tourist travelers). The airport has 39 covered hangars and 62 open tie-downs for private and recreational craft

### C. Concrete Airport

The Concrete Airport, known as "Mears Field," operates a charter service for business and tourist travel, and provides a general aviation facility for the eastern part of Skagit County. The runway is 2,600 feet long. The only heavy usage period for the airport is in mid-May when the annual fly-in takes place. Up to 300 airplanes participate each year.

### Other Intermodal/Multimodal Facilities

### A. Multi-modal Center

The City of Mount Vernon built the Skagit Transportation Center in 2004, a multi-modal center in the heart of downtown Mount Vernon to accommodate the needs of rail and bus passengers as well as pedestrians and bicyclists in Skagit County. Amtrak Cascades passenger rail service is accommodated as well as Skagit Transit public transportation and Greyhound bus service to local and regional airports and ferry terminals. The location in downtown Mount Vernon will allow pedestrians and bicyclists easy access to local sidewalks and trails in central Skagit County.

### B. Washington State Ferry Terminal

The Washington State Ferry Terminal in Anacortes functions as a significant regional intermodal passenger transportation facility. The available parking at the terminal allows travelers to leave their car in Anacortes and walk on or take a bicycle on the ferry. Some San Juan Island residents and property owners keep one vehicle on the island and one on the mainland, thus allowing them to travel on the ferry as walk on passengers. Since the ferry capacity constraint is related to vehicles not passengers, this increases the efficiency of the ferry system. In 2015 the Ferry between Anacortes and the San Juan Islands began accepting reservations.

# 2.5 Freight

### **Trucks**

Skagit County has three classes of designated freight corridors within the Freight and Goods Transportation System (FGTS) including T-1, T-2 and T-3. The T-1 corridors carry the highest volumes of freight at 49,430,000 tons followed by T-2 with 33,403,000 and T-3 with 21,138,000. Exhibit 16 identifies the freight volumes by FGTS class.



13: Implementation and Monitoring

♥ Exhibit List ♥

#### Preface

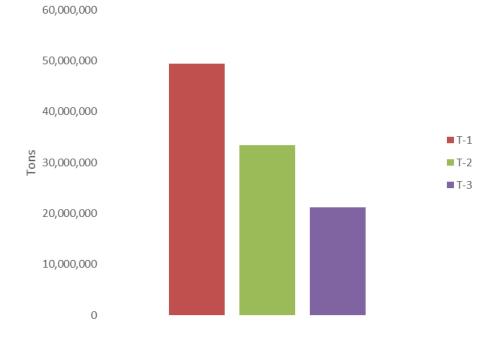
- 1 Contents
- 2 Land Use
- 3 Rural
- 4 Natural Resource Lands
- 5 Environment
- 6 Shoreline
- 7 Housing
- 8 Transportation
- 9 Utilities
- 10 Capital Facilities
- 11 Economic

  Development
- 12 Climate and Resiliency
- 13 Implementation

**Appendices** 

410

Exhibit 22. Freight Volumes by FGTS Class



Source: WSDOT, 2015

## **Relationship to Other Plans**

WSDOT Freight Mobility Plan

WSDOT recently completed a statewide freight mobility plan in October of 2014. The plan addresses freight mobility in Skagit County and across the state involving a variety of transportation modes including road and highway, water, rail and air. The importance of agricultural products transport is noted in the plan. A number of unfunded freight investments are identified as well on state and interstate highways and on waterways (Swinomish channel maintenance dredging). Additional information on freight corridors is available on WDOT's website at http://www.wsdot.wa.gov/Freight/EconCorridors.htm.

## 2.6 Rail

## **Freight Rail**

The Burlington Northern Santa Fe (BNSF) Railroad is the one major railroad that serves Skagit County. It is an international company with a vast network of tracks in the Midwest and Western United States. It also owns a huge fleet of rolling stock to serve its customers. In Skagit County, it



13: Implementation and Monitoring

♥ Exhibit List ♥

#### Preface

- 1 Contents
- 2 Land Use
- 3 Rural
- 4 Natural Resource Lands
- 5 Environment
- 6 Shoreline
- 7 Housing
- 8 Transportation
- 9 Utilities
- 10 Capital Facilities
- 11 Economic

  Development
- 12 Climate and Resiliency
- 13 Implementation

Appendices

411

has one mainline, two branch lines, and numerous active spurs in the western part of the County that provides a freight rail service with connectivity regionally, nationally, and internationally. The main switching yards for the BNSF Railroad in Skagit County are located in Burlington.

The north/south BNSF mainline generally runs along the I-5 corridor connecting the urban centers of Seattle and Vancouver, British Columbia. The segment from Burlington to Everett is designated as an R1 freight railway, which carry the highest volumes of freight. From the Snohomish County line, it runs north along Pioneer Highway to Conway. From there it runs more or less parallel to I-5 all the way to Cook Road then veers northwest to eventually parallel SR -11 (Chuckanut Drive) all the way to the Whatcom County line. An east/west branch follows along SR-20 connecting the March's Point refineries to the mainline in Burlington. A second branch line runs along SR-20 from Burlington to Sedro-Woolley, then turns north and eventually parallels SR-9 to the Whatcom County line. That branch line eventually crosses the Canadian border at Sumas. The location of the Burlington Northern Santa Fe Railroad tracks are shown Exhibit 23.

BNSF SKAGIT

SNOHOMISH

CHELAN

Exhibit 23. Northern Santa Fe Railroad Tracks in Skagit County

Source: WSDOT, 2013

The Everett/Burlington portion of the BNSF mainline is expected to be at 100% of capacity by 2035. However, additional capacity improvements will provide adequate capacity increases to accommodate demand. Crossings on the North-South Mainline along which the Amtrak Cascades route currently operates also experience four daily passenger rail trips (two northbound and two southbound), for a total of between 21 and 50 total daily train crossings.



# Comprehensive Plan 2025-2045

13: Implementation and Monitoring

♥ Exhibit List ♥

#### Preface

- 1 Contents
- 2 Land Use
- 3 Rural
- 4 Natural Resource Lands
- 5 Environment
- 6 Shoreline
- 7 Housing
- 8 Transportation
- 9 Utilities
- 10 Capital Facilities
- 11 Economic

  Development
- 12 Climate and Resiliency
- 13 Implementation

**Appendices** 

412

### **Passenger Rail**

In 1993 the rail corridor from Eugene Oregon to Vancouver, British Columbia was selected by the federal government as one of several high priority passenger rail corridors eligible for funding for upgrades. In response to this designation, the State of Washington (in conjunction with the then Burlington Northern Railroad) committed substantial funding to make track improvements in order to accommodate the reestablishment of Amtrak passenger rail service between Seattle and Vancouver. The Burlington/Mount Vernon area was selected for the future location of a new passenger terminal. The new multimodal transportation center opened in 2004.

In the spring of 1995, this new Amtrak service called the Amtrak Cascades, began with one round trip daily. There are currently two round trips daily, with stops in Everett, Mount Vernon and Bellingham. One-way travel time between Seattle and Vancouver is three hours and 55 minutes. The travel time from Mount Vernon to both Seattle and Vancouver is just under two hours. In 2013, Amtrak reported that 16,719 boardings and alightings at the Mount Vernon Station. In 2014, this number increased by to 18,255, an increase of 9.2% (Amtrak, 2015).

## **Relationship to Other Plans**

WSDOT Freight Mobility Plan, http://www.wsdot.wa.gov/Freight/freightmobilityplan The following is an excerpt from the Freight Mobility Plan:

This Plan was created to meet state and federal legal requirements; to align with the Legislature's six transportation policy goals: economic vitality, preservation, safety, mobility, environment, and stewardship outlined in RCW 47.04.280, with a significant focus on the newest goal, economic vitality; and to support freight-related strategies and recommended actions in the statewide Washington Transportation Plan 2030. This Plan also incorporates key points and findings from WSDOT's statewide Rail Plan, Highway System Plan, and statewide Aviation System Plan by highlighting the essential role that these modes play in freight mobility (WSDOT, 2014)

### State Rail Plan http://www.wsdot.wa.gov/Freight/Rail/default.htm

The following excerpt summarizes the purpose and content in the Washington State Rail Plan:

The Washington State Rail Plan serves as a strategic blueprint for future public investment in the state's rail transportation system. It provides an integrated plan for freight and passenger rail, including 5- and 20-year funding strategies, that meets federal and state requirements. The plan informs the state Freight Mobility Plan; guides WSDOT as it develops strategic freight rail partnerships to support essential rail service; and establishes priorities for determining which freight rail investments should receive public



# Comprehensive Plan 2025-2045

13: Implementation and Monitoring

#### Preface

- 1 Contents
- 2 Land Use
- 3 Rural
- 4 Natural Resource Lands
- 5 Environment
- 6 Shoreline
- 7 Housing
- 8 Transportation
- 9 Utilities
- 10 Capital Facilities
- 11 Economic

  Development
- 12 Climate and Resiliency
- 13 Implementation

Appendices

413

support. It also guides Washington as it works with Oregon and British Columbia to implement intercity passenger rail service. The Federal Railroad Administration approved the plan on February 25, 2014. The plan was signed by WSDOT Secretary of Transportation Lynn Peterson on March 18, 2014 (WSDOT, 2014).



13: Implementation and Monitoring

♥ Exhibit List ♥

#### Preface

- 1 Contents
- 2 Land Use
- 3 Rural
- 4 Natural Resource Lands
- 5 Environment
- 6 Shoreline
- 7 Housing
- 8 Transportation
- 9 Utilities
- 10 Capital Facilities
- 11 Economic

  Development
- 12 Climate and Resiliency
- 13 Implementation

**Appendices** 

414

# 3.0 Adopted Level of Service (LOS) Standards

## 3.1 Arterials

The National Transportation Research Board's Highway Capacity Manual (HCM) contains specific methodologies to measure level of service for various transportation facilities. Most counties and cities in Washington employ LOS methodologies from this manual. Skagit County and most of the incorporated jurisdictions within the County employ HCM-based LOS methodology.

Once a level of service methodology is in place, a level of service standard can be set. A level of service standard is usually a congestion level measured by the LOS methodology, above which a road is considered to no longer function adequately in the manner to which it was designed. Once the LOS standard is exceeded on a road, the road is considered to be "in need" and improvements should be made.

## **Legal Requirement for LOS**

### **LOS for County Facilities**

Under RCW 36.70AO70, the GMA requires that the Transportation Element of the Comprehensive Plan contain "Level of service standards for all arterials and transit routes to serve as a gauge to judge performance of the system. These standards should be regionally coordinated." The GMA goes on to state that "local jurisdictions must adopt and enforce ordinances which prohibit development approval if the development causes the level of service on a transportation facility to decline below the standard adopted in the transportation element of the comprehensive plan, unless transportation improvements or strategies to accommodate the impacts of development are made concurrent with the development." This is the much discussed "concurrency" requirement of the GMA.

The County conducts an annual concurrency assessment to determine compliance. The concurrency assessment requires that "the Skagit County Public Works Department, under the direction of the County Engineer, shall evaluate the High Traffic County Road Segments and High Traffic County Road Intersections using a Highway Capacity Manual type method (as selected by the County Engineer) to determine whether these road segments and intersections comply with the level of service standards adopted in the Comprehensive Plan."



13: Implementation and Monitoring

♥ Exhibit List ♥

#### Preface

- 1 Contents
- 2 Land Use
- 3 Rural
- 4 Natural Resource Lands
- 5 Environment
- 6 Shoreline
- 7 Housing
- 8 Transportation
- 9 Utilities
- 10 Capital Facilities
- 11 Economic

  Development
- 12 Climate and Resiliency
- 13 Implementation

**Appendices** 

415

The Level of Service (LOS) standard for County roads is C. LOS D is acceptable for all road segments that:

- Have Annualized Average Daily Traffic (AADT) greater than 7,000 vehicles; and
- Are NOT federally functionally classified as an Local Access Road; and
- Are designated as a County Freight and Goods Transportation Systems Route (FGTS).

The LOS standard for County road intersections is LOS D.

The Skagit County Public Works Traffic Engineering Unit has selected an LOS study volume unit threshold of 7,000 AADT. This threshold is an indicator that a road segment may be approaching the LOS C/D threshold and should be studied in depth.

Skagit Transit has not adopted specific level of service standards for their urban or rural routes. Therefore, the focus of the level of service standards and analysis here is on the County road system. Some additional discussion of service levels will be made with respect to the Guemes Island Ferry. However, formal level of service standards have never been considered for the County ferry system.

### **LOS for State Facilities**

State transportation facilities, particularly the state highways and the state ferries are, in many respects, the most important transportation facilities in Skagit County. They carry all the through county traffic as well as a substantial amount of traffic between major urban centers in the County. Because of this, the level of service that is provided on these state facilities has important implications for the successful functioning of the overall transportation system in the region.

The Skagit Council of Governments (SCOG), as the Regional Transportation Planning Organization (RTPO) for Skagit County, is responsible for jointly developing level of service (LOS) standards for state highways and state ferry routes with the Washington State Department of Transportation (WSDOT), with the exception of highways of state-wide significance. Setting these regional LOS standards is accomplished through the Regional Transportation Plan.

Regional LOS standards were first set through the former Skagit-Island Regional Transportation Planning Organization (SIRTPO) through the 1996 Regional Transportation Plan. Through regional policy, LOS standards were established for rural and urban areas in Skagit County and Island County. For Skagit County, standards were set at LOS C for all rural regional facilities and LOS D for all urban regional facilities, with the exception of Anacortes urban regional facilities which



13: Implementation and Monitoring

♥ Exhibit List ♥

#### Preface

- 1 Contents
- 2 Land Use
- 3 Rural
- 4 Natural Resource Lands
- 5 Environment
- 6 Shoreline
- 7 Housing
- 8 Transportation
- 9 Utilities
- 10 Capital Facilities
- 11 Economic

  Development
- 12 Climate and Resiliency
- 13 Implementation

Appendices

416

were set at LOS C. At the regional level, these LOS standards have not changed since 1996 when they were first established.

The SIRTPO was dissolved in July 2015 when the organization no longer met all the membership requirements for an RTPO. Subsequent to its dissolution, SCOG became the RTPO for Skagit County.

Changes to state law, in 1998, affected how RTPOs established LOS standards on state facilities. The changes directed the state transportation commission to submit a list of state highways of state-wide significance for adoption by the 1999 legislature and exempted these adopted facilities from the regional LOS standards. For Skagit County, adopted state highways of state-wide significance are State Route 20 including the SR 20 Spur through Anacortes and Interstate 5.

State highways in Skagit County not designated as having state-wide significance are State Routes: 9; 11; 530; 534; 536; and 538. It is these state highways, along with state ferry routes, that the RTPO is responsible for developing LOS standards for. These LOS standards are to be developed jointly with WSDOT to ensure consistency across jurisdictions. The LOS standards for all highways is LOS C in rural areas and LOS D in urban areas.

The LOS for state ferries is a daily percent of sailings at vehicle capacity during May, August, and January. The actual LOS is established for each route. Exhibit 24 shows the LOS standards for each route including those to and from Anacortes.

Exhibit 24. State Ferry LOS Standards

Route	(Consider Spread De	I 1 Standa Targeted Str emand and mer Experie	rategies to Improve	Level 2 Standards (Assets are Being Used Efficiently, Consider Additional Investment)		
	January	May	August	January	May	August
Pt. Defiance - Tahlequah	25%	25%	30%	50%	50%	60%
Pt. Townsend - Keystone	25%	30%	35%	75%	75%	85%
Mukilteo - Clinton	25%	25%	30%	65%	65%	75%
Fauntleroy - Vashon	25%	25%	30%	50%	50%	60%
Fauntleroy - Southworth	25%	25%	30%	50%	50%	60%
Seattle - Bremerton	25%	25%	30%	50%	50%	60%
Edmonds - Kingston	25%	25%	30%	65%	65%	75%
Seattle - Bainbridge	25%	25%	30%	65%	65%	75%
Anacortes - San Juan Islands	25%	30%	35%	65%	75%	85%
Anacortes - Sidney	N/A	50%	50%	N/A	100%	100%

Source: WSDOT, 2010



13: Implementation and Monitoring

♥ Exhibit List ♥

#### Preface

- 1 Contents
- 2 Land Use
- 3 Rural
- 4 Natural Resource Lands
- 5 Environment
- 6 Shoreline
- 7 Housing
- 8 Transportation
- 9 Utilities
- 10 Capital Facilities
- 11 Economic

  Development
- 12 Climate and Resiliency
- 13 Implementation

Appendices

### **Priority Programming for Roads**

The primary analytical method for evaluating and prioritizing transportation improvement projects in Skagit County prior to the implementation of GMA requirements has been the use of the Priority Array. WAC 136-14-020 states "Priority programming techniques shall be applied in the ranking of all potential projects on the arterial (functionally classified) road system of each county. Priority programming will not be required, but is' recommended, for the local access road system." WAC 136- 14-030 goes on to state "Items to be included in the (priority programming) technique for roads shall include, but not be limited to the following:

- (1) Traffic Volume;
- (2) Roadway condition;
- (3) Geometrics;
- (4) Matters of significant local importance."

Finally, WAC 136-14-040 states

"The resulting priority array shall be consulted together with the bridge priorities by the legislative authority and county engineer during the preparation of the proposed six year program."

The Skagit County Priority Array, developed in the Engineering Division of the Public Works Department, is a computerized spreadsheet which contains information on all the road segments in the County road system. This information includes pavement condition, road geometrics, traffic level, and accident rates. The priority calculation combines and weights these various factors to come to a project priority numeric rating.

Under GMA, Skagit County is required to use level of service standards in the prioritization of transportation projects. The general focus of LOS project programming is on traffic problems and the alleviation of congestion. This is different from the traditional focus of the County's Priority Array which is on safety and the physical characteristics of the roadway. Because of the two legal requirements, Skagit County now uses both an LOS methodology and a Priority Array methodology for road project programming. Beyond the legal requirements, the use of these two types of methodologies provides a more balanced approach and will hopefully result in the most beneficial projects rising to the top of the funding lists.



13: Implementation and Monitoring

♥ Exhibit List ♥

#### Preface

- 1 Contents
- 2 Land Use
- 3 Rural
- 4 Natural Resource Lands
- 5 Environment
- 6 Shoreline
- 7 Housing
- 8 Transportation
- 9 Utilities
- 10 Capital Facilities
- 11 Economic

  Development
- 12 Climate and Resiliency
- 13 Implementation

**Appendices** 

418

### **Transportation Improvement Programs**

The major impact of level of service standards produced through the GMA planning efforts should be on the transportation improvement programs developed in Skagit County. Three such programs are discussed below.

### GMA Transportation Financial Plan

The passage of the Growth Management Act has added a long-range transportation project planning requirement for Skagit and other counties throughout the State of Washington. Specifically, the GMA (RCW 36.70A.070) requires that the Transportation Element of the Comprehensive Plan show transportation facility and service needs, and include a "multi-year financing plan based on the needs which shall serve as the basis for the six- year street, road, or transit program." These needs are based on level of service considerations and are presented later in Chapter VI. The Financial Plan is based on a 20-year horizon and is presented in Chapters IX. The Financial Plan and other aspects of the Transportation Element now directly impact the content of the County's Six Year Transportation Improvement Program and the Annual Transportation Program as discussed below.

### Six Year Transportation Improvement Program

Each year Skagit County is required to produce a Six Year Transportation Improvement Program (Six Year TIP) which identifies those road, bridge, ferry, and new or significant improvements to non-motorized projects the County plans to work on over the next six years. The current TIP was adopted in 2016 and addresses transportation projects through the year 2021.

Three aspects of the Transportation Element have a direct bearing on transportation project programming and funding through the Six Year Transportation Improvement Program. These are: 1) transportation policies; 2) existing and future transportation needs (based on LOS); and, 3) the transportation financial plan. The transportation policies are used to give general direction for transportation improvement investments. Along with the County's Priority Array which prioritizes road projects primarily on physical deficiencies, the transportation needs (or LOS deficiencies) are used to select potential projects. The transportation financial plan is used to produce a financially feasible six-year plan. Thus, the Transportation Element is a major tool for use in transportation investment decisions by Skagit County officials.

### Annual Construction Program

During the County's budget process, the Annual Construction Program for the next year's transportation engineering and construction is compiled and adopted by the Board of County Commissioners. This is the County's short-range transportation improvement program. The projects included are a combination of the first year of the Six Year TIP, projects that were not



13: Implementation and Monitoring

♥ Exhibit List ♥

#### Preface

- 1 Contents
- 2 Land Use
- 3 Rural
- 4 Natural Resource Lands
- 5 Environment
- 6 Shoreline
- 7 Housing
- 8 Transportation
- 9 Utilities
- 10 Capital Facilities
- 11 Economic

  Development
- 12 Climate and Resiliency
- 13 Implementation

**Appendices** 

419

completed in the previous year, and projects on the Six Year TIP that may have changed priority. Typically, the Engineering Division of the Public Works Department will begin work on a project in the year it is first included on the Annual Construction Program and complete the work the following year.

It is in the project design phase of the Annual Construction Program that various site specific issues and potential environmental impacts are considered. Often these issues relate to the project's impact on right of way, surface water drainage, on wetlands, and on adjacent property owners.

### **Defining Level of Service Standards**

### Highway Capacity Manual

The most widely used method to determine LOS for the GMA is the Highway Capacity Manual (HCM). This provides a good basis for coordinating among adjacent jurisdictions as required in the GMA. All agencies adjacent to Skagit County use the HCM to determine Level of Service (LOS) in their respective jurisdictions. It provides a consistent system of techniques for the evaluation of the quality of service on highway and street facilities. While different service measures are used for different types of facilities, The LOS rating categories are always A through F. In general, LOS A indicates free flow with no delays or mobility restrictions, while LOS F signifies severe congestion caused by more traffic than the facility has the capacity to serve (V/C > 1).

The Transportation Research Board's (TRB's) HCM provides a collection of state-of-the-art techniques for estimating the capacity and determining the level of service for transportation facilities, including intersections and roadways\_as well as facilities for transit, bicycles and pedestrians. For more than 60 years, the HCM has fulfilled this goal, earning a unique place in the esteem of the transportation community. Developed and revised under the direction of the TRB Committee on Highway Capacity and Quality of Service, the HCM, presents the best available techniques for determining capacity and level of service for transportation facilities.

The purpose of the HCM is to provide a set of methodologies, and associated application procedures, for evaluating the multimodal performance of highway and street facilities in terms of operational measures and one or more quality-of-service indicators. The objectives of the HCM are to:

- 1. Define performance measures and describe survey methods for key traffic characteristics,
- 2. Provide methodologies for estimating and predicting performance measures, and
- 3. Explain methodologies at a level of detail that allows readers to understand the factors



13: Implementation and Monitoring

♥ Exhibit List ♥

#### Preface

- 1 Contents
- 2 Land Use
- 3 Rural
- 4 Natural Resource Lands
- 5 Environment
- 6 Shoreline
- 7 Housing
- 8 Transportation
- 9 Utilities
- 10 Capital Facilities
- 11 Economic

  Development
- 12 Climate and Resiliency
- 13 Implementation

**Appendices** 

420

affecting multimodal operations.

The HCM presents the best available techniques at the time of publishing for determining capacity and LOS.

The HCM provides methods for computational analysis that can be long and drawn out with a series of complex formulas. It does not provide or endorse software to perform the calculations. Several private companies have developed software to streamline the process. Users can just input variables to these programs and get reports summarizing the results. Users of the software should have training in the methodology of the HCM before using software to assure variables are in the correct format.

The Transportation Research Board adopted an updated HCM in 2010. The updated HCM included many refinements including changes to the Two-Lane Highways section that applies to most roads in unincorporated Skagit County. Although formulas calculating LOS are based on the ratio of traffic volumes to facility capacity, the HCM converts the output to terms better understood by laymen. For example, the LOS of Two-Lane Highways is output in *percent time spent following* and is calibrated on a scale from A to F. LOS A may mean free flowing traffic with less than 40% time spent following. LOS C is also free flowing traffic with less than 70% time spent following. LOS E is traffic volumes nearing capacity and is approaching 100% time spent following. LOS F is traffic volumes exceeding capacity that is also 100% time spent following but also signifies traffic congestion including stopped vehicles waiting their turn to pass through the facility.

As mentioned above, different service measures are often used for different types of facilities. Volume over capacity (v/c) is a standard measure that is used for many different facilities. Examples of measures often used for different facility types are the following:

- Freeway Segment: cars per mile per lane (or v/c)
- Multilane Highways: cars per mile per lane (or v/c)
- Two-Lane Highways: average travel speed, percent time following, and percent of free flow speed
- Signalized Intersections: average control delay
- Unsignalized Intersections: control delay and/or v/c
- Roundabouts: control delay and/or v/c
- Urban Streets Automobiles: free flow speed



13: Implementation and Monitoring

♥ Exhibit List ♥

#### Preface

- 1 Contents
- 2 Land Use
- 3 Rural
- 4 Natural Resource Lands
- 5 Environment
- 6 Shoreline
- 7 Housing
- 8 Transportation
- 9 Utilities
- 10 Capital Facilities
- 11 Economic

  Development
- 12 Climate and Resiliency
- 13 Implementation

Appendices

421

• Urban Streets Non-automobiles: score and average pedestrian space

For rural county roads, the measures used for two-lane roads are percent time spent following or average travel speed. (A methodology for evaluating the LOS at specific intersections can be used as well.) The focus of the percent time spent following method is on restrictions in free flow travel caused by traffic level and restrictions in passing.

Saturation of traffic from low levels of service often impacts side street traffic and turning traffic requiring traffic signals to provide orders. Traffic signals in turn have a direct impact on road capacity in proportion to the percentage of time red indications are displayed on a facility. Typically signalized intersections will have lower levels of service than a free flow roadway with the same traffic volumes. Monitoring potential signalized intersections is also necessary to determine the functionality of a facility.

### Categories of Traffic Flow

Facilities are classified in two categories of flow: uninterrupted and interrupted. Uninterrupted-flow facilities have no fixed elements such as traffic signals that are external to the traffic stream and might interrupt the traffic flow. Traffic flow conditions result from the interaction among vehicles in the traffic stream and between vehicles and the geometric and environmental characteristics of the roadway.

Interrupted-flow facilities have controlled and uncontrolled access points that can interrupt the traffic flow. These access points include traffic signals, stop signs, yield signs and other types of control that stop traffic periodically (or slow it significantly) irrespective of the amount of traffic.

Uninterrupted and interrupted flows describe the type of facility, not the quality of the traffic flow at any given time. A freeway experiencing extreme congestion, for example, is still an uninterrupted-flow facility because the causes of congestion are internal. Highways can operate under uninterrupted flow in long segments between points of fixed interruption. On two lane highways it is often necessary to examine points of fixed interruption as well as uninterrupted-flow segments. Skagit County will monitor road segments as uninterrupted flow and intersections as interrupted flow.

### **Road Segments**

Skagit County will perform an annual analysis on all applicable road segments as identified in the County Road Log. The first step will be screening by inputting updated traffic volumes and screening out all road segments with traffic volumes too low to register a level of service equal to the level established by the Board of Commissioners as acceptable. The process will also be applied after applying growth rates to the traffic volumes to also analyze the LOS in 2015.



13: Implementation and Monitoring

♥ Exhibit List ♥

#### Preface

- 1 Contents
- 2 Land Use
- 3 Rural
- 4 Natural Resource Lands
- 5 Environment
- 6 Shoreline
- 7 Housing
- 8 Transportation
- 9 Utilities
- 10 Capital Facilities
- 11 Economic

  Development
- 12 Climate and Resiliency
- 13 Implementation

**Appendices** 

422

## 3.2 Intersections

Intersection LOS will be calculated using Traffic Signal Warrants in conjunction with LOS methods. The analysis will use real time data which focuses on turn movements and volumes of the entire intersection. This type of analysis can be made on any intersection in the County Road System.

# 3.3 Skagit County Ferry

The level of service (LOS) for the County ferry system is closely tied to its vehicle carrying capacity because vehicle traffic has a greater impact on the ferry system than walk-on passenger traffic. Simply put, the M/V Guemes can carry far more walk-on passengers than vehicles. In transportation planning, LOS is often measured by volume divided by capacity, the V/C ratio, and by the level of congestion. Measuring the V/C ratio is valuable in examining the overall carrying capacity of the system. As the V/C ratio approaches 100%, the overall system level of service is reduced. Examining the level of congestion on the Guemes Island Ferry system is more complex, but gives a better indication of LOS during peak demand for ferry service. The V/C ratio calculations and examination of system congestion will focus on the vehicle carrying capacity of the M/V Guemes. The County has plans to increase capacity based on growth in ridership.

The vehicle carrying capacity of the M/V Guemes in 2013 was 368,808. The total number of vehicles in 2013 (194,786) was divided by the number of scheduled ferry crossings (16,764) in 2013, which resulted in an average of 11.6 vehicles per scheduled ferry crossing. The 11.6 average vehicles per scheduled ferry crossing was divided by the 22 vehicle capacity of the M/V Guemes, which resulted in an average volume-to-capacity (V/C) of 53%.

## 3.4 Transit

Transit service, in contrast to level of service standards for streets and roads, is often measured in terms of the quality of service (QOS), which takes into account additional factors beyond delay to assess the quality of transit service in an area. Skagit Transit in association with Island County and WSDOT has an established policy to "develop coordinated transportation quality of service standards." Additional QOS metrics may include service coverage, scheduling, capacity, information dissemination, passenger loads, reliability, travel time, cost, safety, and security and passenger comfort (Skagit/Island, 2010). Skagit Transit aims to maintain existing levels of service. Skagit Transit has established the following goals for service delivery:

**1. Preservation.** Preserve and extend prior investments in existing transportation facilities and the services they provide to people and commerce.



13: Implementation and Monitoring

♦ Exhibit List ♦

#### Preface

- 1 Contents
- 2 Land Use
- 3 Rural
- 4 Natural Resource Lands
- 5 Environment
- 6 Shoreline
- 7 Housing
- 8 Transportation
- 9 Utilities
- 10 Capital Facilities
- 11 Economic

  Development
- 12 Climate and Resiliency
- 13 Implementation

Appendices

423

- **2. Safety.** Education, training and enforcement to save lives, reduce injuries and protect property.
- **3** .**Stewardship.** To continuously improve the quality, effectiveness, and efficiency of the transportation system.
- **4. Mobility.** To facilitate movement of local and commuting citizens to contribute to a strong economy and a better quality of life for Skagit County residents.
- **5. Environmental Quality and Health.** To enhance regional quality of life through transportation investments that promote energy conservation, enhance healthy communities and protect the environment.

# 3.5 Actions to Meet LOS Standards

Based on the regional travel demand model, land use growth assumptions, and the County's TIP the County will meet its LOS standards on all County transportation facilities through the year 2036.



13: Implementation and Monitoring

♥ Exhibit List ♥

#### Preface

- 1 Contents
- 2 Land Use
- 3 Rural
- 4 Natural Resource Lands
- 5 Environment
- 6 Shoreline
- 7 Housing
- 8 Transportation
- 9 Utilities
- 10 Capital Facilities
- 11 Economic

  Development
- 12 Climate and Resiliency
- 13 Implementation

**Appendices** 

424

# 4.0 Travel Forecast

GMA specifically requires cities and counties to forecast travel growth for at least ten years based on adopted land use plans. The standard process for forecasting travel on the roadway system is to develop a travel demand model. This model relies on forecasts of land uses (employment and housing) to estimate future trips on the county system. For the 2016 update, the County is using the 2036 horizon year to estimate transportation needs while the Skagit Council of Governments (SCOG) is using the horizon year of 2040 for the Regional Plan.

# 4.1 Travel Demand Model

Travel demand models are tools that provide valuable information to help transportation professionals study possible scenarios for the future. These scenarios could reflect land use alternatives, street network alternatives, or both. The County must develop a transportation system to accommodate anticipated long-term growth.

Under the direction of SCOG, the regional travel demand model was updated in 2015 to address updates to land use forecasts, transportation network improvements, and modeling best practices.

The travel demand model was also developed to assist Skagit County and local cities in long-term transportation planning. The 2036 Baseline model was built based on input from SCOG and its member agencies. This includes input on land use growth allocations and transportation improvements. The model was developed using Visum modeling software.

## 4.2 Land Use Forecasts

GMA requires that counties consult cities and allocate population growth within a range of projections provided by the Washington State Office of Financial Management (OFM). GMA also requires that counties consult with cities and size their Urban Growth Areas (UGAs) based on growth over a 20-year period. Last, GMA requires that comprehensive plans and development regulations provide sufficient land capacity for development to accommodate allocated housing and employment growth. (RCW 36.70A.110 and 115)

The update of the SCOG regional transportation model, and the pending Skagit County and cities comprehensive plan updates due June 30, 2016, present an opportunity to update the countywide population and job targets and allocations. The targets and allocations will inform UGA sizing as well as transportation modeling.



13: Implementation and Monitoring

♥ Exhibit List ♥

#### Preface

- 1 Contents
- 2 Land Use
- 3 Rural
- 4 Natural Resource Lands
- 5 Environment
- 6 Shoreline
- 7 Housing
- 8 Transportation
- 9 Utilities
- 10 Capital Facilities
- 11 Economic

  Development
- 12 Climate and Resiliency
- 13 Implementation

**Appendices** 

Skagit County and its cities will plan for a 20-year period that for GMA planning purposes will be the growth from a base year of 2015 to a horizon year of 2036.

## Land Use and Transportation Analysis Zones

The growth allocations were distributed to transportation analysis zones. Transportation analysis zones (TAZs) divide the model study area into geographic areas based on a number of factors including land use, roadways and natural landscape boundaries. The distributions considered:

### **Employment**

- Employment projection by UGA and sector
- Zoning
- Industrial Buildable Lands Analysis from ECONorthwest (2014)
- Calculated trips in 2012
- Taxable Retail Sales (TRS) from the Department of Revenue

### **Population**

- 2010 US Census and 2012 American Communities Survey (ACS)
- Population projections by UGA
- Skagit County Zoning (combined zoning layer that included the county and cities/UGAs)
- Skagit County Assessor parcel layer
- Envision 2060 Plan Trend 20-year plan model snapshot
- Skagit Instream Rule Area (water restricted rural areas)
- Ferry ridership projections

## **Population Projections and Allocations**

Starting with the OFM 2012 projections of population, county and city planners assessed factors that might affect which countywide projections to accept for the planning process. Factors they considered included: components of population change – natural and migration; historical growth rates; adjustments in previous OFM projections; and other unique factors and trends potentially affecting population growth. Historic growth and the 2012-2040 OFM growth projections are shown in Exhibit 2.



13: Implementation and Monitoring

♥ Exhibit List ♥

#### Preface

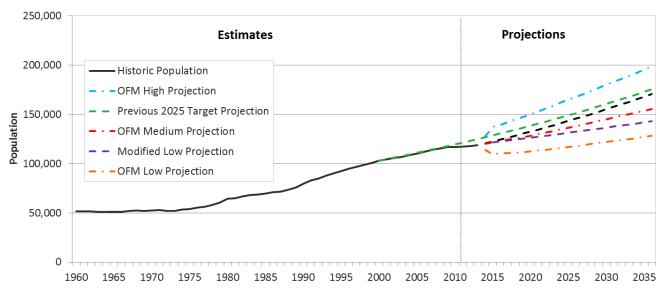
- 1 Contents
- 2 Land Use
- 3 Rural
- 4 Natural Resource Lands
- 5 Environment
- 6 Shoreline
- 7 Housing
- 8 Transportation
- 9 Utilities
- 10 Capital Facilities
- 11 Economic

  Development
- 12 Climate and Resiliency
- 13 Implementation

Appendices

426

Exhibit 25. 1960-2040 Population Growth



Source: Office of Financial Management, historical data and May 2012 projections

After review of a range of scenarios and factors, county and city planners developed population growth and allocation recommendations based on OFM Medium projections allocated to urban and rural areas by an 80/20 split reflecting trends and policy. UGAs would receive a share of population based on their current shares. Bayview Ridge population would be reduced to 0.2 percent to recognize the small number of existing buildable lots, and reallocated based on the current shares to remaining UGAs. The initial population allocations were approved by the Skagit County Growth Management Act Steering Committee on July 31, 2014 for preliminary planning purposes. See Exhibit 3.



13: Implementation and Monitoring

♥ Exhibit List ♥

#### Preface

- 1 Contents
- 2 Land Use
- 3 Rural
- 4 Natural Resource Lands
- 5 Environment
- 6 Shoreline
- 7 Housing
- 8 Transportation
- 9 Utilities
- 10 Capital Facilities
- 11 Economic

  Development
- 12 Climate and Resiliency
- 13 Implementation

**Appendices** 

427

Exhibit 26. Initial Population Growth and Distribution Allocation

UGA	2012 Population	2012-2015 Population Growth Forecast	2015-2036 Population Growth Forecast	2015-2036 Population Growth Forecast Allocation Percent	2036 Population Growth Forecast Allocation
Anacortes	16,090	308	5,895	16.5%	22,293
Burlington	10,393	71	3,808	10.7%	14,272
Mount Vernon	33,935	1,034	12,434	34.8%	47,403
Sedro-Woolley	12,431	83	4,555	12.7%	17,069
Concrete	873	0	320	0.9%	1,193
Hamilton	310	3	114	0.3%	427
La Conner	898	-1	329	0.9%	1,226
Lyman	441	2	162	0.5%	605
Bayview Ridge	1,812	-1	72	0.2%	1,883
Swinomish	2,489	15	912	2.6%	3,416
Rural (outside UGAs)	38,277	238	7,150	20.0%	45,665
Tota	l 117,949	1,752	35,751	100.0%	155,452

The figures apply to cities/towns including their associated UGAs. Source: BERK Consulting 2014

## **Employment Projections and Allocations**

For employment, the historical relationship between population and employment was considered to calibrate the countywide employment projection. The industry split also considered the following factors: Current industry distributions; recent trends and industry shifts; Washington State Employment Security Department (ESD) mid-term industry projections; and other unique factors and trends identified by the County and cities including an industrial lands analysis.

The planners considered different allocation scenarios that varied in how employment is allocated to specific geographic areas. Based on a review of all scenarios, the Planners developed recommended initial allocations that reflect trends in the Rural area at 9 percent, a share of jobs in Anacortes at 13 percent reflecting that local jurisdiction's review of employment data and discussions with local businesses, the I-5 Corridor share predominating at 73 percent, and a Towns & Tribal Land share of 5 percent.

The initial employment allocations were approved by the Skagit County Growth Management Act Steering Committee on July 31, 2014 for preliminary planning purposes and amended in 2015 to address additional consideration of the Northern State site through a multi-agency planning process. See Exhibit 27.



13: Implementation and Monitoring

♥ Exhibit List ♥

#### Preface

- 1 Contents
- 2 Land Use
- 3 Rural
- 4 Natural Resource Lands
- 5 Environment
- 6 Shoreline
- 7 Housing
- 8 Transportation
- 9 Utilities
- 10 Capital Facilities
- 11 Economic

  Development
- 12 Climate and Resiliency
- 13 Implementation

**Appendices** 



Exhibit 27. Initial Employment Growth and Distribution Allocation

							Additional			Percent:
	Net Growth						Allocation:	Net Growth	Total	2015-
2012	2012-2015	Resource	Retail	Industrial	Services	GovEdu	Northern State	2015-2036	2036	2036
8,166	238	0	92	702	806	476		2,076	10,480	11.0%
9,467	429	0	305	1,141	1,360	710		3,516	13,412	18.6%
16,024	479	0	201	874	1,936	1,774		4,785	21,288	25.4%
4,594	158	0	46	368	592	566	2,746	4,427	9,179	23.5%
347	11	0	9	7	8	85		109	467	0.6%
214	8	0	1	47	11	7		66	288	0.4%
1,053	38	0	26	63	115	125		329	1,420	1.7%
28	1	0	0	4	3	2		9	38	0.0%
1,434	222	0	1	1,436	305	57		1,799	3,455	9.5%
925	32	0	9	22	150	109		290	1,247	1.5%
7,749	147	0	47	558	379	463		1,447	9,343	7.7%
50,001	1,763	0	737	5,222	5,665	4,374	2,746	18,853	70,617	
		0.0%	3.9%	27.7%	30.0%	23.2%	14.6%	100.0%		
	8,166 9,467 16,024 4,594 347 214 1,053 28 1,434 925 7,749	8,166 238 9,467 429 16,024 479 4,594 158 347 11 214 8 1,053 38 28 1 1,434 222 925 32 7,749 147	2012         2012-2015         Resource           8,166         238         0           9,467         429         0           16,024         479         0           4,594         158         0           347         11         0           214         8         0           1,053         38         0           28         1         0           1,434         222         0           925         32         0           7,749         147         0           50,001         1,763         0	2012         Resource         Retail           8,166         238         0         92           9,467         429         0         305           16,024         479         0         201           4,594         158         0         46           347         11         0         9           214         8         0         1           1,053         38         0         26           28         1         0         0           1,434         222         0         1           925         32         0         9           7,749         147         0         47           50,001         1,763         0         737	2012         Resource         Retail         Industrial           8,166         238         0         92         702           9,467         429         0         305         1,141           16,024         479         0         201         874           4,594         158         0         46         368           347         11         0         9         7           214         8         0         1         47           1,053         38         0         26         63           28         1         0         0         4           1,434         222         0         1         1,436           925         32         0         9         22           7,749         147         0         47         558           50,001         1,763         0         737         5,222	2012         2012-2015         Resource         Retail         Industrial         Services           8,166         238         0         92         702         806           9,467         429         0         305         1,141         1,360           16,024         479         0         201         874         1,936           4,594         158         0         46         368         592           347         11         0         9         7         8           214         8         0         1         47         11           1,053         38         0         26         63         115           28         1         0         0         4         3           1,434         222         0         1         1,436         305           925         32         0         9         22         150           7,749         147         0         47         558         379           50,001         1,763         737         5,222         5,665	2012         2012-2015         Resource         Retail         Industrial         Services         GovEdu           8,166         238         0         92         702         806         476           9,467         429         0         305         1,141         1,360         710           16,024         479         0         201         874         1,936         1,774           4,594         158         0         46         368         592         566           347         11         0         9         7         8         85           214         8         0         1         47         11         7           1,053         38         0         26         63         115         125           28         1         0         0         4         30         57           925         32         0         9         22         150         109           7,749         147         0         47         558         37         463           50,001         1,763         5,222         5,665         4,374	Net Growth         Resource         Retail         Industrial         Services         GovEdu         Allocation: Northern State           8,166         238         0         92         702         806         476         477         478 <td< td=""><td>Net Growth         Resource         Retail         Industrial         Services         GovEdu         Allocation:         Net Growth           8,166         238         0         92         702         806         476         2015-2036           9,467         429         0         305         1,141         1,360         710         40         3,516           16,024         479         0         201         874         1,936         1,774         4,785         4,825           4,594         118         0         46         368         592         566         2,746         4,427           347         11         0         9         7         8         85         2,746         4,427           347         11         0         9         7         8         85         2,746         4,427           347         11         0         9         7         8         85         2         109         66           1,053         38         0         26         63         115         125         2         9         9           1,434         222         0         1         1,436         305</td><td>Net Growth         Resource         Retail         Industrial         Services         GovEdu         Northern State         2015-2036         2036           8,166         238         0         92         702         806         476         2,076         10,480           9,467         429         0         305         1,141         1,360         710         4,785         2,076         10,480           1,024         479         0         201         874         1,936         1,774         4,785         21,288           4,594         158         0         46         368         592         566         2,746         4,427         9,179           347         11         0         9         7         8         85         109         467           214         8         0         1         47         11         7         66         288           1,053         38         0         26         63         115         125         2         329         1,420           28         1         0         0         4         3         2         5         1,779         3,555           925         32<!--</td--></td></td<>	Net Growth         Resource         Retail         Industrial         Services         GovEdu         Allocation:         Net Growth           8,166         238         0         92         702         806         476         2015-2036           9,467         429         0         305         1,141         1,360         710         40         3,516           16,024         479         0         201         874         1,936         1,774         4,785         4,825           4,594         118         0         46         368         592         566         2,746         4,427           347         11         0         9         7         8         85         2,746         4,427           347         11         0         9         7         8         85         2,746         4,427           347         11         0         9         7         8         85         2         109         66           1,053         38         0         26         63         115         125         2         9         9           1,434         222         0         1         1,436         305	Net Growth         Resource         Retail         Industrial         Services         GovEdu         Northern State         2015-2036         2036           8,166         238         0         92         702         806         476         2,076         10,480           9,467         429         0         305         1,141         1,360         710         4,785         2,076         10,480           1,024         479         0         201         874         1,936         1,774         4,785         21,288           4,594         158         0         46         368         592         566         2,746         4,427         9,179           347         11         0         9         7         8         85         109         467           214         8         0         1         47         11         7         66         288           1,053         38         0         26         63         115         125         2         329         1,420           28         1         0         0         4         3         2         5         1,779         3,555           925         32 </td

The figures for cities/towns include their associated UGAs. Sector splits are based on ESD projections. ESD mid-term growth rates were applied to 2012 base employment. ESD Projections are for non-farm jobs and exclude proprietors, self-employed, unpaid family or volunteer workers, farm workers, and domestic workers. Source: Skagit Council of Governments 2014; BERK Consulting 2014

## 4.3 Travel Forecasts

The land use forecasts for Skagit County and local cities were used in the SCOG travel demand model to develop travel forecasts for vehicle trips. As would be expected based on the land use allocations, the greatest growth in vehicle trips was in the urban centers and along Interstate 5 and other state highways that connect these urban centers to other urban centers in the region. Most county roadways did not see the same amount of growth as exhibited in urban centers. Looking at the higher volume county roadways, the annual growth rate of vehicle trips ranged from 0.3 to 1.2 percent per year. The estimate of future daily trips on county roadways is shown in the next section, in Exhibit 28.

## 4.4 Forecasts for Other Modes

The SCOG travel demand model is primarily used for forecasting vehicle transportation modes, which is the dominant dominate mode in Skagit County. Forecasts and long-range planning for other transportation modes has been developed in separate planning processes and documents, and those findings are summarized below.



13: Implementation and Monitoring

♥ Exhibit List ♥

#### Preface

- 1 Contents
- 2 Land Use
- 3 Rural
- 4 Natural Resource Lands
- 5 Environment
- 6 Shoreline
- 7 Housing
- 8 Transportation
- 9 Utilities
- 10 Capital Facilities
- 11 Economic

  Development
- 12 Climate and Resiliency
- 13 Implementation

**Appendices** 

### **Transit**

While Skagit Transit has not done any long term forecasts of ridership, it does have a Six Year Transit Development Plan for 2014-2019 that established the six transportation goals discussed in Section 3.4. Additional information on revenue forecasts and improvements in services, facilities and equipment over the next six years are available in Skagit Transit's Six Year Transit Development Plan.

## **Non-motorized Transportation**

Some bicycle and equestrian use statistics are available from a 1995 survey that was taken as a part of the development of the Parks and Recreation Plan and the Non-motorized Transportation Plan. However, no use forecasts have been made.

## **Skagit County Ferry**

The County's Ferry Replacement Plan (2013) indicates that vehicle ridership peaked in 2003 with 208,723 vehicles served and that passenger ridership continued to grow until it peaked in 2007 at 422,257. Passenger ferry ridership is expected to increase by 10 percent from 2007 to 2033.

## **Freight Transport**

The 2014 WSDOT Freight Mobility Plan forecasts a substantial increase in freight traffic for some modes while others are anticipated to remain relatively flat during the period from 2011 to 2030. The increase in freight tonnage moved by trucks is anticipated to increase by 80 percent while rail demand is expected to double during the planning period. Freight traffic on the state's waterways is also forecast to increase. Multimodal freight demand is also expected to increase as a result of population increases and growth in domestic manufacturing. Freight transported by pipeline is anticipated to remain flat due to capacity limitations through 2030.



13: Implementation and Monitoring

♥ Exhibit List ♥

#### Preface

- 1 Contents
- 2 Land Use
- 3 Rural
- 4 Natural Resource Lands
- 5 Environment
- 6 Shoreline
- 7 Housing
- 8 Transportation
- 9 Utilities
- 10 Capital Facilities
- 11 Economic

  Development
- 12 Climate and Resiliency
- 13 Implementation

**Appendices** 

430

# 5.0 State and Local System Needs

At the heart of GMA Transportation Planning requirements is the determination by the planning jurisdiction of its transportation needs. There are several types of transportation modes that can be evaluated for improvement needs. In this section, the evaluation focuses primarily on needs in the road system along road segments.

# 5.1 Baseline Assumptions

The 2036 Baseline model was developed based on capacity improvement projects identified in prior plans and project lists prepared by WSDOT, Skagit Council of Governments, Washington State Ferries, and the other adjacent cities. Some of these improvements are funded or are expected to be funded in the next few years. These projects were generally limited in scope, within urban areas, and did not dramatically change County traffic patterns from existing conditions.

# **5.2** Baseline Capacity Needs

A major focus of the GMA transportation planning requirements is on the determination of level of service deficiencies and on funding transportation projects to address them. In essence, the GMA places congestion reduction as the primary goal for the long-range road improvement plan.

In Skagit County, traffic volumes on County roads are low and maintenance of the existing County road system takes precedence over road construction. Because of this, road improvements rely more on the priority array than on level of service deficiencies. Projects on the 2016 TIP list reflect this priority array.

In addition, the travel demand model was reviewed to understand if any roadway segments have volumes that are near the roadway capacities coded in the as well as estimate growth in traffic at "High Traffic County Road Segments" as identified by the County. The 2036 Baseline model confirmed that only the currently identified High Traffic County Road Segments had volumes approaching capacity.

Exhibit 28 below shows the estimated AADT at High Traffic County Road Segments (as defined in the *Skagit County Road Segment and Intersection Concurrency*, Skagit County, 2014). As shown in Exhibit 28, the County segments along Cook Road and Pioneer Highway are anticipated to remain at volumes levels consistent with LOS D.



13: Implementation and Monitoring

♥ Exhibit List ♥

#### Preface

- 1 Contents
- 2 Land Use
- 3 Rural
- 4 Natural Resource Lands
- 5 Environment
- 6 Shoreline
- 7 Housing
- 8 Transportation
- 9 Utilities
- 10 Capital Facilities
- 11 Economic

  Development
- 12 Climate and Resiliency
- 13 Implementation

**Appendices** 

431

However, this LOS does not take into account intersection operations or railroad crossing impacts. It is anticipated that existing traffic congestion along Cook Road between I-5 and Green Road will worsen with additional intersection volumes and with increased railroad crossing delays (See *SCOG Rail Crossing Study*, 2016). Exhibit 30 shows that the County has already identified a planned capacity improvement project for this roadway segment that includes possible grade-separation from the railroad or other mitigation measures.

Exhibit 28. 2014 and 2036 Forecasted Traffic Volumes

Roadway <sup>1</sup>	Segment	2014 ADT <sup>2</sup>	2014 LOS <sup>3</sup>	2036 ADT4	2036 LOS
Cook Rd	I-5 SB Ramps to NB Ramps	12,000	WSDOT <sup>5</sup>	14,300	WSDOT
Cook Rd	I-5 NB Ramps to Old Hwy 99	15,600	WSDOT <sup>5</sup>	16,800	WSDOT
Cook Rd	Old Hwy 99 to Green Road	12,300	D	13,200	D
Cook Rd	Green Road to Collins Rd	11,100	D	12,000	D
Cook Rd	Collins Rd to Klinger St	10,900	D	11,600	D
Pioneer Hwy	County Line to Milltown Rd	8,000	С	10,500	D
Pioneer Hwy	Milltown Rd to Fir Island Rd	7,600	С	10,000	D

- 1. Segments as identified in Skagit County, Road Segment and Intersection Concurrency, Skagit County, 2014
- 2. Average Daily Traffic volumes as reported in the Concurrency report.
- 3. Level of Services as reported in the Concurrency report, based on the Highway Capacity Manual (TRB, 2010).
- 4. Average Daily Traffic volumes forecasts based on model growth rates from the SCOG Travel Demand Models for 2013 and 2036.
- 5. These Cook Road segments are within WSDOT right-of-way.

Source: Transpo, 2015.

The travel demand model was also reviewed to understand impacts to state-owned facilities. The roadway segments on state routes were reviewed if volumes were near capacity. Sections of Interstate 5 through Burlington and Mount Vernon are forecast to be at 85 to 105 percent of capacity, a slight increase from existing conditions. Interstate 5 near the Cook Road Interchange is expected to be at 80 to 85 percent of capacity in 2036, and increase from 65 to 75 percent today. Small sections of SR 20 in Anacortes, Burlington, and Sedro-Woolley would be 80 to 90 percent of capacity, compared to existing conditions where these sections are below 80 percent. Sections of SR 536 in Mount Vernon are forecast to be 80 to 110 percent of capacity in 2036, up from 80 to 90 percent today. The other state routes in the model (SR 9, SR 11, SR 534, and SR 538) are forecast to remain below 80 percent of capacity. The only state route mentioned above that is



13: Implementation and Monitoring

♥ Exhibit List ♥

#### Preface

- 1 Contents
- 2 Land Use
- 3 Rural
- 4 Natural Resource Lands
- 5 Environment
- 6 Shoreline
- 7 Housing
- 8 Transportation
- 9 Utilities
- 10 Capital Facilities
- 11 Economic

  Development
- 12 Climate and Resiliency
- 13 Implementation

**Appendices** 

432

outside a local city is Interstate 5 near the Cook Road Interchange, though mainline volumes are still well below capacity. Exhibit 26 shows that the County has already identified a planned capacity improvement project for the Interstate 5/Cook Road interchange area.

# 5.3 Bridges

Skagit County's 110 bridges are in reasonably good condition. There are some structural deficiencies on a few bridges in the County in handling heavy loads. While a number of the bridges are considered functionally obsolete by state and federal standards for bridge reconstruction, none meet Level of service problems, based on vehicle traffic congestion measures.

A detailed analysis of each bridge in the County has not been made for this plan. However, the Engineering Division estimates that 4 or 5 bridge structures will need to be replaced over the next 20 years due to structural deficiencies and future growth. The Annual Bridge Report is available in the Engineering Department of Public Works for review upon request. See project list in Exhibit 30 for current projects.

# 5.4 Non-motorized Transportation Needs

The Skagit Regional Transportation Plan will identify regional needs for bicyclists and pedestrians in several contexts and based on needs and projects identified by local agencies. The plan will identify regional deficiencies in conditions for bicycling based on access, safety, mobility and connectivity.

# 5.5 Ferry Needs

A *Guemes Island Ferry Fourteen-Year Capital Improvement Plan 2015-2028* was approved in December of 2014 to meet the ongoing RCW requirement to produce a 14-year long-range capital improvement plan. The 2016 TIP includes \$12,500,000 in federal and state funds to replace or modify the current Guemes Island ferry to meet current and future needs, in addition to repaving the ferry parking facility. The project is scheduled to begin in 2020. See project list in Exhibit 30.

# 5.6 Transit Needs

As mentioned in a previous element, Skagit Transit has done a six-year Transit Development Plan for 2014-2019. This plan lays out various equipment purchases and other planned expenditures



13: Implementation and Monitoring

♥ Exhibit List ♥

#### Preface

- 1 Contents
- 2 Land Use
- 3 Rural
- 4 Natural Resource Lands
- 5 Environment
- 6 Shoreline
- 7 Housing
- 8 Transportation
- 9 Utilities
- 10 Capital Facilities
- 11 Economic

  Development
- 12 Climate and Resiliency
- 13 Implementation

**Appendices** 

over the six-year period. In addition, there are some service improvement goals, which are listed in the Plan. As mentioned previously, substantial increases in ridership are expected over the next six years.

# 5.7 20-year Project List (2016-2036)

Exhibit 30 below shows the projects anticipated for the transportation system in Skagit County over the next 20 years. The project list includes the following types of projects:

- Capacity/Operations: Projects that are needed to improve the roadway capacity or traffic operations
- **Reconstruct/Repair**: Projects that bring the project back up to county design standards, in addition to improving the safety of the roadway.
- Safety: Project related to safety that do not change the structure of the roadway
- Non-Motorized: Projects related to non-motorized travel modes
- Studies: Projects related to studies
- **Bridge**: Projects that involve repairing or replacing existing bridges. These do not include any capacity improvement bridge projects
- Ferry/Dock: Projects related to water transport
- Programs: Annual programs administered by the County to improve transportation facilities

433



13: Implementation and Monitoring

♥ Exhibit List ♥

#### Preface

- 1 Contents
- 2 Land Use
- 3 Rural
- 4 Natural Resource Lands
- 5 Environment
- 6 Shoreline
- 7 Housing
- 8 Transportation
- 9 Utilities
- 10 Capital Facilities
- 11 Economic

  Development
- 12 Climate and Resiliency
- 13 Implementation

Appendices

## Exhibit 29. Project Locations



Source: Skagit County, 2015

Exhibit 30. 20-year Transportation Capital Projects, 2016-36

ID	Project	Location	Description	Project Cost
Ca	pacity/Operations			
7	Cook Road Reconstruction	I-5 to Green Rd	Capacity improvements at Cook Road/Old Hwy 99; Potential I-5 ramp improvements; Potential railroad crossing improvements.	\$15,483,040
8	Cook Road Signal Advance Warning	East leg of Cook Rd/Old Hwy 99 Intersection	Install signal warning flashers when westbound signal is changing. Will also upgrade intersection signal hardware.	\$54,000



13: Implementation and Monitoring

♥ Exhibit List ♥

#### Preface

- 1 Contents
- 2 Land Use
- 3 Rural
- 4 Natural Resource Lands
- 5 Environment
- 6 Shoreline
- 7 Housing
- 8 Transportation
- 9 Utilities
- 10 Capital Facilities
- 11 Economic Development
- 12 Climate and Resiliency
- 13 Implementation

Appendices

435

ID	Project	Location	Description	Project Cost
ן טו	Project	LOCALIOII	Description	Project Cost

# Reconstruct/Repair

1	Bow Hill Road Reconstruction	Old Hwy 99 to Darrk Ln	Reconstruct roadway	\$3,304,170
2	Bradshaw Road Rehabilitation	Summers Dr to McLean Rd	Rehab and resurface concreate roadway	\$1,650,000
4	Cascade River Road Stabilization	East county	Stabilize roadway	\$85,000
6	Concrete Sauk Valley Road Stabilization	MP 13.0	Bank stabilization along Sauk River	\$1,000,000
12	Francis Road Section 1	MP 5.05 to 5.66 (near SR 9)	Reconstruct roadway, SR 9 intersection improvements	\$1,425,000
13	Francis Road Section 3	MP 2.75 to 3.75	Reconstruct roadway and bridges	\$3,644,143
14	Francis Road Section 4	MP 1.48 to 2.75	Reconstruct roadway and bridges	\$4,422,000
16	Fruitdale/Kalloch Road Arterial Improvements	Vicinity of Fruitdale Rd and Kalloch Rd Intersection	Repair and widen to arterial standards	\$2,270,000
17	Green Road Rehabilitation	Cook Rd to Kelleher Rd	Repair surface	\$500,000
21	Josh Wilson Road Phase 1	Jensen Ln to Avon Allen Rd	Reconstruct to improve roadway to standards	\$1,870,520
22	Josh Wilson Road Phase 2	SR 11 to Avon Allen Rd	Reconstruct to improve roadway to standards	\$4,166,670
23	Josh Wilson Road Phase 3	Jenson Ln to Emily Ln	Reconstruct to improve roadway to standards	\$1,684,730
24	Josh Wilson Road Phase 4	Higgins Airport Way to Farm to Market Rd	Reconstruct to improve roadway to standards	\$1,910,350
29	Peterson Road	Bayview Ridge neighborhood to Higgins Airport Way	Improve to urban standards \$3,853,763	
30	River Bend Road Improvements	West of Burlington	Repair and raise roadway	\$850,000
37	South Shore Road	Guemes Island	Stabilize roadway	\$75,000



13: Implementation and Monitoring

♦ Exhibit List ♦

#### Preface

- 1 Contents
- 2 Land Use
- 3 Rural
- 4 Natural Resource Lands
- 5 Environment
- 6 Shoreline
- 7 Housing
- 8 Transportation
- 9 Utilities
- 10 Capital Facilities
- 11 Economic

  Development
- 12 Climate and Resiliency
- 13 Implementation

Appendices

436

ID	Project	Location	Description	Project Cost	
38	South Skagit Highway Mill Creek Savage Creek Habitat Restoration	S Skagit Hwy at Mill Creek	Study to identify ways to improve fish habitat and bridge maintenance at Mill Creek, including possible realignment	\$10,000,000	
39	South Skagit Highway Milepost 4.0	MP 4.0	Stabilize roadway	\$300,000	
	Safety				
9	Dodge Valley Road Barrier Protection	Chilberg Rd to Best Rd	Install new guardrail at various locations to improve safety	\$400,000	
28	Old Highway 99 North Illumination	Morton Rd Vicinity	Install lighting to improve safety along approximately half-mile of Old Hwy 99	\$166,000	

# Non-Motorized

5	Centennial Trail	Big Rock to Clear Lake	Construct pedestrian/bicycle trail	\$2,030,000
	Bicycle Route 5 (Coast Millennium Trail) Safety/Mobility Improvement Study <sup>24</sup>	Southern County line to Bayview State Park	This is an existing north / south multimodal transportation corridor from the Southern County Line north to Bay View State Park which passes through the Town of La Conner and Bay View utilizing County roads and the existing Padilla Bay Trail. The projects would include paved shoulder widening, trail improvements, and signing along the corridor. Connects or will ultimately connect to bicycle routes in Whatcom and Snohomish Counties.	\$200,000
	North Fork Bridge Safety Project	North Fork Bridge	Improvements to the bridge to increase driver awareness and bicyclist safety; located on Bicycle Route 5 (Coast Millennium Trail). The project would install rider activated flashing beacons and signs warning motorist of bicycles on the bridge.	\$7,000

<sup>&</sup>lt;sup>24</sup> A designated regional bike route is a route that Skagit County in collaboration with cities, towns, and user groups identified as existing corridors that are used by non-motorized users, especially bicyclists. Following guidance from WSDOT, the routes are named and numbered to be consistent with what other counties and jurisdictions have named the routes.



13: Implementation and Monitoring

♥ Exhibit List ♥

### Preface

- 1 Contents
- 2 Land Use
- 3 Rural
- 4 Natural Resource Lands
- 5 Environment
- 6 Shoreline
- 7 Housing
- 8 Transportation
- 9 Utilities
- 10 Capital Facilities
- 11 Economic Development
- 12 Climate and Resiliency
- 13 Implementation

Appendices

437

ID	Project	Location	Description	Project Cost
	Existing Bicycle Route 14 Shoulder Enhancements	Mount Vernon to Mclean Rd. Rest Area	Bicycle Route 14 is an existing east/west multimodal transportation corridor from Mount Vernon to Bicycle Route 5 (Coast Millennium Trail) utilizing McLean Road. The project would include shoulder maintenance and widening where needed with the addition of signing.	\$100,000
	McLean Road Bicycle Rest Area	Best Road and McLean Road	A rest stop with amenities for the bicycle/pedestrian community positioned at the intersection of Best Road and McLean Road and centrally located between Skagit County's major destinations. This rest area would include bicycle racks, picnic area, toilets, and informational signing of bicycle routes and trails in the area.	\$300,000
	Peterson Road	Bayview Ridge from Avon Allen Road to Higgins Airport Way	Improve/widen roadway to urban standards adding sidewalks or trail. This project is in the County's adopted 2016-2022 Six-Year TIP.	\$3,900,000
	Guemes Ferry Trail	Ferry terminal to Edens Rd	A separated trail located on Guemes Island, adjacent to Guemes Island Road, that connects the ferry landing to Schoolhouse Park. The project would improve safety and mobility for a growing number of bicyclists and pedestrians. This project would construct a multi-use trail connecting the Ferry Terminal to the Community Center and Park near Edens Road. Where possible it would utilize adjacent right-of-way along Guemes Island Road.	\$1,400,000
	Cascade Trail – Wiseman Creek Boardwalk	East County near Hamilton	Boardwalk through Wiseman Creek area to reduce impact to fish and increase recreational value of trail.	\$300,000



13: Implementation and Monitoring

### Preface

- 1 Contents
- 2 Land Use
- 3 Rural
- 4 Natural Resource Lands
- 5 Environment
- 6 Shoreline
- 7 Housing
- 8 Transportation
- 9 Utilities
- 10 Capital Facilities
- 11 Economic Development
- 12 Climate and Resiliency
- 13 Implementation

Appendices

438

ID	Project	Location	Description	Project Cost
	Bicycle Route 13 (Centennial Trail) Corridor Study	State Route 9 and County Roads	This is an existing north/south multimodal transportation corridor from the southern County Line to the northern County Line adjacent or parallel to State Route 9 and County roads. The proposed project envisions a 10 foot paved trail and a grass shoulder for equestrian use, consistent with the Snohomish County trail sections. The corridor study would consider issues including available right of way, property impacts, shoulder widths, and alignment. Coordination with Snohomish and Whatcom counties would also be appropriate to link to their facilities.	\$200,000
	US Bicycle Route 10 (Coast to Cascades Trail) Corridor Study	State Route 20 corridor	This is an existing east / west multimodal transportation corridor from Fidalgo Island to the Town of Concrete and east County line utilizing State Route 20, City and County roads and trails. The study would consider shoulder widening where necessary and trail construction and/or existing trail improvements.	\$200,000

# Studies

35	Skagit River Bridge Modification and I-5 Protection Project	Transportation facilities near Skagit River	Study potential modifications of transportation facilities to improve flood control along Skagit River	\$1,199,700
	Bridge			
3	Burlington Northern Overpass (Old Highway 99)	Cook Rd to Dahlstedt Rd	Replace timber trestle bridge over railroad	\$17,104,317
15	Friday Creek Bridge (Old Highway 99)	North of Bow Hill Rd	Replace bridge deck and repair bridge	\$320,000
18	Hard Creek Bridge Replacement	East county	Replace damaged bridge	\$1,098,000
20	Illabot Creek Alluvial Fan Restoration	Rockport Cascade Rd	Construct 2 bridges to restore original channels	\$3,621,806
25	Lower Finney Creek Bridge Repairs	S Skagit Hwy west of Concrete	Replace bridge deck and repair bridge	\$304,000
27	North Fork Skagit Bridge Replacement (#40037)	Best Rd	Replace Bridge	\$25,000,000



13: Implementation and Monitoring

### Preface

- 1 Contents
- 2 Land Use
- 3 Rural
- 4 Natural Resource Lands
- 5 Environment
- 6 Shoreline
- 7 Housing
- 8 Transportation
- 9 Utilities
- 10 Capital Facilities
- 11 Economic Development
- 12 Climate and Resiliency
- 13 Implementation

Appendices

439

ID	Project	Location	Description	Project Cost
32	Samish River Bridge Repair (Old Hwy 99 N)	Old Hwy 99	Replace bridge deck and repair bridge	\$732,500
40	Thomas Creek Bridge (Old Hwy 99 N)	Old Hwy 99, south of Kelleher Rd	Replace Bridge	\$2,000,000
41	Upper Finney Creek Bridge (Strengthening)	East County	Strengthen bridge for truck use	\$1,136,200
	BN-Overpass Replacement		The project will demolish the existing wood super structure and deteriorating concrete deck with a new overpass The current bridge is the County's lowest rated bridge and is currently supported by temporary shoring to maintain the current legal load limits; it is rated as structurally deficient and functionally obsolete.	\$17,000,000
	Three Bridges Deck Repair			\$2,000,000
	Bridge Painting	Various Locations	Paint 10 steel bridges	\$11,000,000
	Nookachamps Bridge	Big Lake	Replace bridge	\$5,000,000
	Ferry/Dock			
43	Guemes Ferry Boat Replacement or Overhaul		Replace/overhaul ferry	\$12,000,000
42	Guemes Ferry Parking Lot Improvements	Guemes Island	Improve parking area	\$250,000
34	Sinclair Island Marine Access (#40160)	Sinclair Island	Repair/replace dock facility	\$2,210,000
Pro	ograms			
10	Emergent Projects at Various Locations		Address emergency repairs, minor construction, and safety improvement projects	\$60,000
11	Fish Passage Emergent Projects		Address projects that improve fish passage	\$30,000
19	Hot Mix Asphalt Overlay Project		Address various roadway locations that have poor pavement ratings \$604,660	
26	Non-Motorized Emergent Projects		Address various non-motorized type projects	\$30,000



# Comprehensive Plan

2025-2045

13: Implementation and Monitoring

♥ Exhibit List ♥

#### Preface

- 1 Contents
- 2 Land Use
- 3 Rural
- 4 Natural Resource Lands
- 5 Environment
- 6 Shoreline
- 7 Housing
- 8 Transportation
- 9 Utilities
- 10 Capital Facilities
- 11 Economic Development
- 12 Climate and Resiliency
- 13 Implementation

Appendices

440

ID	Project	Location	Description	Project Cost
31	Safety Improvement Emergent Projects		Address safety improvement projects	\$120,000
33	School Safety Emergent Projects		Address safety projects related to schools	\$6,000
36	Slope Stabilization Emergent Projects		Address slope stabilization projects	\$90,000

Source: Skagit County, 2015

## Exhibit 31. Capital Project Cost Summary

Project List	Cost
20-year (2016-2036) Project List Total	\$170,668,569

Source: Skagit County, 2016; BERK, 2016



13: Implementation and Monitoring

♥ Exhibit List ♥

#### Preface

- 1 Contents
- 2 Land Use
- 3 Rural
- 4 Natural Resource Lands
- 5 Environment
- 6 Shoreline
- 7 Housing
- 8 Transportation
- 9 Utilities
- 10 Capital Facilities
- 11 Economic

  Development
- 12 Climate and Resiliency
- 13 Implementation

**Appendices** 

441

# 6.0 Non-Motorized Transportation

This section of the Transportation Element Technical Appendix focuses on non-motorized travel alternatives for Skagit County and constitutes the County's Non-Motorized Transportation Plan. The Non-Motorized Transportation Plan was adopted as Chapter X (10) of the County's Transportation Systems Plan by the Board of County Commissioners in 2004 (Ordinance O20040009), following several years of work. The non-motorized plan is a key component of the transportation element of the Skagit County Comprehensive Plan. Non-motorized plan are essential in the development of programs and funding for a variety of public facilities, including Federal funding support for sidewalks, access to transit activities, trails and road improvement projects. Facilities and issues that involve travel by bicycle, on foot, and to a lesser extent on horseback are addressed and a number of key recommendations are made. The overall long-term goal is to achieve a safe, convenient, cost-efficient and countywide non-motorized transportation system. Specifically, development and adoption of the Non-motorized Transportation Plan meets policy and legislation direction from the Washington Growth Management Act and the Skagit County Comprehensive Plan, and is consistent with policies adopted by SCOG and the Washington State Department of Transportation.

# Non-motorized Transportation Planning Objectives and General Policies

The purpose of the NMTP is to provide a framework for the development of non-motorized transportation facilities and strategies that can satisfy current and future needs of the people of Skagit County and to meet the expectations and requirements of both the Skagit County Comprehensive Plan and state statutes. To accomplish this, general goals, several long-term objectives and a number of specific policies have been developed which address the needs of bicycle, pedestrian and equestrian modes of travel, as well as intermodal opportunities within the larger transportation system.

Non-motorized Transportation goals focus on three major themes: 1) the overall non-motorized transportation system, 2) specific facilities and design standards that comprise the system, and 3) related issues involving public safety, education and law enforcement.

### Objective #1 The Non-motorized Transportation System

To provide a safe, efficient and interconnected system of on- and off-street facilities, including trails and bikeways that link populated areas of the county with important travel destinations, including activity centers, educational centers (high schools and colleges) and residential areas.



13: Implementation and Monitoring

♥ Exhibit List ♥

#### Preface

- 1 Contents
- 2 Land Use
- 3 Rural
- 4 Natural Resource Lands
- 5 Environment
- 6 Shoreline
- 7 Housing
- 8 Transportation
- 9 Utilities
- 10 Capital Facilities
- 11 Economic

  Development
- 12 Climate and Resiliency
- 13 Implementation

Appendices

442

#### Policies:

- The Skagit County non-motorized transportation system is comprised of all streets and highways to which access by bicyclists and pedestrians is permitted, separated trails and pathways which have a transportation function as defined in this plan, and any system or design accommodations meant to serve non-motorized users.
- In addition to the system described above, Skagit County will identify and map a countywide system of key streets and separated shared use facilities which are high priority facilities for specific non-motorized improvements and/or development and consistent with the regional non-motorized system. However, most non-motorized improvements on this network will be made when general reconstruction, major maintenance or new construction allows application of new design standards to be applied as a cost-effective element of the overall project.
- New and reconstructed roads across Skagit County should be designed and constructed to a standard which accommodates the safety, mobility and access needs of pedestrians, bicyclists and (where appropriate) equestrians. It is understood that on certain rural road facilities standards of accommodation may be met without specific facility upgrades.
- Provide for the diverse needs of bicycle, pedestrian and equestrian modes through appropriate routing and the utilization of single-use and shared-use facilities.
- Connect all significant traffic generators (such as neighborhoods and communities) with each other as well as with a wide variety of destinations including schools, employment and commercial centers, medical and social service centers, shopping areas, recreation sites and facilities (public and private), scenic areas, transit stops, ferry terminals, rail and other transportation stations, touring destinations, and the non-motorized facilities and systems of adjoining counties.
- Provide convenient access to and from abutting sites and facilities.
- Promote the development of a cost-effective non-motorized transportation system in terms of right-of-way acquisition, design, development, maintenance and the incorporation of non-motorized facilities into multi-modal facilities.
- Utilize existing public and quasi-public lands in the development of the non-motorized transportation system.
- Accommodate, where appropriate, recreational use of the non- motorized transportation system.



13: Implementation and Monitoring

♥ Exhibit List ♥

#### Preface

- 1 Contents
- 2 Land Use
- 3 Rural
- 4 Natural Resource Lands
- 5 Environment
- 6 Shoreline
- 7 Housing
- 8 Transportation
- 9 Utilities
- 10 Capital Facilities
- 11 Economic

  Development
- 12 Climate and Resiliency
- 13 Implementation

**Appendices** 

443

• Coordinate system planning, funding, design and development with other local, regional, state, federal and tribal jurisdictions.

### Objective #2 Facilities & Standards

To achieve a high standard in meeting the needs of bicyclists, pedestrians and equestrians through appropriate planning, design, construction and maintenance of user-friendly facilities, including single-user and multi-user trails, roads and road shoulders, bikeways, bike lanes and related improvements.

#### Policies:

- Skagit County should strive to provide safety for bicyclists of all abilities through enhanced transportation system design. Current AASHTO and WSDOT standards should be (and are) used as a minimum standard to be applied on local and regional facilities to be considered for funding through state and regional programs.
- Encourage land and transportation system development that accommodates the needs of bicyclists, pedestrians and (where appropriate) equestrians.
- Remove or minimize hazards, barriers and impediments to non-motorized transportation.
- Preserve or acquire land, easements or other access to railroad grades (including rail-banking), utility corridors, unique open space areas, or other potential corridors that may be valuable for future trail development. Such preservation and acquisition shall include due consideration of needs of adjacent residents and property owners, and should primarily serve transportation purposes if transportation funds are used in the development of such facilities.
- Establish minimum bicycle parking standards for subdivision and development activities including acceptable rack design.
- Skagit County shall make every effort as defined by the implementation of the Americans with Disabilities Act to accommodate the needs of the disabled in the design and operation of transportation facilities.
- Promote the development of facilities which are aesthetically pleasing and complementary to the natural surroundings and that also respect the County's unique character.



13: Implementation and Monitoring

♥ Exhibit List ♥

#### Preface

- 1 Contents
- 2 Land Use
- 3 Rural
- 4 Natural Resource Lands
- 5 Environment
- 6 Shoreline
- 7 Housing
- 8 Transportation
- 9 Utilities
- 10 Capital Facilities
- 11 Economic

  Development
- 12 Climate and Resiliency
- 13 Implementation

**Appendices** 

444

### Objective #3 Safety, Education & Enforcement

The County should increase education, information and traffic enforcement efforts associated with non-motorized transportation as a means of lowering collision and injury rates associated with these modes. Such efforts should extend to all highway users, including motorists. New programs and initiatives that further these aims should be integrated into existing safety, education and enforcement efforts within the County. Programs which specifically address non-motorized travel should be developed in conjunction with user groups, school districts and law enforcement agencies as demand for these programs grows.

#### Policies:

- Promote the safe use of facilities and conformance with rules of the road by all road users.
- Promote community and school-based educational programs that teach and encourage safe bicycling including traffic safety and the use of bicycle helmets.
- Encourage reasonable and balanced enforcement of regulations for motorized and nonmotorized travel.
- Help build awareness among motorists of the rights and responsibilities of both motorists and cyclists and the importance of sharing the road.
- Encourage planning, design and educational programs that help minimize conflicts among users.

# **Skagit County Non-Motorized Transportation Plan Specific Policies**

## **General Facility Recommendations:**

Maintenance of existing facilities, especially regular sweeping of paved road shoulders, is a high priority. Shoulder sweeping of primary on-street routes can potentially bring the greatest benefit to non-motorized travel at the lowest cost. Regular maintenance should also be provided for as new facilities are developed.

Priority routes are also identified for improvement within incorporated areas of the county. Although the cities have discretion over these improvements, the routes listed in the Non-motorized Plan represent priorities in linking urban areas to the regional non-motorized transportation system. As the cities plan for non-motorized transportation in the urban areas, Skagit County may need to review and/or revise portions of the system described in this plan.



13: Implementation and Monitoring

♥ Exhibit List ♥

#### Preface

- 1 Contents
- 2 Land Use
- 3 Rural
- 4 Natural Resource Lands
- 5 Environment
- 6 Shoreline
- 7 Housing
- 8 Transportation
- 9 Utilities
- 10 Capital Facilities
- 11 Economic

  Development
- 12 Climate and Resiliency
- 13 Implementation

**Appendices** 

445

### **Design Standards & Guidelines**

All non-motorized transportation facilities should be designed, developed and maintained in accordance with recognized federal, state and local standards and guidelines, specifically the edition of the AASHTO Guideline to the Development of Bicycle Facilities, the Manual of Uniform Traffic Control Devices, and the Washington State Design Manual.

Skagit County should formally adopt these guidelines for development of transportation-funding eligible components of the County trail system, and should make every effort to develop the non-motorized transportation system to a standard that meets or exceeds the current AASHTO Guidelines.

#### Bicycles on County Roads.

The design, construction and maintenance of all County roads should provide for the needs of bicyclists, with specific added attention given to those roads established and defined on a network of designated key bicycling streets and corridors. See the policies regarding Rural Facilities Standards for Bikes, later in this section, for more specific discussion of bicycle facilities on rural roads.

### Design Flexibility

The County should provide for flexibility in the design and construction of pedestrian facilities to make them safer, more attractive and enjoyable for users, allowing for the use of different material construction techniques to reflect local taste and diversity on non-arterial roads.

It is understood that on many rural roads with low traffic volumes and speeds, the preferred facility may be a shared facility without specific shoulder or walkway improvements.

### **Regulatory Recommendations**

Reasonable zoning, shoreline and subdivision requirements, development standards, impact fees, and incentives should be adopted by Skagit County and other jurisdictions to help ensure that facilities for non-motorized transportation are included in all developments except where they are clearly inappropriate.

### Project Review

New residential and employment area development should incorporate designated pedestrian design elements, both on and off of the road system where appropriate. Incentives should be provided to the private sector to encourage development of facilities beyond those required as dedicated improvements.



13: Implementation and Monitoring

♥ Exhibit List ♥

#### Preface

- 1 Contents
- 2 Land Use
- 3 Rural
- 4 Natural Resource Lands
- 5 Environment
- 6 Shoreline
- 7 Housing
- 8 Transportation
- 9 Utilities
- 10 Capital Facilities
- 11 Economic

  Development
- 12 Climate and Resiliency
- 13 Implementation

Appendices

446

#### **Public Projects**

All County, federally-supported and WSDOT projects proposed in Skagit County should be reviewed for the inclusion of appropriate bicycle and pedestrian facilities and mitigation, per the adopted policies and procedures of the lead jurisdiction.

#### Subdivisions and Master Planned Communities

The review of large subdivisions and master planned communities should address the following issues:

- Internal pedestrian circulation in commercial and high-density residential areas;
- Access to transit, including continuous walkways to transit stops, ADA-accessible routes, and shelters;
- "Pass-through" walkways that minimize pedestrian and bicycle trip distance to the perimeter of the development;
- Relationship to and preservation of existing local or regional trail systems and other park facilities;
- Linkage to open space, especially dedicated OS-RA areas;
- Inclusion of grade separation facilities at points of contact with major and/or principal arterials; and
- Design compatibility with anticipated equestrian and bicycle traffic.

### Sidewalk & Facility Maintenance

The County should continue and if possible increase efforts to repair and maintain pedestrian facilities through a cooperative effort of the County, homeowners, developers and businesses.

### Safety, Education & Enforcement

Safety, education and law enforcement are key to the success of non-motorized transportation plans and programs and should be encouraged and supported at all levels of County government.

A non-motorized transportation facilities user map and information brochure, periodically updated, should be made available to the public.

### **Access and Mobility**

Skagit County should emphasize non-motorized safety, mobility and access as an integral element of transportation planning and facility development. This effort should focus on the needs of students, the elderly and the developmentally and physically disabled.



13: Implementation and Monitoring

♥ Exhibit List ♥

#### Preface

- 1 Contents
- 2 Land Use
- 3 Rural
- 4 Natural Resource Lands
- 5 Environment
- 6 Shoreline
- 7 Housing
- 8 Transportation
- 9 Utilities
- 10 Capital Facilities
- 11 Economic

  Development
- 12 Climate and Resiliency
- 13 Implementation

Appendices

447

### **Accessible and Intermodal Transportation**

Non-motorized travel modes should be accommodated to the greatest extent practical in the design and operation of all multimodal facilities (such as transit stops, ferry terminals, Skagit Regional Airport, and motor vehicle park and ride lots), except where clearly inappropriate.

Skagit County should work with local and regional transit providers (including Skagit Transit, AMTRAK and the Washington State Ferries) to provide a transit system that is fully accessible for pedestrians and the disabled, and which integrates as thoroughly as possible the access, safety and parking needs of bicyclists.

### **Funding & Implementation**

This plan includes implementing strategies, including specific recommendations for funding, administration, right-of-way acquisition and related needs. Projects that potentially qualify for both transportation and recreation funding sources should be prioritized for transportation funding purposes based upon the degree to which the project addresses safety, access and mobility for non-motorized users.

#### **Funding Priorities**

Appropriately funded non-motorized transportation projects are they key to meeting the goals of this plan. This can be accomplished through the expansion of funding for existing programs, effective utilization of available targeted grant programs, and institutionalization of non-motorized transportation facility design in County and local design standards.

### Bicycle Facilities

The County should make a strong funding commitment to building bicycle facilities and to incorporating them in all new road construction and reconstruction of roads on the bicycle network. This commitment includes the programming of funds set aside for the use of Skagit County under RCW 47.30.

#### Pedestrian Facilities

Whenever practical and appropriate, the County should identify and commit both targeted and general roadway funds to build needed pedestrian facilities such as sidewalks (in urban or town areas), paths, separated grade crossings, signalized crossings and other devices to improve the environment for the pedestrian. In addition, consideration of pedestrian safety programs aimed at youth, the disabled and seniors should be a priority of the County in the planning and review of roads and land development.



13: Implementation and Monitoring

♥ Exhibit List ♥

#### Preface

- 1 Contents
- 2 Land Use
- 3 Rural
- 4 Natural Resource Lands
- 5 Environment
- 6 Shoreline
- 7 Housing
- 8 Transportation
- 9 Utilities
- 10 Capital Facilities
- 11 Economic

  Development
- 12 Climate and Resiliency
- 13 Implementation

**Appendices** 

448

### **Neighborhoods and Activity Areas**

Design and locate transportation systems in such a manner as to contribute to the safety, efficiency and convenience of residential neighborhoods and activity centers. Bicycle, pedestrian, and (where appropriate) equestrian needs should be incorporated as a central component of this effort, through land uses and practices conducive to non-motorized transportation.

Non-motorized projects should also be planned and designed to serve areas near schools, recreation facilities, commercial/industrial areas, activity centers, tourist areas and established or planned multi-use trails.

#### **Area Plans**

As local and community plans are developed, attention should be paid to the identification of specific pedestrian projects and needs, including:

Design and implementation of pedestrian facilities in designated activity centers;

Potential transit development, and assessment of pedestrian facilities within 1/4 mile of any proposed or existing transit facility, including rail, ferry, park & rides, and along existing transit routes; and

Facilities linking neighborhoods to existing or proposed parks, schools, major recreation facilities, or commercial and employment centers.

### Energy

Comprehensive Plan policies calling for the development of an energy-efficient transportation system should be implemented in part through the promotion of bicycle and pedestrian-compatible transportation system design and land use practices.

## **Facility Standards and Seniors**

Facility and signal standards should be reviewed to accommodate the needs of an aging public, particularly in regard to signal phase length, sign size, reflectivity of signs, street lighting and the crossing distance required of these at-risk pedestrians.

## **Rural Facility Standards for Bikes**

The preferred facility for roads on the bicycle network in rural areas is a paved shoulder with edge stripe. While such facilities are desirable whenever they are developed, priority should be given first to projects that address existing safety deficiencies. Signing of paved shoulders as Class II (bike lane) facilities should only be done if the shoulder meets the minimum standard for width and pavement quality over a substantial portion of its length. It is understood that on many rural



13: Implementation and Monitoring

♦ Exhibit List ♦

#### Preface

- 1 Contents
- 2 Land Use
- 3 Rural
- 4 Natural Resource Lands
- 5 Environment
- 6 Shoreline
- 7 Housing
- 8 Transportation
- 9 Utilities
- 10 Capital Facilities
- 11 Economic

  Development
- 12 Climate and Resiliency
- 13 Implementation

Appendices

449

roads with low traffic volumes and speeds, the preferred facility may be a shared facility without specific shoulder or bike lane improvements

### **Project Types**

Projects on the designated network should be designed with one of the following:

- Travel lane of fourteen feet:
- Striped bike lanes;
- Paved and edge-striped shoulders; or
- Access to a separated trail facility.

It is understood that on many rural roads with low traffic volumes and speeds, the preferred facility may be a shared facility without specific shoulder or bike lane improvements

### Special Facility Consideration

Additional consideration shall be given to proposed bicycle system projects that can:

- Address topographic constraints to bicycle access;
- Develop new through access across man-made or geographic barriers; or
- Provide a usable and direct alternative to highways with high volumes and/or vehicle speeds

## Limited Access Highways

The County shall actively seek the provision of separate non-motorized facilities in any and all cases where existing access is removed via construction or re-designation as a limited-access highway.

### Shoulder Development

The County should develop the transportation system to a standard which incorporates the needs of bicyclists, and which integrates public involvement into the planning for shoulder development through existing maintenance programs.

#### Maintenance

The County should continue to emphasize maintenance in the accommodation of bicyclists on the County road system, with an emphasis on road sweeping and the ongoing development of smooth and continuous road shoulders.



13: Implementation and Monitoring

♥ Exhibit List ♥

#### Preface

- 1 Contents
- 2 Land Use
- 3 Rural
- 4 Natural Resource Lands
- 5 Environment
- 6 Shoreline
- 7 Housing
- 8 Transportation
- 9 Utilities
- 10 Capital Facilities
- 11 Economic

  Development
- 12 Climate and Resiliency
- 13 Implementation

**Appendices** 

450

### Railroad Grade Crossings

Skagit County and railroads owning right of way in Skagit County should actively seek to identify all at-grade crossings that do not cross roadways at 90 degree angles. While all crossings should be developed to minimize hazards to bicyclists, projects which eliminate the hazard of bicyclists being forced to turn into adjacent traffic lanes should be emphasized. The use of rubber matting and approach ramps and aprons should be encouraged at these locations. The cooperation and understanding of railroads is vital to the successful implementation of this policy, and the County and railroads must continue to work proactively to protect the safety of the non-motorized public.

## Relationship to Skagit County Comprehensive Parks and Recreation Plan

The County has an adopted Comprehensive Parks and Recreation Plan which identified a number of potential trail projects for development county-wide. The inclusion of projects from the Parks Plan in this document is recommended only if the identified project would be considered eligible for state and federal transportation funding.

While all but circuit paths are technically eligible for this funding, priority should be given to projects which:

- Serve destinations, areas and land uses cited in the Skagit County Comprehensive Plan for development,
- Serve as diversified a user population as possible,
- Provide usable access for local pedestrians,
- Provide an alternative to routes which are inaccessible or potentially hazardous to bicyclists,
- Provide relatively direct access to identified destinations, and
- Provide a specific contribution to the development of the county bicycle network.

### **Special Events**

Skagit County should establish clear and consistent policies and procedures for the review and approval of special events (competitive, recreational or mass participation) which incorporate non-motorized modes, and encourage their promotion when conducted in accordance with these adopted policies and procedures. Competitive events should be consistent with the adopted State of Washington Bicycle Racing Guidelines.



# Plan Plan

2025-2045

13: Implementation and Monitoring

♥ Exhibit List ♥

#### Preface

- 1 Contents
- 2 Land Use
- 3 Rural
- 4 Natural Resource Lands
- 5 Environment
- 6 Shoreline
- 7 Housing
- 8 Transportation
- 9 Utilities
- 10 Capital Facilities
- 11 Economic

  Development
- 12 Climate and Resiliency
- 13 Implementation

**Appendices** 

451

#### **Road Vacation Policies**

Road vacation applications should be reviewed for their compatibility and potential impact on non-motorized facility development.

### **Equestrian Policies**

The County should incorporate the needs of local equestrian travel in the design of facilities located in areas populated or frequently traveled by equestrians, identify barriers to safe equestrian access and circulation in these areas, and strive to integrate these facilities with the other non-motorized needs of these areas whenever practical and appropriate.

Equestrian communities can be loosely defined as areas containing one or more of the following elements:

- Proximity to a regional trail which is accessible to horses;
- Significant tracts of land in which horseback riding is publicly sanctioned;
- Private land upon which equestrian recreational access has traditionally been granted, or with access to dedicated public open space;
- Commercial stabling operations;
- Commercial riding schools and arenas;
- Presence of supporting businesses such as tack shops and feed stores; and
- Concentrations of private parcels upon which horses are kept.

## **Implementation Policies**

#### Direction

Unless specifically prohibited, the design and construction/reconstruction of roads and highways should assume the presence of pedestrians and bicyclists, and shall be designed to accommodate their presence and needs.

### Citizen Participation & Advisory Committees

Program initiatives should be incorporated within existing County programs. Efforts should be made by transportation agencies to incorporate the input and concerns of private individuals affected by non-motorized facility development with the goal of identifying issues in advance of project development, and to facilitate effective mitigation of project impacts such that the public good and private rights can be reconciled to the greatest extent possible.



13: Implementation and Monitoring

♥ Exhibit List ♥

#### Preface

- 1 Contents
- 2 Land Use
- 3 Rural
- 4 Natural Resource Lands
- 5 Environment
- 6 Shoreline
- 7 Housing
- 8 Transportation
- 9 Utilities
- 10 Capital Facilities
- 11 Economic

  Development
- 12 Climate and Resiliency
- 13 Implementation

**Appendices** 

452

### Public Process & Right-of-Way Acquisition

The County shall provide a public review process equal in scope and outreach to that used for general transportation facilities (such as roads) when development of such facilities might require acquisition of right of way from private interests, whether the acquisition is through eminent domain, negotiated sale, or the assemblage of easements.

#### Trails on Dikes

A significant element of the research supporting this plan is represented by the Skagit County Dike Trail Feasibility Study. The study was requested by the County to investigate issues raised by Dike Districts, parks agencies and the public during the development of the Draft Skagit County Non-motorized Transportation Plan in 1996. The development of the study incorporated significant input from the Dike Districts, local and state agencies as well as the general public.

At the time the Study and revised plan were being finalized, a concern was expressed on the part of several Dike Districts that the Feasibility Study not be incorporated into the Proposed Final Non-motorized Transportation Plan. Accordingly, a summary of the points presented was included but the Study was not formally included in the Plan.

In addition, the following two policies should govern the development of future trail projects proposed for locations on dikes:

Any future trail projects proposed on dikes shall require the Planning and Development Services Department to meet, consult, and obtain the approval of any involved dike district and affected property owner.

The County will complete necessary and adequate environmental review prior to issuing a Mitigated Determination of Non-Significance for each specific project proposal on dikes or levees.

### Regional Consistency

The County shall coordinate closely with other jurisdictions within and adjacent to the counties to ensure consistency in planning and developing non-motorized transportation projects and programs.

#### WSDOT Network

Skagit County should work closely with the district office of the Washington State Department of Transportation (WSDOT) to ensure that the projects and initiatives presented in this plan (especially those located on the state transportation network) are as comprehensively implemented as possible. For purposes of this plan, all WSDOT highways where bicyclists and pedestrians may operate are to be considered part of the Skagit County network of key streets.



13: Implementation and Monitoring

♥ Exhibit List ♥

#### Preface

- 1 Contents
- 2 Land Use
- 3 Rural
- 4 Natural Resource Lands
- 5 Environment
- 6 Shoreline
- 7 Housing
- 8 Transportation
- 9 Utilities
- 10 Capital Facilities
- 11 Economic

  Development
- 12 Climate and Resiliency
- 13 Implementation

Appendices

453

### Shared Use Trails and Pathways Developed with Transportation Funds

- Non-motorized transportation facilities separated from road rights of way should be considered for development with transportation resources if they:
- Provide needed access and increased safety across gaps in the non-motorized transportation system;
- Provide linkages to the Regional Trails System;
- Eliminate barriers to non-motorized transportation access;
- Are associated with projects in which access will be removed from a portion of the transportation system previously open to pedestrians and bicyclists; or
- Provide access to new transit or transportation facilities.

Reasonable zoning, shoreline and subdivision requirements, development standards, impact fees, and incentives help ensure that facilities for non-motorized transportation are included in all developments except where they are clearly inappropriate.



13: Implementation and Monitoring

♥ Exhibit List ♥

#### Preface

- 1 Contents
- 2 Land Use
- 3 Rural
- 4 Natural Resource Lands
- 5 Environment
- 6 Shoreline
- 7 Housing
- 8 Transportation
- 9 Utilities
- 10 Capital Facilities
- 11 Economic

  Development
- 12 Climate and Resiliency
- 13 Implementation

**Appendices** 

454

# 7.0 Transportation Demand Management (TDM) Strategies

Many of the traditional funding programs for transportation facilities have focused on capital intensive street, road and highway, or other improvements. More and more it is becoming clear that we need to accomplish more with fewer resources. We need to find ways to make our transportation systems more efficient at moving people and goods in a time of limited funding resources. Two approaches to help do this are transportation system management (TSM) strategies and transportation demand management (TDM) programs.

The Washington State Department of Community, Trade, and Economic Development (CTED) states "Transportation system management (TSM) strategies include an array of actions to: a) increase the motor vehicle capacity of existing streets and roads; b) facilitate the use of high occupancy vehicles, thus increasing the people carrying capacity of the street and highway system."

TSM involves the use of low capital expenditures to increase the capacity of the transportation system. Some of the various TSM alternatives include signalization channelization, signal timing, turn restrictions, bus turn outs, and one way streets. Often the development of park-and-ride lots are considered TSM measures as well.

Transportation demand management (TDM) is similar to TSM in that such strategies increase the efficiency of transportation facility use. The difference is that the focus of TDM is on reducing the demand for transportation facilities rather than increasing the capacity. The CTED states "Travel demand is 'reduced by measures which either eliminate trip making (all day or during the peak) or accommodate person trips in fewer vehicles. Common TDM measures include ridesharing, parking management, flextime, road pricing, HOV facilities, and special events measures." Since several of the potential measures in Skagit County could be considered either TSM or TDM, they are discussed together below. It should be noted that Skagit County is not currently a "non-attainment area" for air quality. Thus, compliance with 1990 Clean Air Amendments is not required.

# 7.1 Skagit County Ferry

There are several TSM strategies that could be used to increase the vehicle carrying capacity of the Guemes Island Ferry system, including, but not limited to:



13: Implementation and Monitoring

♥ Exhibit List ♥

#### Preface

- 1 Contents
- 2 Land Use
- 3 Rural
- 4 Natural Resource Lands
- 5 Environment
- 6 Shoreline
- 7 Housing
- 8 Transportation
- 9 Utilities
- 10 Capital Facilities
- 11 Economic

  Development
- 12 Climate and Resiliency
- 13 Implementation

**Appendices** 

455

- Providing additional parking facilities near ferry terminals,
- Increasing the number of scheduled ferry crossings, and
- Replacing the vessel with a larger ferry.

# **Providing Adequate Parking Facilities**

As noted above, the Skagit County Comprehensive Plan clearly states that it is desirable to reduce vehicle demand on the M/V Guemes. There is no guaranteed method of getting people out of their cars, however. One method of effectively reducing the demand for vehicle capacity is to encourage ferry users to ride as walk-on passengers rather than vehicle drivers. In order to accomplish this, there must be convenient and adequate parking facilities in place near the ferry terminals in Anacortes and on Guemes Island. Skagit County Comprehensive Plan Transportation Element Policy 8A-5.1 states the County should "work with the city of Anacortes, property owners, and residents on Guemes Island to develop adequate parking areas."

On Guemes Island, a lot adjacent to the terminal can accommodate approximately 100 vehicles. In Anacortes, there is parking capacity to accommodate 148 vehicles. However, Lot 3, which is farthest from the Anacortes terminal, is typically underutilized. Ferry passengers typically park in the neighborhood surrounding the terminal in order to park closer. This is a source of tension with Anacortes residents. A committee was formed to find solutions to this problem. A volunteer driven community shuttle bus, provided by the County, was the primary solution, along with increased education and signage. If ferry capacity is to be increased, parking may need to be increased. Additionally, further solutions may be required to ensure neighborhood parking is not impacted.

Increasing Scheduled Ferry Crossings. The number of scheduled ferry round-trip crossings has increased from 125 per week in 2000 to 159 per week during the non-peak season, and 165 per week during the peak season. The current ferry schedule translates to an annual vehicle carrying capacity of roughly 368,808 standard-sized vehicles for the M/V Guemes. If all of the unscheduled ferry crossings were calculated, the existing vehicle carrying capacity of the M/V Guemes would be slightly greater.

Increasing the number of scheduled ferry round-trip runs can increase the total vehicle carrying capacity of the M/V Guemes. In fact, if the M/V Guemes consistently made two scheduled round-trip runs per hour during the existing hours of operation, 54 additional round-trip scheduled runs could be made per week. This equates to 2,808 additional round-trip runs per year. This would add approximately 2,376 vehicles spaces per week, or 123,552 vehicles spaces annually. Thus, the



13: Implementation and Monitoring

♥ Exhibit List ♥

#### Preface

- 1 Contents
- 2 Land Use
- 3 Rural
- 4 Natural Resource Lands
- 5 Environment
- 6 Shoreline
- 7 Housing
- 8 Transportation
- 9 Utilities
- 10 Capital Facilities
- 11 Economic

  Development
- 12 Climate and Resiliency
- 13 Implementation

**Appendices** 

456

total annual carrying capacity for the M/V Guemes would be 492,360 vehicles, meaning a 25% increase in overall capacity. Doing so, however, would significantly increase operating costs for staff, fuel, etc. The increase in operating costs would require a fare increase in order to cover the cost of the additional runs.

An additional option is to extend the weekday operating hours, however, this does not help to serve the ridership that currently travel during the existing operating hours. Any expansion in ferry capacity must coincide with significant improvements to shoreside ferry traffic management. (Elliott Bay, 2013)

# Replacing the Vessel with a Larger Ferry

In 2013, Skagit County adopted a Ferry Replacement Plan. According to the plan, while the overall condition of the vessel is fair, it is recommended that the M/V GUEMES not be operated for more than another ten years without a major overhaul. Immediate vessel replacement was recommended; if selected as an option, it is estimated that a new vessel would enter service in approximately three years, due to the time required initially for vessel planning, including design development, and acquisition, including construction and commissioning. The report notes that immediate or near term replacement of the M/V GUEMES with a new vessel "will minimize the overall cost of ownership and provide environmental improvements in vessel operation." (Elliot Bay Design Group 2013)

# **Transportation Demand Management (TDM)**

There are several TDM strategies that could be used to decrease the vehicle demand on the Guemes Island Ferry system, including, but not limited to:

Encouraging car-pooling and walk-on passengers;

Encouraging increased public transit service and bus shelters at the Anacortes terminal;

Pricing policy (ticket price incentives and disincentives); and

Exploring the potential for a Guemes Island public transit service.

These TDM strategies should be used in combination with one another to be most effective.

## **Encouraging Car-Pooling and Walk-On Passengers**

The Skagit County Comprehensive Plan Transportation Element Policy 9A-8.2 states "To meet future increases in demand, the County shall increase service capacity of the Guemes Island Ferry by: (a) encouraging car-pooling and walk-on passengers; (b) increasing the frequency of ferry runs



13: Implementation and Monitoring

♥ Exhibit List ♥

#### Preface

- 1 Contents
- 2 Land Use
- 3 Rural
- 4 Natural Resource Lands
- 5 Environment
- 6 Shoreline
- 7 Housing
- 8 Transportation
- 9 Utilities
- 10 Capital Facilities
- 11 Economic

  Development
- 12 Climate and Resiliency
- 13 Implementation

Appendices

457

based on demand; and (c) considering additional ferry capacity if the aforementioned procedures fail to accommodate demand." The intent of this policy gives clear priority to TDM strategies for transforming vehicle trips into passenger trips. Car-pooling reduces the number of single-occupant vehicles demanding ferry service. Due to the relatively small size of Guemes Island, this strategy is very well-suited to reducing vehicle trips on the ferry.

### Increased Public Transit Service and Bus Shelters at the Anacortes Ferry Terminal

Skagit Transit currently provides "on request" public transportation service to the Anacortes ferry terminal at the corner of 6<sup>th</sup> Street and "I" Avenue. A green Skagit Transit bus stop sign is posted; however, there is no bench or shelter for waiting passengers. In addition, the schedule may not correlate exactly to the arrival/departure times of the Skagit County ferry.

As of 2011, passengers can take advantage of Skagit Transit Route 49 plus service via a bus stop located within the ferry terminal area. The service operates on a dial-a-ride basis Monday through Saturday and people are asked to call 24 hours in advance to schedule a pick-up. Unfortunately, this service is grossly underutilized.

It has been suggested that the construction of covered bus shelter facilities may make public transit a more attractive alternative to passengers. Skagit County may be able to work in partnership with Skagit Transit to secure these improvements.

### **Pricing Policy**

Pricing policy is a TDM strategy that Skagit County can and has used to provide an incentive for ferry users to ride the ferry as walk-on passengers rather vehicle drivers. The Skagit County Comprehensive Plan Transportation Element Policy 9A-8.3 states "In making all decisions related to the Guemes Island Ferry, the County shall balance the needs of the Island residents, the non-resident property owners, and the County citizenry as a whole." In addition, policy 9A-8.5 specifically states "The County shall continue to provide safe and adequate ferry service between Anacortes and Guemes Island, and a fare structure designed to recover as much operating cost as practical from the users." The intent of these policies is to provide adequate ferry service to Guemes Island in a financially sustainable manner, if possible.

In order to effectively reduce vehicle congestion on the M/V Guemes, it may be necessary to incorporate pricing strategies to be used during peak traffic hours. Pricing incentives can be used to encourage a more balanced ferry demand throughout the day, especially on weekends. (Elliott Bay, 2013)



13: Implementation and Monitoring

♥ Exhibit List ♥

#### Preface

- 1 Contents
- 2 Land Use
- 3 Rural
- 4 Natural Resource Lands
- 5 Environment
- 6 Shoreline
- 7 Housing
- 8 Transportation
- 9 Utilities
- 10 Capital Facilities
- 11 Economic

  Development
- 12 Climate and Resiliency
- 13 Implementation

**Appendices** 

458

#### Potential Guemes Island Public Transit Service

If a public transit service could be established on Guemes Island and synchronized with the ferry schedule, it would provide a viable alternative to the private automobile on Guemes Island, reduce vehicle demand on the M/V Guemes, and reduce vehicle traffic on Guemes Island roads. Ferry users could park their vehicles at the Anacortes lot, ride the ferry as walk-on passengers, and travel via public transit on Guemes Island. This would benefit Guemes Island residents and non-residents alike. Initial funding for this type of public transit may be available through a state rural mobility grant and could be sought in partnership with Skagit Transit.

# 7.2 Ridesharing Programs

There are three types of existing programs in Skagit County that promote ridesharing. One is vanpooling, another is express busses, and the third is the creation of park and ride lots.

# Vanpooling

A significant number of Skagit County residents work outside of the County at major employers like Boeing, which is located in Everett and Snohomish County. Many of these Boeing workers live in the Mount Vernon/Burlington/Sedro-Woolley area. With the concentration of workers both living in one area and working another area a significant distance away, a demand existed for sharing rides to and from work. To help fill this need, Community Transit of Snohomish County has established a program where it leases vans for the purpose of vanpooling. Since Community Transit serves vanpools that have either a home or a work location in Snohomish County, employees of major employers like Boeing living in Skagit County qualify for the program.

As of 2015 there were 31 vanpools using Community Transit lease vans traveling between Skagit County (home location) and Snohomish County (work location). Additional vanpools travel to other major employment centers located mostly in Snohomish and King Counties. The total number of vanpools in 2015 is 43

# **Park and Ride Lots**

The Washington State Department of Transportation has, for a number of years, been involved in the development of park and ride lots up and down the 1-5 corridor. The purpose of these lots is for members of both vanpools and carpools to congregate leave their cars, and share rides primarily for work trips. See Exhibit 32 for a list of park and ride lots in the County.



13: Implementation and Monitoring

♥ Exhibit List ♥

#### Preface

- 1 Contents
- 2 Land Use
- 3 Rural
- 4 Natural Resource Lands
- 5 Environment
- 6 Shoreline
- 7 Housing
- 8 Transportation
- 9 Utilities
- 10 Capital Facilities
- 11 Economic

  Development
- 12 Climate and Resiliency
- 13 Implementation

**Appendices** 

459

Exhibit 32. Skagit County Park and Ride Lots

Description	Jurisdiction	Capacity	Amenities
March Point Park and Ride 8147 S. March Point Rd.	Anacortes	133	Lighted
George Hopper Park and Ride 1787 S. Burlington Blvd.	Burlington	77	Lighted
Chuckanut Drive Park and Ride 999 N. Burlington Blvd.	Burlington	369	Lighted, security cameras
Mount Vernon Park and Ride Across Kincaid from Skagit Station	Mount Vernon	44	
South Mount Vernon Park and Ride Old Highway 99 South and Hickox Road	Mount Vernon	382	Lighted, security cameras
SR9 and State Street Park and Ride	Sedro-Woolley	20	Lighted
SR9 and South Skagit Highway Park and Ride	Sedro-Woolley	52	Lighted

Source: Skagit Transit, 2015

# **Tulip Festival Programs**

The Skagit Valley Tulip Festival has grown in popularity over the years to where it is now one of the major festivals in the year in Western Washington. With this growth has been a growth in traffic congestion in the Skagit Flats during the festival and the tulip bloom. The worst traffic congestion experienced in Skagit County each year takes place during this time period.

For the past several years, Skagit County Public Works Department, in conjunction with the Tulip Festival Board, Sheriff's Department, Cities, the Emergency Management Department, growers, and others has developed a traffic control plan for the Tulip Festival. This plan has contained several TSM provisions including the establishment of field parking lots by the growers, parking restrictions on selected roads, turning restrictions, and off-duty sheriff personnel to direct traffic at key intersections. These efforts have been very effective in managing the enormous amount of traffic generated by the festival.

Related to the County's efforts at managing the Tulip Festival traffic has been other efforts to manage and encourage the use of bus transit. Tulip Festival staff coordinates with the tour companies who bring busloads of tourists in order to ensure that the busses stop and park at appropriate locations.



13: Implementation and Monitoring

♥ Exhibit List ♥

#### Preface

- 1 Contents
- 2 Land Use
- 3 Rural
- 4 Natural Resource Lands
- 5 Environment
- 6 Shoreline
- 7 Housing
- 8 Transportation
- 9 Utilities
- 10 Capital Facilities
- 11 Economic

  Development
- 12 Climate and Resiliency
- 13 Implementation

Appendices

460

# 7.3 Other Programs

The County is involved in two other programs that could be considered TSM or TDM. The County employees working at the Courthouse complex in downtown Mount Vernon have always had to pay to have a parking space. With the advent of Skagit Transit bus service to the Mount Vernon, the County increased its parking fees for its employees, creating an additional incentive to use the bus.



13: Implementation and Monitoring

♥ Exhibit List ♥

#### Preface

- 1 Contents
- 2 Land Use
- 3 Rural
- 4 Natural Resource Lands
- 5 Environment
- 6 Shoreline
- 7 Housing
- 8 Transportation
- 9 Utilities
- 10 Capital Facilities
- 11 Economic

  Development
- 12 Climate and Resiliency
- 13 Implementation

**Appendices** 

461

# 8.0 Financing Plan

# 8.1 County Financing Plan

The Growth Management Act (GMA) requires the Transportation Element of the Comprehensive Plan to include a multi-year financing plan based on the identified improvement needs in the transportation technical appendix. The financing plan is the basis for developing the required six-year Transportation Improvement Program (TIP). If probable funding is less than the identified needs, then the transportation financing program will have to balance several goals, including financial solvency, maintenance and operations of the existing system, and supporting an appropriate transportation level of service.

To understand this balance, Skagit County has evaluated its future revenues against its existing TIP and 20-year transportation programs and project list. These projects, identified to address existing and future transportation system needs in Skagit County, are then compared to those future revenues. This comparison demonstrates the County's ability to implement its Transportation Element.

As with most local agencies, existing transportation revenues will not allow Skagit County to fund all of its planned maintenance, operations, or capital improvements. The Transportation Element identifies ways to balance the transportation budget, including through prioritization of capital improvement projects and new policies that could generate additional revenue. Any funding strategy must balance the County's transportation goals against its system of sustainable revenue sources. This is even more pressing given the limited policy mechanisms counties have at their disposal for raising revenue.

# Methodology

### **Historical Revenues and Expenditures**

The data used to summarize historical revenues and expenditures is from the Washington State Department of Transportation's (WSDOT's) County Road and City Street Revenues and Expenditures Fiscal Year 2005 to 2014 datasets. WSDOT collects this data from counties and cities as part of its annual reporting to the Federal Highway Administration. The data is collected from counties and cities using a standard report that uses the Budgeting, Accounting, and Reporting System (BARS) codes to standardize the data collected among all reporting jurisdictions. This standardization, along with the availability of significant longitudinal data, makes this data set



13: Implementation and Monitoring

♥ Exhibit List ♥

#### Preface

- 1 Contents
- 2 Land Use
- 3 Rural
- 4 Natural Resource Lands
- 5 Environment
- 6 Shoreline
- 7 Housing
- 8 Transportation
- 9 Utilities
- 10 Capital Facilities
- 11 Economic

  Development
- 12 Climate and Resiliency
- 13 Implementation

Appendices

462

appropriate for capital revenue analysis. Because this data provides historical actuals, it is presented in year of estimate dollars (YOE\$).

## Projected Revenues and Expenditures, including Estimated Future Funding Sources

This analysis projects most future revenues and expenditures using compound annual growth rates on per capita funding and spending derived from 10-year historical averages. These growth rates are then multiplied by the 2014 per capita spending to project future revenues.

A few revenues and expenditures were projected differently from this typical approach. For example, Ferry Tolls were generated using the actual tolls collected from 2010 to 2014 and were compared against the County's own revenue projections.

All the fiscal projections in the Financing Plan are provided both in year of estimates (YOE\$) and in 2015 dollars (2015\$). Present value in 2015\$ is accomplished by dividing year of estimates (historical actuals and future projections that reflect the expected value of a dollar for those years) by a 2015 inflation assumption (3% inflation per year).

### Revenues

To build a foundation for the development of funding strategies, this section examines historical County revenues for a 10-year period, 2005-2014. Historical revenues for this 10-year period are shown in Exhibit 33, below.

Exhibit 33: Skagit County Transportation Historical Revenues, 2005 to 2014 (YOE\$)

		Property Taxes		General Fund Appropriations		Other Local Receipts		State Fuel Tax Distributions		Other State Funds		Federal Revenues		Total Revenues	
2005		\$	10,457,836	\$	-	\$	2,387,229	\$	3,466,955	\$	2,078,182	\$	3,019,856	\$	21,410,058
2006		\$	10,880,846	\$	-	\$	3,130,716	\$	3,836,220	\$	1,876,855	\$	793,824	\$	20,518,461
2007		\$	10,047,042	\$	1,167,626	\$	4,073,656	\$	3,751,045	\$	1,530,760	\$	2,915,910	\$	23,486,039
2008		\$	11,928,093	\$	-	\$	2,294,583	\$	3,762,717	\$	2,012,579	\$	750,983	\$	20,748,955
2009		\$	10,392,635	\$	-	\$	979,190	\$	3,491,711	\$	1,129,586	\$	2,580,058	\$	18,573,180
2010		\$	10,222,035	\$	-	\$	543,741	\$	3,477,117	\$	1,363,591	\$	1,810,357	\$	17,416,841
2011		\$	10,535,383	\$	-	\$	1,007,924	\$	3,190,882	\$	2,230,296	\$	3,538,740	\$	20,503,224
2012		\$	10,797,049	\$	-	\$	1,490,759	\$	3,749,813	\$	7,367,845	\$	6,808,754	\$	30,214,219
2013		\$	11,150,557	\$	2,516	\$	1,963,613	\$	3,832,597	\$	1,340,077	\$	2,130,029	\$	20,419,390
2014		\$	11,272,361	\$	500,000	\$	2,354,848	\$	3,197,496	\$	1,409,684	\$	4,374,833	\$	23,109,222
	Total	\$ :	107,683,837	\$	1,670,142	\$	20,226,259	\$	35,756,553	\$	22,339,454	\$	28,723,344	\$	216,399,590

Source: WSDOT, 2015; BERK Consulting, 2015.



13: Implementation and Monitoring

♦ Exhibit List ♦

#### Preface

- 1 Contents
- 2 Land Use
- 3 Rural
- 4 Natural Resource Lands
- 5 Environment
- 6 Shoreline
- 7 Housing
- 8 Transportation
- 9 Utilities
- 10 Capital Facilities
- 11 Economic

  Development
- 12 Climate and Resiliency
- 13 Implementation

**Appendices** 

463

As the exhibit shows, the County has five annual transportation funding sources, which include:

- Property Taxes
- Other Local Receipts
- State Fuel Tax Distributions
- Other State Funds
- Federal Revenues

On occasion the County sometimes supplements its transportation budget with General Fund Appropriations.

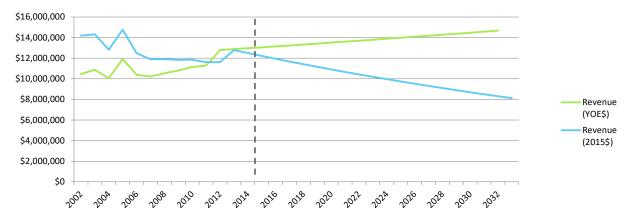
Additionally, the County generates revenues through ferry tolls. Rather than use the WSDOT dataset for this, this analysis uses Skagit County 2015 Draft Fare Revenue Target Report which includes actual revenues for the five year period 2010 to 2014.

Each funding source is discussed in greater detail below.

# **Property Taxes**

Skagit County generates transportation revenue through its county road tax. This tax is currently (February 2016) \$1.96365 per \$1,000 valuation. These revenues may fund projects throughout the county transportation network. Exhibit 34 shows historical and future projected revenues from property taxes for Skagit County in both 2015 dollars and year of estimate (YOE) dollars.

Exhibit 34: Historical and Future Property Tax Revenue, 2005 to 2036



Source: WSDOT, 2015; BERK Consulting, 2015.



13: Implementation and Monitoring

♥ Exhibit List ♥

#### Preface

- 1 Contents
- 2 Land Use
- 3 Rural
- 4 Natural Resource Lands
- 5 Environment
- 6 Shoreline
- 7 Housing
- 8 Transportation
- 9 Utilities
- 10 Capital Facilities
- 11 Economic

  Development
- 12 Climate and Resiliency
- 13 Implementation

**Appendices** 

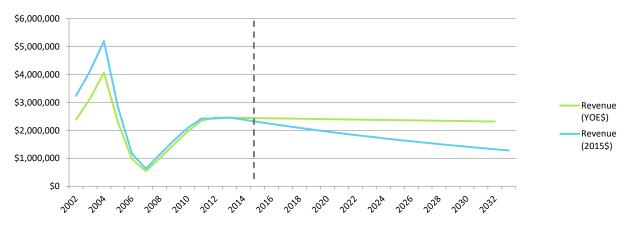
464

As shown in Exhibit 34, while revenues presented in nominal dollars (not adjusted for inflation) are projected to grow slightly over the next 20 years, the actual value of this revenue source is quickly eroding despite projected population increases due to the declining value of the dollar due to inflation. This projected decline is due to the strict 1% limit on growth of property tax revenues put in place by Initiative 747.

## **Other Local Receipts**

Other local receipts typically include some combination of Real Estate Excise Tax (REET) funds, Leasehold Excise Taxes, Road Permits, and other miscellaneous capital and transportation funds. This has been a relatively steady source of funding, though overall contributing a relatively small share of total revenues for transportation investments. Exhibit 35 shows historical and future projected revenues from other local sources for Skagit County.

Exhibit 35: Historical and Future Revenues from Other Local Sources, 2005 to 2036



Source: WSDOT, 2015; BERK Consulting, 2015.

Nominal local receipts are expected to stay fairly flat, which represents a decrease in the value of the revenue source. More generally, local receipts have historically been highly responsive to the economy, as demonstrated by the sharp decline in 2008, and steady recovery since. It is possible that this projection is conservative in the short term.

#### State Fuel Tax Distributions

Per capita fuel tax dollars have been declining over time. This trend has become more pronounced in recent history due in part to a significant shift toward more fuel efficient vehicles. It is worth noting that there is significant statewide concern regarding the long-term viability of



 13: Implementation and Monitoring

♥ Exhibit List ♥

#### Preface

- 1 Contents
- 2 Land Use
- 3 Rural
- 4 Natural Resource Lands
- 5 Environment
- 6 Shoreline
- 7 Housing
- 8 Transportation
- 9 Utilities
- 10 Capital Facilities
- 11 Economic

  Development
- 12 Climate and Resiliency
- 13 Implementation

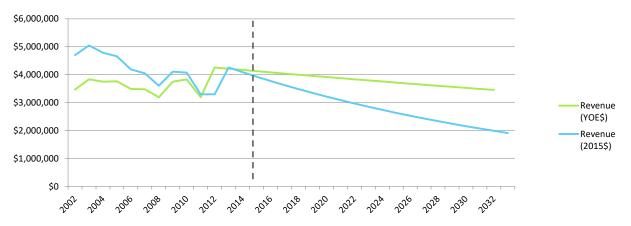
Appendices

465

this source of funds as the fleet mix continues to shift toward ever more fuel efficient vehicles and automakers focus on meeting the new Corporate Average Fuel Economy (CAFE) standards.

The state legislature has conducted a number of recent studies to explore options to replace the gas tax, but no new funding packages have been approved at the time of this writing. In looking forward, there will continue to be uncertainty around revenues from this tax source. Exhibit 36 shows historical and future projected revenues from state fuel tax distributions for Skagit County.

Exhibit 36: Historical and Future Revenues from State Fuel Tax Distributions, 2005 to 2036



Source: WSDOT, 2015; BERK Consulting, 2015.

As shown in Exhibit 36, while revenues presented in nominal dollars are projected to decline slightly over the next 20 years, the actual value of this revenue source is quickly eroding despite projected population increases due to the declining value of the dollar from inflation. Another factor is the projected long term decrease in fuel purchases as the public purchases more fuel efficient vehicles and more and more residents move to other transportation modes.

#### **Other State Funds**

This category is primarily state grants and grants from the Urban Arterial Board, Transportation Improvement Board, Department of Community, Trade, and Economic Development, and the Washington State Department of Transportation. Beyond State grants, state shared revenues, entitlements, impact payments, and in-lieu taxes might be included in this revenue category. Exhibit 37 shows historical and future projected revenues from other state funds for Skagit County.



13: Implementation and Monitoring

♦ Exhibit List ♦

#### Preface

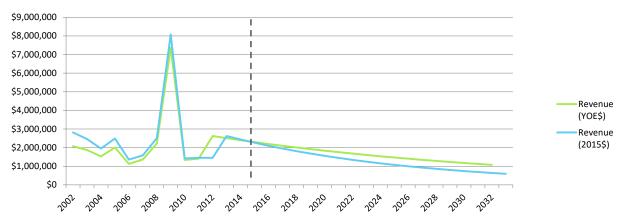
- 1 Contents
- 2 Land Use
- 3 Rural
- 4 Natural Resource Lands
- 5 Environment
- 6 Shoreline
- 7 Housing
- 8 Transportation
- 9 Utilities
- 10 Capital Facilities
- 11 Economic

  Development
- 12 Climate and Resiliency
- 13 Implementation

Appendices



Exhibit 37: Historical and Future Revenues from Other State Funds, 2005 to 2036



Source: WSDOT, 2015; BERK Consulting, 2015.

Other state funds are another highly volatile revenue source. As such, we have presented a very conservative projection. It is possible that the County could receive more state funds between 2016 and 2036 than is anticipated by this projection.

#### **Federal Revenues**

Federal transportation grants are funded through the federal portion of the Fuel Excise Tax. The federal gas tax rate has fluctuated between \$0.184 and \$0.183 per gallon since 1994. The majority of these funds are deposited into the Highway Trust Fund and disbursed to the states through the federal Highway and Mass Transit Accounts. The Federal share of funding has been a meaningful portion of overall funding, which demonstrates the County's overall success in winning grant applications for specific projects.

Exhibit 38 shows historical and future projected revenues from federal sources for Skagit County.



13: Implementation and Monitoring

♥ Exhibit List ♥

#### Preface

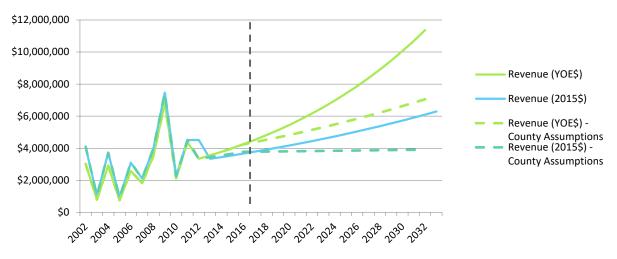
- 1 Contents
- 2 Land Use
- 3 Rural
- 4 Natural Resource Lands
- 5 Environment
- 6 Shoreline
- 7 Housing
- 8 Transportation
- 9 Utilities
- 10 Capital Facilities
- 11 Economic

  Development
- 12 Climate and Resiliency
- 13 Implementation

Appendices



Exhibit 38: Historical and Future Revenues from Federal Sources, 2005 to 2036



Source: WSDOT, 2015; BERK Consulting, 2015.

As shown in Exhibit 38, while revenues presented in nominal dollars are projected to grow over the next 20 years, the actual value of the revenues generated is not expected to grow significantly. In addition to our base projection, which assumes a per-capita revenue growth rate equal to inflation (assumed to be 3% for the purposes of this analysis), we have also provided a secondary projection based on the SCOG's assumptions: 2.9% per-capita revenue growth from 2016 to 2020 and no growth (0% per capita growth rate) from 2020 to 2036.

### **Ferry Tolls**

Skagit County operates a ferry between Anacortes and Guemes Island. This ferry is subsidized by the County government with a cost-recovery target from fare-box of 65%. These fares are one of the County's dedicated transportation revenue sources. The County Board of Commissioners sets fares for the ferry annually. Exhibit 39 shows historical and future projected revenues from ferry tolls for Skagit County.



13: Implementation and Monitoring

♥ Exhibit List ♥

#### Preface

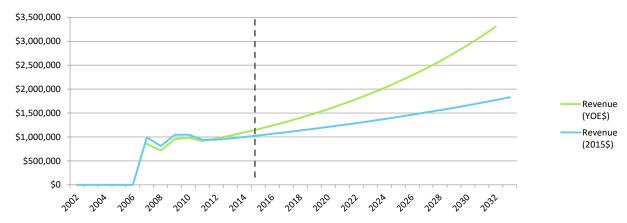
- 1 Contents
- 2 Land Use
- 3 Rural
- 4 Natural Resource Lands
- 5 Environment
- 6 Shoreline
- 7 Housing
- 8 Transportation
- 9 Utilities
- 10 Capital Facilities
- 11 Economic

  Development
- 12 Climate and Resiliency
- 13 Implementation

**Appendices** 

468

Exhibit 39: Historical and Future Revenues from Ferry Tolls, 2005 to 2036



Source: Skagit County 2015 Draft Fare Revenue Target Report, 2015; BERK Consulting, 2015.

As shown in Exhibit 39, while revenues presented in nominal dollars are projected to grow over the next 20 years, the actual value of the revenues generated is not expected to grow as highly. The revenue projections assume 3% annual growth in revenues from Ferry tolls.

# **Supplemental Revenues**

### General Fund Appropriations

Because general fund revenues have few restrictions on how they are spent and the County has a dedicated Road Levy for transportation, it is relatively unusual for these funds to be used for transportation purposes. Historically the County's General Fund contributions to transportation have been sporadic and relatively small. Over the ten year historical period, the County supplemented transportation funding with general funds three times:

- 1. \$1,167,626 in 2007
- 2. \$2,516 in 2013
- 3. \$500,000 in 2014

#### **Bonds**

The County has the ability to supplement its transportation budget using financing in the form of limited tax general obligation (LTGO) bonds or unlimited tax general obligation (UTGO) bonds. These two financing sources are described below:

LTGO bonds, also referred to in Washington State as "councilmanic" bonds, do not require voter approval and are payable from the issuer's general fund and other legally available revenue sources. LTGO bonds can be used for any purpose, but funding for debt service must be made



13: Implementation and Monitoring

♥ Exhibit List ♥

#### Preface

- 1 Contents
- 2 Land Use
- 3 Rural
- 4 Natural Resource Lands
- 5 Environment
- 6 Shoreline
- 7 Housing
- 8 Transportation
- 9 Utilities
- 10 Capital Facilities
- 11 Economic

  Development
- 12 Climate and Resiliency
- 13 Implementation

**Appendices** 

469

available from existing revenue sources. The Washington State Constitution limits non-voted municipal indebtedness to an amount not to exceed 1.5% of the actual assessed valuation within the County.

UTGO bonds are both a financing and funding source as their issuance includes the levy of an additional tax to repay them. These bonds require 60% voter approval and may only be used for capital purposes. When residents of a county vote for a bond issue, they are being asked to approve: (a) the issuance of a fixed amount of general obligation bonds and (b) the levy of an additional tax to repay the bonds, unlimited as to rate or amount. Once voter approval is obtained, a municipal corporation is still restricted by constitutional and statutory debt limits with these bonds. The statutory debt limits on this type of debt is 2.5% of the assessed value of property inclusive of any LTGO (non-voted) debt.

The County didn't rely on any bonds to support transportation funding during the historical period 2005 to 2014. At this time, the County doesn't have plans to issue bonds to support any transportation improvements; however bonds can still be considered a supplemental funding source.

### **Expenditures**

County Road Fund expenditures include administration, construction (including capital projects), operations, facilities, other maintenance, and ferry related expenditures. Historical expenditures for major transportation programs is displayed in Exhibit 40, below.

Exhibit 40: Skagit County Transportation Historical Expenditures, 2005 to 2014 (YOE\$)

		Construction	Preservation	ľ	/laintenance	Iministration Operations	Maintenance & Construction of Facilities	Other	E	Total kpenditures
2005		\$ 2,868,990	\$ -	\$	8,207,696	\$ 5,771,519	\$ 842,933	\$ 1,061,132	\$	18,752,270
2006		\$ 7,492,995	\$ -	\$	8,532,744	\$ 5,656,631	\$ 52,761	\$ 800,316	\$	22,535,447
2007		\$ 3,291,923	\$ -	\$	9,329,174	\$ 5,369,976	\$ 55,742	\$ 660,871	\$	18,707,686
2008		\$ 971,909	\$ -	\$	10,347,652	\$ 5,723,406	\$ 1,527,127	\$ 330,454	\$	18,900,548
2009		\$ 4,055,597	\$ -	\$	10,168,828	\$ 7,550,951	\$ 524,599	\$ 670,324	\$	22,970,299
2010		\$ 3,502,818	\$ -	\$	9,769,725	\$ 5,772,255	\$ 555,737	\$ 576,008	\$	20,176,543
2011		\$ 5,051,940	\$ -	\$	10,082,699	\$ 5,282,478	\$ 503,889	\$ 388,675	\$	21,309,681
2012		\$ 14,633,891	\$ -	\$	11,061,497	\$ 5,594,383	\$ 85,679	\$ 1,348,495	\$	32,723,944
2013		\$ 6,313,338	\$ -	\$	11,594,322	\$ 5,659,009	\$ 79,787	\$ 2,122,652	\$	25,769,108
2014		\$ 1,098,812	\$ 4,365,122	\$	12,145,523	\$ 4,912,747	\$ 25,054	\$ 826,909	\$	23,374,165
	Total	\$ 49,282,213	\$ 4,365,122	\$	101,239,859	\$ 57,293,354	\$ 4,253,308	\$ 8,785,836	\$	225,219,691

Source: WSDOT, 2015; BERK Consulting, 2015. The County's reporting to WSDOT changed in 2014 whereby construction expenditures were broken out into construction and preservation.



13: Implementation and Monitoring

♥ Exhibit List ♥

#### Preface

- 1 Contents
- 2 Land Use
- 3 Rural
- 4 Natural Resource Lands
- 5 Environment
- 6 Shoreline
- 7 Housing
- 8 Transportation
- 9 Utilities
- 10 Capital Facilities
- 11 Economic

  Development
- 12 Climate and Resiliency
- 13 Implementation

Appendices

470

Historical expenditures provide a benchmark that can used to approximate expected transportation funding needs, however they are not always an accurate indicator of a county's future capital funding needs. The County's capital project list can be used to approximate funding need more accurately, as is done in the following portion of this appendix.

### Administration, Maintenance, and Operations Costs

The County has estimated 20-year costs for maintenance, preservation, and operations of the County transportation system at approximately \$239 million dollars for 2016-2036. The estimated costs take into account the current pavement condition of the road surface. Other factors used in generating the estimate include Average Daily Traffic (ADT), truck routes, and pavement surface ratings. The current network condition report has the overall average of the network at a pavement surface rating of 88 out of possible 100.

Ferry Operations and Maintenance costs are not included in the projected \$239 million in maintenance, preservation, and operations costs projected by the County for 2016-2036. Rather, we projected these potential costs separately based on historical revenue information for 2011 to 2015 presented in the Skagit County Public Works Department Ferry Operations Division 2016 Ferry Fare Revenue Target Report.

### **Transportation Program and Capital Project List**

### Transportation System Vision and Capital Program

The County's 20-year transportation program and capital project list implement the County's transportation system vision, goals, and policies in the Transportation Element. The County's transportation system priorities, as outlined in the Transportation Element's goals and policies, are to:

- Plan and maintain a safe and efficient system for the movement of people and goods in partnership, where appropriate, with the Skagit Council of Governments. (Goal A)
- Maintain and improve the County roadway system consistent with the growth management strategies of the Land Use Element, and respect the unique environmental and economic character of the area. (Goal A1)
- Provide a safe and efficient network of trails and bikeways, including both on- and offroad facilities that link populated areas of the County with important travel destinations. (Goal A6)



13: Implementation and Monitoring

♥ Exhibit List ♥

#### Preface

- 1 Contents
- 2 Land Use
- 3 Rural
- 4 Natural Resource Lands
- 5 Environment
- 6 Shoreline
- 7 Housing
- 8 Transportation
- 9 Utilities
- 10 Capital Facilities
- 11 Economic

  Development
- 12 Climate and Resiliency
- 13 Implementation

Appendices

- Provide a safe travel environment for county residents and visitors in all modes of transportation. (Goal A10)
- Provide a high level of maintenance to the County transportation system. (Goal A11)
- Increase the efficiency of the existing transportation system before major capital expenditures are made. (Goal A12)
- Integrate the Six-Year Transportation Improvement Program (TIP) and the 20-year long range transportation needs assessment with the Capital Facilities Plan consistent with the goals and policies of this Comprehensive Plan. (Goal A16)
  - Evaluation Criteria Evaluate proposed projects according to the Comprehensive Plan goals and policies as well as engineering feasibility, costs and benefits to the public, safety, impacts to the built and natural environment, community support, opportunities for staged implementation, and system benefits and maintainability. (Policy 8A-16.1)
  - Funding Make transportation capital investment decisions in consideration of capacity, safety, economic development, public health and growth management needs. (Policy 8A-16.2)

The County's policy priorities are reflected in the 2016-2036 allocation of administrative, maintenance, and operations programs and capital projects detailed in Exhibit 41. Planned expenditures by category are summarized in Exhibit 41. Administration, maintenance, and operations accounts for over half of the planned expenditures (74%) during the 20-year planning period, followed by bridge projects (13%) and non-motorized projects (1%). The planned expenditures are consistent with the County's transportation priorities and focused on maintaining the existing system.

The County's 2016-2036 capital project list identifies only two capacity projects that are necessary to support new growth. Both projects are along Cook Road and are scheduled to be completed in 2016 and between 2018 and 2020. Based on the analysis of state and local system needs, no other capacity projects are necessary to accommodate future growth during the 20-year planning period.



# Comprehensive Plan 2025-2045

13: Implementation and Monitoring

♥ Exhibit List♥

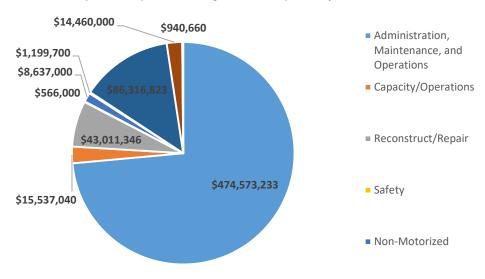
#### Preface

- 1 Contents
- 2 Land Use
- 3 Rural
- 4 Natural Resource Lands
- 5 Environment
- 6 Shoreline
- 7 Housing
- 8 Transportation
- 9 Utilities
- 10 Capital Facilities
- 11 Economic

  Development
- 12 Climate and Resiliency
- 13 Implementation

Appendices

Exhibit 41. 20-year Transportation Programs and Capital Projects



Expenditure Category	Cost	Percentage		
Administration, Maintenance, and Operations	\$474,573,233	74%		
Capital Projects				
Capacity/Operations	\$15,537,040	2%		
Reconstruct/Repair	\$43,011,346	7%		
Safety	\$566,000	0%		
Non-Motorized	\$8,637,000	1%		
Studies	\$1,199,700	0%		
Bridge	\$86,316,823	13%		
Ferry/Dock	\$14,460,000	2%		
Emergent Programs	\$940,660	0%		
Capital Project Subtotal	\$170,668,569	26%		
Total	\$645,241,802			

Source: BERK, 2016; Skagit County, 2016



13: Implementation and Monitoring

♥ Exhibit List ♥

#### Preface

- 1 Contents
- 2 Land Use
- 3 Rural
- 4 Natural Resource Lands
- 5 Environment
- 6 Shoreline
- 7 Housing
- 8 Transportation
- 9 Utilities
- 10 Capital Facilities
- 11 Economic

  Development
- 12 Climate and Resiliency
- 13 Implementation

**Appendices** 

473

## 8.2 Funding and Finance Plan

Cities and counties planning under GMA are required to develop a financing plan to demonstrate the ability to fund their transportation projects. The County must demonstrate an ability to fund projects in support of anticipated future growth as outlined in the Land Use Element. General funding sources for the 20-year long-range projects should also be identified based on GMA and implementing rules; accordingly, broad categories of funds are identified in **Error! Reference source not found.** 20-year revenue projections are identified in the next section along with potential gaps in dedicated capital funds and the potential for additional revenue sources.

### Financial Capacity for Transportation Capital Investments: 2016-2036

To understand Skagit County's ability to meet its future transportation improvement goals, the County has evaluated its future revenues against its existing 20-year transportation programs and project list shown in Exhibit 30.

To understand Skagit County's ability to accomplish its desired capital projects, programmatic expenditures (from administration, maintenance, and operations) are subtracted from total revenues. This is presented in Exhibit 42, below.

Exhibit 42: Skagit County Revenues Available for Capital Projects under Desired Future State Maintenance and Operations, 2016 to 2036 (2015\$)

	2016-2036
Total Revenue	\$494,552,284
Total Programmatic Expenditures	\$474,573,233
Remaining Revenue for Capital Projects (Total Revenue minus Total Programmatic Expenditures)	\$19,979,051

Source: Skagit County, 2015; WSDOT, 2015; BERK Consulting, 2015.

Exhibit 43 shows the limited revenues available for capital projects after programmatic expenditures during the planning period. Skagit County's current capital project list over the next 21 years, 2016 to 2036, is over \$170 million. However, as Exhibit 43 shows, the County is currently projecting only about \$20 million in available revenues for capital projects, leaving a gap of about \$150 million dollars in unfunded capital projects between 2016 and 2036.

Exhibit 43: Skagit County Capital Project Summary, 2016 to 2036 (2015\$)



13: Implementation and Monitoring

♥ Exhibit List ♥

#### Preface

- 1 Contents
- 2 Land Use
- 3 Rural
- 4 Natural Resource Lands
- 5 Environment
- 6 Shoreline
- 7 Housing
- 8 Transportation
- 9 Utilities
- 10 Capital Facilities
- 11 Economic

  Development
- 12 Climate and Resiliency
- 13 Implementation

**Appendices** 

474

Remaining Revenue for Capital Projects	\$19,979,051			
Capital Projects	\$170,668,569			
Revenue Deficit (Total Remaining Revenue minus Capital Projects)	\$(150,689,518)			

Source: Skagit County, 2015; WSDOT, 2015; BERK Consulting, 2015.

Because the two projects necessary to meet concurrency can be supported by these revenues, the County can fully consider additional prioritization or new revenues to help it accomplish its capital project goals. This is described below.

### **Prioritization and Funding Options**

Under current policies, the County might only be able to fund a little over one-tenth of its desired transportation capital improvement projects for the 2016-2036 period. The County could address this shortfall in several ways:

- **1. Prioritizing Capital Projects.** The County can prioritize its capital projects, such that projects are funded on an as-funds-are-available basis. This would result in a delay in implementation of some projects, especially lower priority improvements.
- **2. Generating Additional Revenue.** The County could increase funding for capital transportation projects through several policy changes that would generate additional transportation revenues. These include partnering with other agencies or additional grants.
- **3. Restructuring the Ferry System.** The County may consider restructuring the ferry system as an enterprise such that the ferry would no longer be subsidized by the County's overall transportation program.

Each option to address potential 2022-2036 shortfalls is further described below.

### **Prioritizing Capital Projects**

It is likely that there are low and medium priority projects in the 20-year project list that the County could choose to remove from the project list. Removing the costs of the low to medium priority projects would reduce the estimated funding shortfall. The projects are, however, still included in the Transportation Plan to illustrate the County's desired transportation system.

Additionally, some of the capital improvements may only become necessary when and if development occurs. These projects are somewhat unique in that the cause and effect of capital projects is directly linked to the individual development projects themselves, as compared to capital projects that become necessary due to aggregate growth within the County as a whole.



13: Implementation and Monitoring

♥ Exhibit List ♥

#### Preface

- 1 Contents
- 2 Land Use
- 3 Rural
- 4 Natural Resource Lands
- 5 Environment
- 6 Shoreline
- 7 Housing
- 8 Transportation
- 9 Utilities
- 10 Capital Facilities
- 11 Economic

  Development
- 12 Climate and Resiliency
- 13 Implementation

Appendices

Funding for these projects could be tied to developer mitigations or other County revenues generated through increased sales taxes.

The County may choose to prioritize its project list, and fund and pursue additional revenues only for the highest priority project.

#### **Generating Additional Revenues**

There are several new policies that Skagit County could consider to generate additional revenues for transportation:

- Property Tax Levy Lid Lifts
- Transportation Benefit Districts
- Voter Approved Bond/Tax Package
- Other Developer Mitigation and Requirements
- Local Improvement Districts

Each of these policies is discussed below. It is possible that some of these policies may be less feasible than others based on Skagit County's limited growth expectation. That should be considered when considering any of these new policies.

### Property Tax Levy Lid Lifts

The Road Levy is a property tax collected by the County specifically for transportation funding and accounts for a large portion of the County's transportation funds. Since the passage of I-747, the revenues from this levy have been declining because the 1.0 percent allowed increase does not keep pace with inflation (which hovers around 3.0 percent), or population growth.

One tool that counties can, and increasingly are, using to combat this is a levy lid lift. To do this, a county asks its voters to "lift" the 1 percent levy limit on annual levy increases so the district can collect a higher levy amount, up to the maximum rate limit amount for that jurisdiction. Many of these districts have seen their levy rate reduced year after year to avoid levying more than 1 percent additional revenue as property valuations increase. A levy lid lift lets them increase rates up to the statutory maximum rate. This is a powerful funding tool, but does pose the challenge of requiring voter authorization. There is prevailing sentiment, though, that barring the legislature redesigning the current levy caps, jurisdictions will be forced to employ levy lid lifts to collect revenues lost from the 1 percent levy cap.



13: Implementation and Monitoring

♥ Exhibit List ♥

#### Preface

- 1 Contents
- 2 Land Use
- 3 Rural
- 4 Natural Resource Lands
- 5 Environment
- 6 Shoreline
- 7 Housing
- 8 Transportation
- 9 Utilities
- 10 Capital Facilities
- 11 Economic

  Development
- 12 Climate and Resiliency
- 13 Implementation

Appendices

476

#### Transportation Benefit Districts

Transportation Benefit Districts (TBDs) (Chapter 36.73 RCW) are independent taxing districts that can impose fees and/or taxes to fund transportation improvements. TBDs can be established via ordinance in jurisdictions ranging from a city to multi-county area. TBDs are intended to finance construction and improvements to roadways, high capacity transportation systems, public transit systems, and other transportation management programs.

- Sales and Use Tax (RCW 82.14.0455). Counties can authorize local TBDs that provide up to a 0.2% local sales and use tax with voter approval. This tax must be authorized by voters, and may not be in effect longer than 10 years unless reauthorized by voters.
- Motor Vehicle Excise Tax (MVET) (RCWs 81.100 and 81.104). TBDs can levy up to a \$100 fee for each new vehicle weighing less than 6,000 pounds registered in its jurisdiction. \$20 of this fee can be leveraged without a public vote.

At this time, Skagit County has not established a TBD, and, therefore, does not collect any revenue via this mechanism. To generate transportation revenues via a TBD, Skagit County would first need to pass a County ordinance establishing the TBD, and then impose a fee or tax (from the options above) on that TBD. Depending on the fee or tax levied in the TBD, Skagit County might have to hold a public election to levy the tax. Two cities within the County, Anacortes and Sedro-Woolley, have already enacted TBDs.

### Voter Approved Bond/Tax Package

Bonds do not result in additional revenue unless coupled with a revenue generating mechanism, such as a voter approved tax. The debt service on the bonds results in increased costs which can be paid with the additional tax revenues. Although the County does not anticipate issuing bonds in the near future, it remains an option for generating additional transportation revenues to fund some of the higher cost improvement projects.

### Other Developer Mitigation and Requirements

The County could adopt specific development related requirements which would help fund the identified improvements. These include frontage improvements and mitigation under the State Environmental Policy Act (SEPA) and concurrency requirements. The County requires developments to fund and construct certain roadway improvements as part of their projects. These typically include reconstructing abutting streets to meet the County's current design standards. These improvements can include widening of pavement, drainage improvements, and construction of curb, gutter, and sidewalks.



13: Implementation and Monitoring

♥ Exhibit List ♥

#### Preface

- 1 Contents
- 2 Land Use
- 3 Rural
- 4 Natural Resource Lands
- 5 Environment
- 6 Shoreline
- 7 Housing
- 8 Transportation
- 9 Utilities
- 10 Capital Facilities
- 11 Economic

  Development
- 12 Climate and Resiliency
- 13 Implementation

Appendices

477

The County has the authority to evaluate impacts of development projects under SEPA. The SEPA review may identify adverse transportation impacts. These could include impacts related to safety, traffic operations, non-motorized travel, or other transportation issues. The needed improvements may or may not be identified as specific projects in the Plan.

The County requires an evaluation of transportation concurrency for development projects (SCC 14.28). The concurrency evaluation may identify impacts to facilities that operate below the County's level of service standard. To resolve that deficiency, the applicant can propose to fund and/or construct improvements to provide an adequate level of service. Alternatively, the applicant can wait for the County, or another agency or developer to fund improvements to resolve the deficiency. However, growth projections do not appear to require capacity increases in the county road system in the 2022-2036 period.

#### **Local Improvement Districts**

A local improvement district (LID) (*RCW 35.43 to 35.56*) is a special assessment area established by a jurisdiction to fund specific public improvements, including transportation improvements, through mechanisms that assess those costs to benefitted property owners. LIDs could be formed to construct sidewalks, upgrade streets, improve drainage, or other similar types of projects. A LID may be in residential, commercial, or industrial areas or combinations depending on the needs and benefits. LIDs can be proposed either by the County or by residents or business/property owners. LIDs must be formed by a specific process which establishes the improvements, their costs, and assessments. The assessments are added to the property tax which helps to spread the costs over time. The amount of money generated through an LID has to be equal to or less than the special benefit generated by the project for the properties being assessed. Due to that funding limiter, this tool works only in certain situations and for certain projects, but if the right opportunity presents itself it could be a useful tool. Many of these situations hinge on development, so it is unlikely that it will be a large funding source for Skagit County moving forward.

### **Restructure Ferry System**

Currently the County Board of Commissioners is considering several strategies for more closely managing the relationship between ferry revenues and expenditures. These ideas, documented in the Draft 2015 Fare Revenue Target Report, include:

• Establishment of an Enterprise Fund for the Ferry starting on January 1, 2016. The Enterprise Fund would account for all activities of the ferry, including revenues, operational and capital expenditures; or



13: Implementation and Monitoring

♦ Exhibit List ♦

#### Preface

- 1 Contents
- 2 Land Use
- 3 Rural
- 4 Natural Resource Lands
- 5 Environment
- 6 Shoreline
- 7 Housing
- 8 Transportation
- 9 Utilities
- 10 Capital Facilities
- 11 Economic

  Development
- 12 Climate and Resiliency
- 13 Implementation

Appendices

478

- Implementation of a rate setting policy for the purposes of determining the appropriate fare structure based on a current methodology in place; or
- The creation of a Ferry District per RCW 36.54.110 for Guemes Island and assessing 75 cents per \$1,000 in valuation. The proceeds of the assessment would be retained in the Ferry Enterprise fund for capital purposes including the eventual replacement of the current ferry. Estimated revenue from a Guemes Island Ferry District is just over \$200,000 per year.



13: Implementation and Monitoring

♥ Exhibit List ♥

#### Preface

- 1 Contents
- 2 Land Use
- 3 Rural
- 4 Natural Resource Lands
- 5 Environment
- 6 Shoreline
- 7 Housing
- 8 Transportation
- 9 Utilities
- 10 Capital Facilities
- 11 Economic

  Development
- 12 Climate and Resiliency
- 13 Implementation

**Appendices** 

479

## 9.0 Intergovernmental Coordination

Intergovernmental coordination was formalized in 1967 through establishment of the Skagit Regional Planning Council (SRPC), the precursor to the Skagit Council of Governments (SCOG). SRPC was formed through an agreement between Anacortes and Skagit County with the founding agreement noting the need for regional communication, cooperation and coordination. Later in the 1960s and 1970s, all the other cities and towns of Skagit County joined the organization. Special purpose districts and the Swinomish Indian Tribal Community also joined SRPC and participated in regional planning.

In 1978, SRPC developed the first regional transportation plan for Skagit County. Many other plans and studies were developed by SRPC throughout the 1970s and 1980s for subjects ranging from economic development, housing, solid waste, transit and social services.

In 1980, SRPC's name was changed to the Skagit Council of Governments, the organizational name that continues to this day. The current focus of SCOG has narrowed from its broader roots, to transportation and economic development.

## 9.1 Legislation

Regional transportation planning was significantly impacted by the adoption of GMA in 1990. One of GMA's many requirements was the establishment of Regional Transportation Planning Organizations (RTPOs). In 1991, Skagit County jurisdictions joined with Island County jurisdictions to form the Skagit-Island Regional Transportation Planning Organization (SIRTPO). The SIRTPO existed from 1991 – 2015, until it was dissolved because it no longer met the member requirements for an RTPO. Upon its dissolution, SCOG became the RTPO for Skagit County and Island County is not currently part of an RTPO.

Another force impacting regional transportation planning in Skagit County was the designation of an Urbanized Area for areas surrounding Mount Vernon, Burlington and Sedro-Woolley following the 2000 decennial Census. This designation was the first time an area in Skagit County surpassed the 50,000 population necessary to qualify as an Urbanized Area and led to the creation of a Metropolitan Planning Organization (MPO) in Skagit County. The original boundaries for the MPO closely followed the city limits and urban growth areas for Mount Vernon, Burlington, and Sedro-Woolley. These boundaries were expanded in 2013 to encompass all of Skagit County to provide greater consistency in transportation planning and decision-making structures.



13: Implementation and Monitoring

♥ Exhibit List ♥

#### Preface

- 1 Contents
- 2 Land Use
- 3 Rural
- 4 Natural Resource Lands
- 5 Environment
- 6 Shoreline
- 7 Housing
- 8 Transportation
- 9 Utilities
- 10 Capital Facilities
- 11 Economic

  Development
- 12 Climate and Resiliency
- 13 Implementation

**Appendices** 

480

## 9.2 RTPO Structure and Process

The structure of the RTPO is integrated with the structure of the MPO, under SCOG as the umbrella organization. These structures were simplified in 2014 and 2015 to ensure the dual organizations function consistently, without overlapping decision-making authority.

SCOG has two governing bodies: the Transportation Policy Board (TPB) and the Board of Directors (BOD). The TPB guides the transportation function of SCOG, including all RTPO and MPO functions. The BOD directs many of the administrative functions of SCOG and economic development activities.

The TPB is advised by a Technical Advisory Committee (TAC) that is made of staffs of member jurisdictions, primarily public works and planning staffs. The TAC is an advisory committee to the TPB and does not have decision-making authority at SCOG. The TAC utilizes a subcommittee for bicycle-pedestrian issues called the Active Community Taskforce (ACT). Both the TAC and ACT are assisted by SCOG staff in their regular activities.

There are three distinct transportation-related activities of SCOG. These are regional transportation planning, regional transportation project selection processes and the regional transportation improvement program. These three activities are described in the following three sections.

## 9.3 Regional Transportation Planning

SCOG maintains two regional transportation plans: the regional transportation plan (RTP); and the coordinated public transit-human services transportation plan (HSTP). Both of these plans address a mixture of state and federal transportation planning requirements.

The 2011 RTP established the strategic framework for meeting the present and future transportation needs in Skagit and Island counties. The MRTP is usually updated every five years, but may be updated more often if necessary. The last update to the MRTP was in 2011 and the next update is anticipated in 2016. The 2016 MRTP update will be reduced in scope to Skagit County only, reflecting the boundaries of the MPO and the new boundaries of the RTPO established in 2015. As part of the 2016 MTRP update the SCOG updated the regional travel demand model that also be used by the County for the 2016 Comprehensive Plan update.

The 2014 HSTP was developed to address the transportation challenges experienced by special needs populations: the elderly, persons with disabilities and low-income persons. The HSTP is



13: Implementation and Monitoring

♥ Exhibit List ♥

#### Preface

- 1 Contents
- 2 Land Use
- 3 Rural
- 4 Natural Resource Lands
- 5 Environment
- 6 Shoreline
- 7 Housing
- 8 Transportation
- 9 Utilities
- 10 Capital Facilities
- 11 Economic

  Development
- 12 Climate and Resiliency
- 13 Implementation

**Appendices** 

481

usually updated every four years, but may be updated more often if necessary. The last update to the HSTP was in 2014 and the next update is anticipated in 2018.

Skagit County worked collaboratively with the SCOG, WSDOT, and local jurisdictions, and other agencies in the development of the 2016 Transportation Element for the Comprehensive Plan Update.

### **Transportation Element Consistency Review Process**

RCW 47.80.023 requires all transportation elements of local comprehensive plans to undergo a consistency review to ensure that they conform to the requirements of the GMA. The GMA states that this process is to be developed and administered by Regional Transportation Planning Organizations (RTPOs). SCOG serves as the Skagit Regional Transportation Planning Organization (SRTPO) and is charged with performing the consistency review.

The WAC's procedural criteria for adopting comprehensive plans (Chapter 365-195 WAC) reiterates sections of the RCWs and recommends further steps to meet the requirements.

The GMA requires SCOG to review the transportation elements in local comprehensive plans for conformity with the GMA.

### Other City/County/WSDOT Coordination

The allocation of land use within Skagit County and local cities is based on Countywide Planning Policies, which provides consistency and coordination for land use assumptions and travel demands for neighboring jurisdictions. Based on Skagit County coordination with SCOG and local cities, most of the planned growth is expected within existing urban areas and therefore trips originating in rural Skagit County areas would have minimal impacts on neighboring cities and jurisdictions.

There are a variety of other transportation coordination activities that have taken place in Skagit County over the past several years. These relate primarily to WSDOT and Federal Highway Administration projects and programs, and in most cases, the County has taken a lead role in this coordination.

### Coordination of Level of Service (LOS) Standards

An important issue to all jurisdictions doing GMA planning is the coordination of LOS standards with other jurisdictions in the area. The specific requirement from the GMA is that level of service standards for transportation facilities "should be regionally coordinated". One of the purposes for



13: Implementation and Monitoring

♦ Exhibit List ♦

#### Preface

- 1 Contents
- 2 Land Use
- 3 Rural
- 4 Natural Resource Lands
- 5 Environment
- 6 Shoreline
- 7 Housing
- 8 Transportation
- 9 Utilities
- 10 Capital Facilities
- 11 Economic

  Development
- 12 Climate and Resiliency
- 13 Implementation

Appendices

this coordination is to help ensure that the region maintains an interconnected transportation system which does not have severe changes in quality of facility at jurisdictional lines. Another is to help ensure that each jurisdiction is doing its appropriate share in the maintenance and improvement of the overall system. In Skagit County, like in most other counties, the issue is most important in the Urban Growth Areas.

The individual road LOS standard used for concurrency, LOS C based on the HCM, is similar to the standards used by the State and cities in the Skagit County. For instance, the LOS standard for rural state highways is HCM LOS C, exactly the same as the County's. For specific intersection projects, the County uses standard HCM LOS methodology and standard warrants analysis as do the cities and the State. All the cities use HCM methodology, but with differing standards. In general, there is consistency between the County's individual road LOS standard and the LOS standards of the other local agencies. Also, the County uses the same construction standards as other agencies in the area for major reconstruction projects.



## Comprehensive Plan

2025-2045

13: Implementation and Monitoring

♥ Exhibit List ♥

#### Preface

- 1 Contents
- 2 Land Use
- 3 Rural
- 4 Natural Resource Lands
- 5 Environment
- 6 Shoreline
- 7 Housing
- 8 Transportation
- 9 Utilities
- 10 Capital Facilities
- 11 Economic

  Development
- 12 Climate and Resiliency
- 13 Implementation

**Appendices** 

## 483

## 10.0 Referenced Plans

- 1. Skagit 2040 (SCOG Regional Transportation Plan)
- 2. WSDOT Freight Mobility Plan
- 3. WSDOT Rail Plan
- 4. Skagit County Comprehensive Parks and Recreation Plan
- 5. 2014 Guemes Island Ferry 14-year Capital Plan
- 6. 2013 or 2014 Guemes Island Operations Plan
- 7. 2013 Concurrency Report
- 8. 2016-2021 6-year TIP
- 9. 2014 County Road Inventory
- 10. 2014 Private Road Inventory
- 11. WSDOT Long-range Ferry Plan
- 12. WSDOT Long-Range Statewide Transportation Plan
- 13. WSDOT Bicycle Transportation and Pedestrian Walkways Plan
- 14. WSDOT Statewide Public Transportation Plan (under development)
- 15. Island & Skagit Counties Coordinated Public Transit Human Services Transportation Plan Update
- 16. Skagit Transit Development Plan 2014-2019
- 17. WSDOT Ferries Division Final Long Range Plan 2009



# Comprehensive Plan 2025-2045

13: Implementation and Monitoring

♥ Fyhihit List♥

#### Preface

- 1 Contents
- 2 Land Use
- 3 Rural
- 4 Natural Resource Lands
- 5 Environment
- 6 Shoreline
- 7 Housing
- 8 Transportation
- 9 Utilities
- 10 Capital Facilities
- 11 Economic

  Development
- 12 Climate and Resiliency
- 13 Implementation

Appendices

484

## **11.0** Maps

- 1. Existing Transportation Network (east and west)
- 2. FGTS Network (sheets 1-3)
- 3. Existing Bicycle Network
- 4. Existing Walking Trail Network