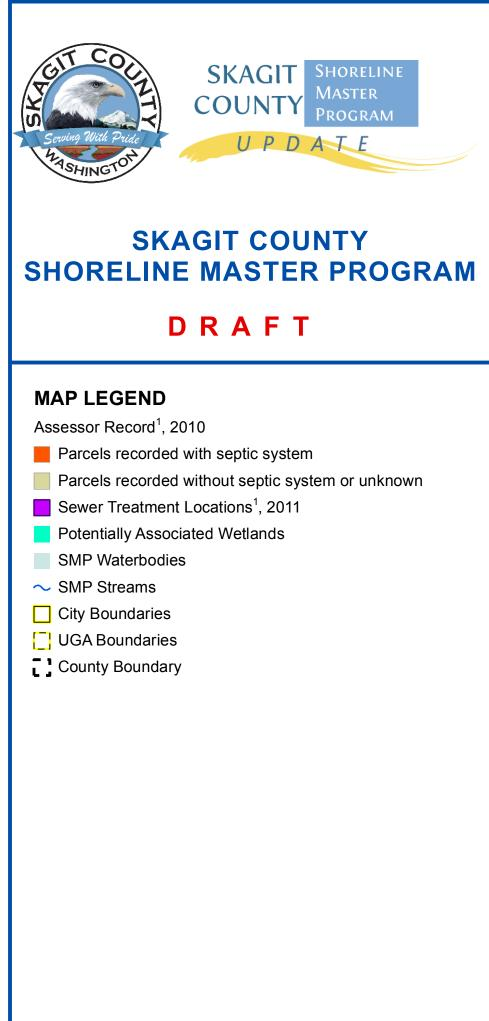
FIGURE 8c.

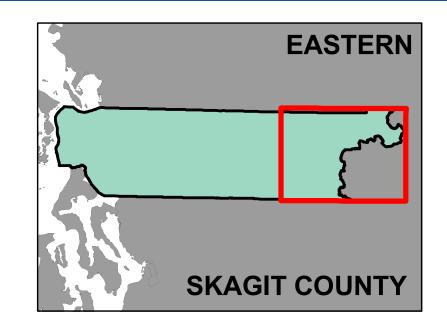


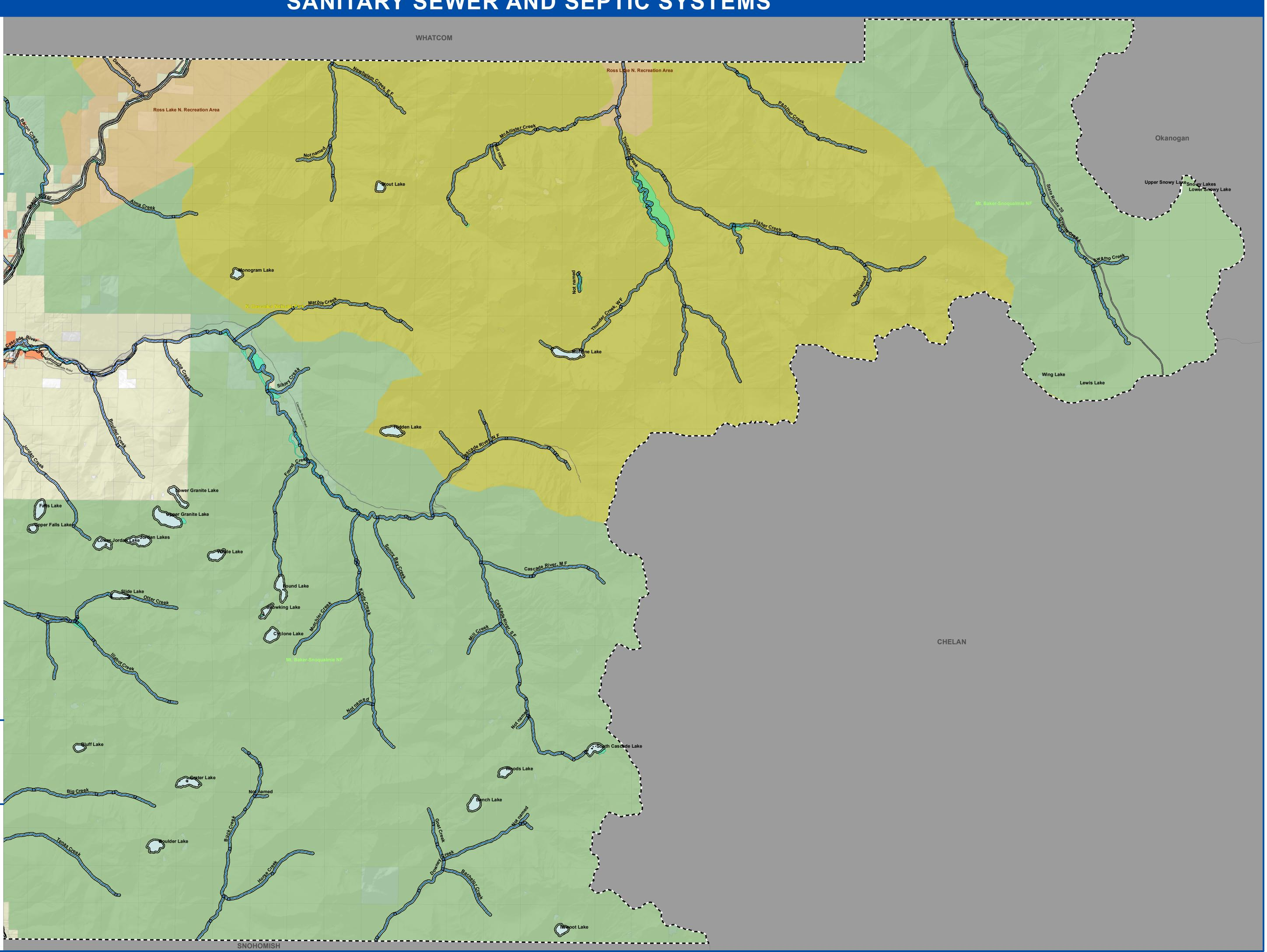


Date: 3/21/2011 File Name: Fig08_sewer_septic.mxd Data source: ¹ Skagit County



All features depicted on this map are approximate. They have not been formally delineated or surveyed and are intended for planning purposes only. Additional site-specific evaluation may be needed to confirm/ verify information shown on this map.





SANITARY SEWER AND SEPTIC SYSTEMS