# FIGURE 13c.




### SKAGIT COUNTY SHORELINE MASTER PROGRAM

### DRAFT

#### MAP LEGEND

- Group A Well System<sup>1</sup>, 2009
- Group A Wellhead Protection Area<sup>1</sup>, 2009
- Potential Sea Water Intrusion Area<sup>1</sup>, 2009
- ✓ Guemes Island Sole Source Acquifer<sup>2</sup>, 2008
- $\sim$  Closed Stream<sup>3</sup>
- ∼ Low Flow Stream<sup>3</sup>
- 1/2 Mile Low Flow Stream Buffer<sup>1</sup>
- Shoreline Jurisdiction
- $\sim$  SMP Streams
- SMP Waterbodies
- Potentially Associated Wetlands
- City Boundaries
- 📋 UGA Boundaries
- County Boundary



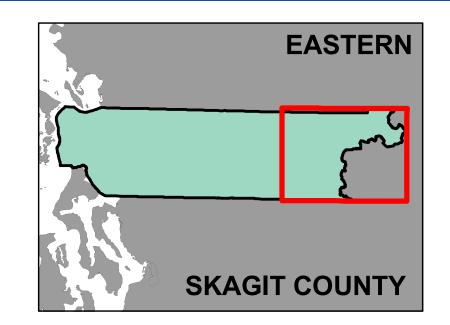
Date: 3/21/2011 File Name: Fig13\_aquifers.mxd

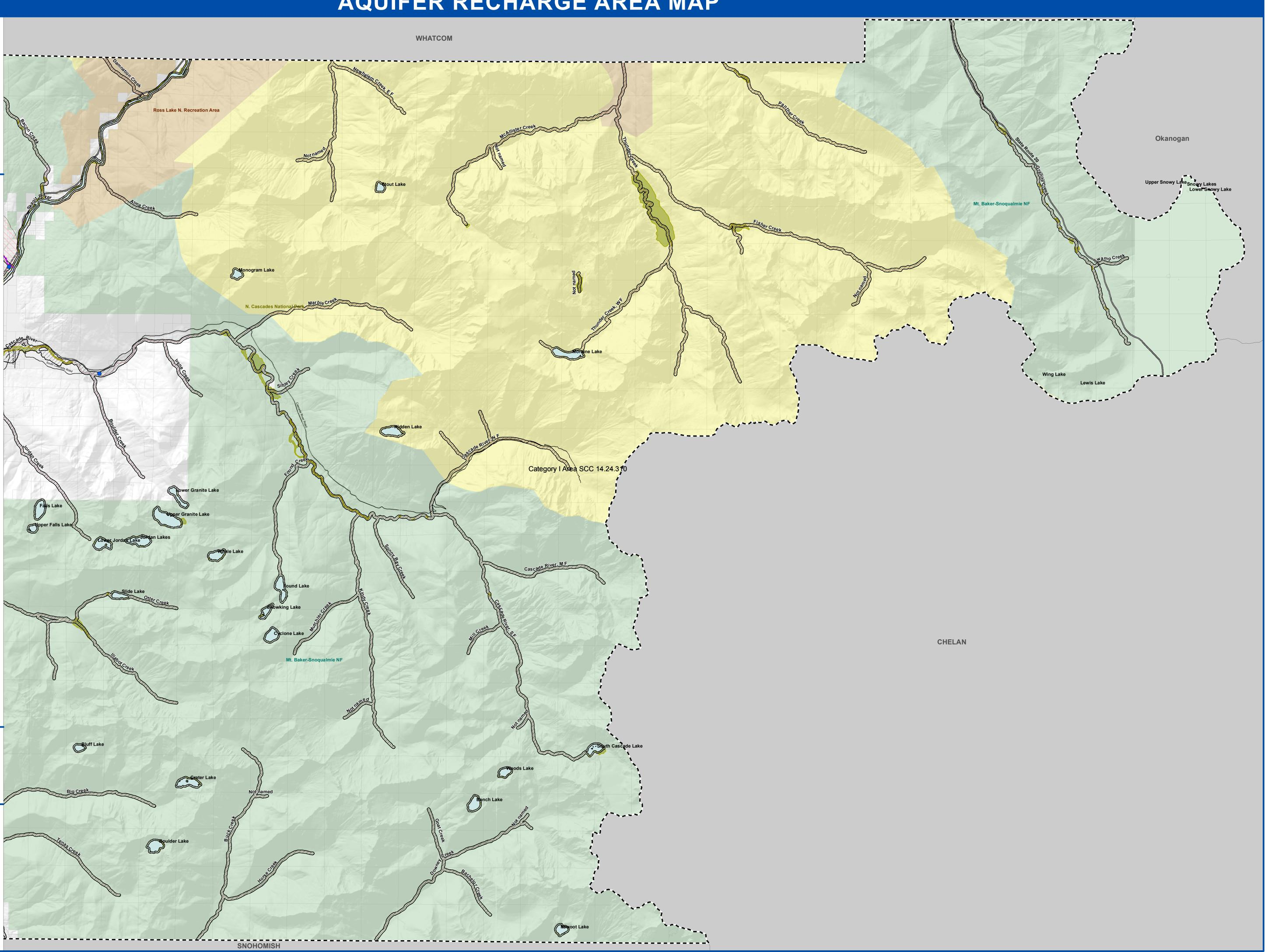
Data source:

<sup>1</sup>Skagit County, Cateogry 1 Areas SCC 14.24.310 <sup>2</sup>Washington Department of Health, originated by Washington Department of Ecology <sup>3</sup>Skagit County, originated by Washington Department of Ecology



All features depicted on this map are approximate. They have not been formally delineated or surveyed and are intended for planning purposes only. Additional site-specific evaluation may be needed to confirm/ verify information shown on this map.





## AQUIFER RECHARGE AREA MAP